

### TRANSPORTATION COMMISSION REGULAR MEETING AGENDA

Thursday, November 18th, 2021 at 7:00 pm

#### Mission: Advise Council on transportation policies, facilities, and services

#### PUBLIC ADVISORY: THIS MEETING WILL BE CONDUCTED EXCLUSIVELY THROUGH ZOOM VIDEOCONFERENCE AND TELECONFERENCE.

Pursuant to Government Code Section 54953(e) and the state declared emergency, this meeting of the City Council will be conducted exclusively through teleconference and Zoom videoconference. The COVID-19 state of emergency continues to directly impact the ability of the members to meet safely in person and presents imminent risks to the health of attendees. Therefore, no physical meeting location will be available.

To access the meeting remotely from a PC, Mac, iPad, iPhone, or Android device, please use this URL to join: <u>https://us02web.zoom.us/j/85993857750</u>

#### Webinar ID: 859 9385 7750

If you do not wish for your name to appear on the screen, then use the drop-down menu and click on "rename" to rename yourself to be anonymous. To request to speak, use the "raise hand" icon by rolling over the bottom of the screen.

To join by phone: Dial **1-669-900-9128** and enter Meeting ID: **886 9559 3497**. If you wish to comment during the public comment portion of the agenda, Press \*9 and wait to be recognized by the Chair. Note: Your phone number will appear on the videoconference screen.

#### A. PRELIMINARY BUSINESS

- 1. Call to Order
- 2. Roll Call
- 3. Public Comment on items not on the Agenda
- 4. Approval of Draft Action Minutes of October 21st, 2021\*
- 5. Approval and Order of Agenda
- 6. Update on Administration/Staff
- 7. Announcements

#### **B. DISCUSSION/ACTION ITEMS**

- \* Written material included in packet
- \*\* Written material to be delivered at meeting
- \*\*\* Written material previously mailed

The public may speak at the beginning of any item.

#### 1. Southside Complete Streets Project\*

Update on public engagement and request for comments regarding process improvements and design alternatives Eric Anderson, Senior Planner Transportation Commission Agenda Thursday, November 18<sup>th</sup>, 2021

### 2. GoBerkeley SmartSpace Parking Pilot Draft Proposals\* Presentation and request for Commission input

Gordon B. Hansen, Senior Planner

### 3. BerkDOT

Update on survey results Farid Javandel, Deputy Director of Transportation

### 4. Vision 2050 Infrastructure Bond\*

Presentation Farid Javandel, Deputy Director of Transportation

### C. INFORMATION ITEMS AND SUBCOMMITTEE REPORTS

Information items can be moved to Discussion or Action by majority vote of the TC.

- 1. Subcommittee Reports and Assignments: Verbal Reports from Subcommittees
- 2. Council Summary Actions 2021\*\*
- 3. Link to Council and Agenda Committee Agendas and Minutes: <u>https://www.cityofberkeley.info/citycouncil/</u>
- 4. Transportation Commission Mission Statement\*
- 5. Transportation Commission Work Plan: <u>http://bit.ly/BerkTCWorkPlan</u>
- 6. Transportation Commission Subcommittees and Liaisons\*

#### D. COMMUNICATIONS

- 1. Charles Siegel "Divert Through Traffic on Telegraph to Haste" \*
- 2. Walk Bike Berkeley and Bike East Bay Letter re: Southside Complete Streets\*
- 3. Sam Kaplan-Pettus Southside Complete Streets (public comment) \*

### E. FUTURE AGENDA ITEMS

#### F. ADJOURNMENT 10:00 p.m.

Agenda Posted: November 15th, 2021

A complete agenda packet is available for public review at the Main Branch Library and at the Transportation Division front desk.

### ADA Disclaimer

To request a disability-related accommodation(s) to participate in the meeting, including auxiliary aids or services, please contact the Disability Services specialist at 981-6418 (V) or 981-6347 (TDD) at least three business days before the meeting date. Transportation Commission Agenda Thursday, November 18<sup>th</sup>, 2021

#### SB 343 Disclaimer

Any writings or documents provided to a majority of the commission regarding any item on this agenda will be made available for public inspection at the Public Works Transportation Division offices located at 1947 Center Street, 4<sup>th</sup> Floor.

#### **Communications Disclaimer**

Communications to Berkeley boards, commissions or committees are public record and will become part of the City's electronic records, which are accessible through the City's website. **Please note: e-mail addresses, names, addresses, and other contact information are not required, but if included in any communication to a City board, commission or committee, will become part of the public record.** If you do not want your e-mail address or any other contact information to be made public, you may deliver communications via U.S. Postal Service or in person to the secretary of the relevant board, commission or committee. If you do not want your contact information included in the public record, please do not include that information in your communication. Please contact the secretary to the relevant board, commission or committee for further information.

Commission Secretary: Farid Javandel, Transportation Division Manager 1947 Center St., 4th Floor, Berkeley, CA, 94704 Telephone (510) 981-7061 / Fax: (510) 981-7060 / TDD: (510) 981-6903 Email: <u>Fjavandel@cityofberkeley.info</u>



### TRANSPORTATION COMMISSION REGULAR MEETING

### MINUTES

Thursday, October 21st, 2021 at 7:00 pm

#### A. PRELIMINARY BUSINESS

#### 1. Call to Order

Meeting called to order by Chair Ghosh at 7:00pm

#### 2. Roll Call

Commissioners Present:	Anthony Bruzzone, Barnali Ghosh, Kate Gosselin, Beverly Greene, Adrian Leung, Karen Parolek, Kim Walton, Sofia Zander		
Commissioners Absent: Staff Present:	None Farid Javandel, Beth A. Thomas, Ryan P. Murray, Eric Anderson, Alisha Gard		

- 3. Public Comment on items not on the Agenda: 1 speaker
- 4. Approval of Draft Action Minutes of September 16th, 2021

Action: It was Moved/Seconded (Ghosh/Bruzzone) to approve the minutes as written.

Ayes: Bruzzone, Ghosh, Gosselin, Greene, Leung, Parolek, Walton, Zander Noes: None Abstain: None Absent: None **All Ayes – Motion carried 8-0-0-0** 

#### Approval and Order of Agenda Action: It was Moved/Seconded (Ghosh/Bruzzone) to approve the order of the Agenda. Motion carried 8-0-0-0

- 6. Update on Administration/Staff
- 7. Announcements

#### **B. DISCUSSION/ACTION ITEMS**

1. Southside Complete Streets Project Conceptual Design Alternatives Eric Anderson, Transportation Division Senior Planner, provided a presentation to the Commissioners. Toole Design Group consultants Cindy Zerger, Ryan Parks, and Craig Schoenberg assisted with the presentation. No action.

#### 2. Bicycle Plan Update

Ryan P. Murray, Associate Planner, provided a presentation. No action.

Transportation Commission Agenda Thursday, October 21<sup>st</sup>, 2021

#### 3. BerkDOT

Farid Javandel, Deputy Director of Transportation, gave an update on the current legislative engagement process aimed at facilitating change at a state level. No action.

#### C. INFORMATION ITEMS AND SUBCOMMITTEE REPORTS

- 1. Subcommittee Reports and Assignments: Verbal Reports from Subcommittees
- 2. Council Summary Actions 2021
- 3. Link to Council and Agenda Committee Agendas and Minutes: https://www.cityofberkeley.info/citycouncil/
- 4. Transportation Commission Mission Statement
- 5. Transportation Commission Work Plan: http://bit.ly/BerkTCWorkPlan
- 6. Transportation Commission Subcommittees and Liaisons

#### D. COMMUNICATIONS

#### E. FUTURE AGENDA ITEMS

Southside Complete Streets goBerkeley SmartSpace Parking Pilot BerkDOT Vision 2050 Infrastructure Bond

#### F. ADJOURNMENT


Action: It was Moved/Seconded (Parolek/Bruzzone) to adjourn the meeting at 9:35pm.

Ayes: Bruzzone, Ghosh, Gosselin, Greene, Leung, Parolek, Walton, Zander Noes: None Abstain: None Absent: Walton (as of 9:00pm)

### Motion carried 7-0-0-1

Public Present:14 Speakers: 6

> Commission Secretary: Farid Javandel, Transportation Division Manager 1947 Center St., 4th Floor, Berkeley, CA, 94704 Telephone (510) 981-7061 / Fax: (510) 981-7060 / TDD: (510) 981-6903 Email: <u>Fjavandel@cityofberkeley.info</u>



## Berkeley Southside Complete Streets Project

Transportation Commission November 18, 2021

### **Meeting Agenda**

- Public Stakeholder Engagement Status Update
- Transportation Commission Final Comments on Design Alternatives

## **Project Overview**

## Project Location

BANCROFT WY

FULTON

S

Berkeley Project area

**B-1** 


**Bancroft Way** From Piedmont Avenue to MONT

From Bancroft Way to Dwight Way

**Dana Street** From Bancroft Way to Dwight Way

**Telegraph Avenue** From Bancroft Street to Dwight Way

> 0 N




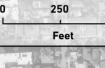
R

Milvia Street **Fulton Street** 



A





4







G

RAPHAV







BOWDITCH

ST



HASTE ST

**Berkeley Southside Complete Streets** 

DANA ST

CHANNING WY

ELLSWORTH !

ST

BLAKE ST

11/19/2021

CENTER ST

ALLSTON WY

KITTREDGE ST

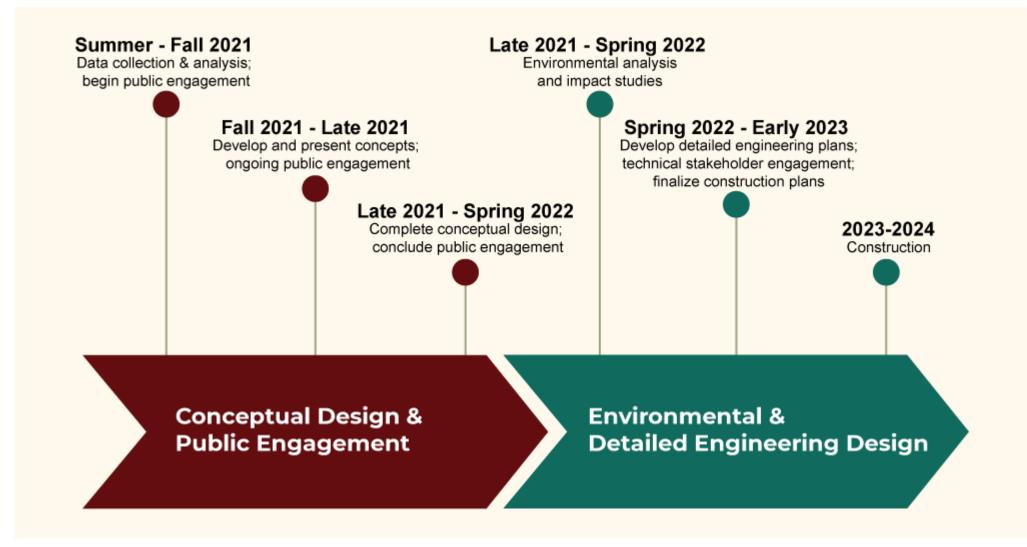
DURANT AV

SHATTUCK AV

MILVIA ST

### **Project Goals**

- **Safety** for all persons walking, riding bicycles, riding transit, or driving, consistent with the City of Berkeley Vision Zero traffic safety policy
- **Transit** reliability and travel times consistent with the City of Berkeley General Plan Transportation Element Policy T-4 "Transit-First"
- Economic and cultural vitality of Berkeley's Southside neighborhood consistent with the Economic Development goals of the City of Berkeley Southside Plan



### **Public Engagement Plan**



### **Public Engagement Milestones**



# BERKELEY SOUTHSIDE Complete Streets

Better streets for walking, biking, riding the bus, and supporting local businesses.

## **Online Public Meeting**

### **Publicity Efforts**

To promote general project awareness, encourage attendance at the Online Open House, and promote the online survey, the project team used the following methods:

- 500 Flyers and 1000 postcards dropped/posted at local businesses and residences throughout project area
- 20 sidewalk decals installed on project streets
- Social media campaign
- City press release
- AC Transit, UC Berkeley staff and students, TBID, East Bay Transit Riders' Union, and others who helped get the word out







#### Attend the online open house: eventbrite.com/e/berkeley-sou...

Survey: survey.alchemer.com/s3/6575124/Ber...

Attend online open house on Nov. 10

Give input on how we can change four streets on the south side of campus to incorporate the needs of bicyclists, pedestrians, bus ride

No matter how you travel, everyone should be safe on

Learn about and give your input on how to make four

cityofberkeley.info/City\_Manager/P...

BERKELEY SOUTHSIDE COMPLETE STREETS

Complete survey by Nov. 28

Southside Streets safer for all.

City of Berkeley @CityofBerkeley

Berkelev's roads.

### Berkeley Southside Complete Streets

### **Online Public Meeting**

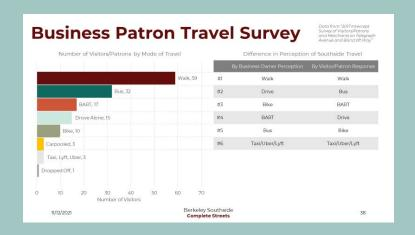
- Held November 10, 2021 from
   6pm-8pm via Zoom
- Attendance:
  - 103 RSVPs via Eventbrite
  - 97 total attendees (including 17 City and Consultant staff)

- Location
- Goals
- Timeline
- Bancroft Way
- Telegraph Avenue
- Fulton Street
- Dana Street
- Discussion and feedback for design options

### **Existing Conditions Data (sample slides)**









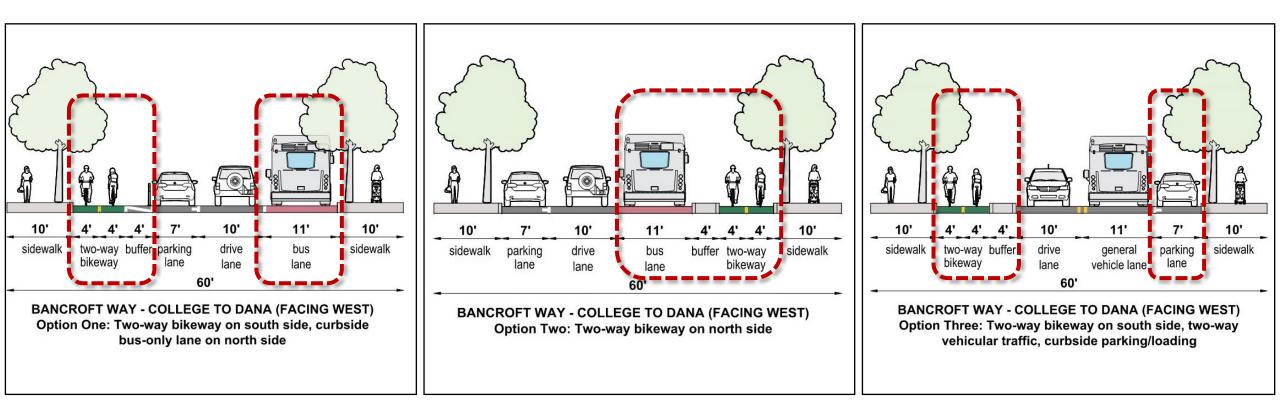





11/19/2021

Berkeley Southside Complete Streets

### Online Open House Example Poll Bancroft Way Options



### **Online Open House: Small Group Activity**



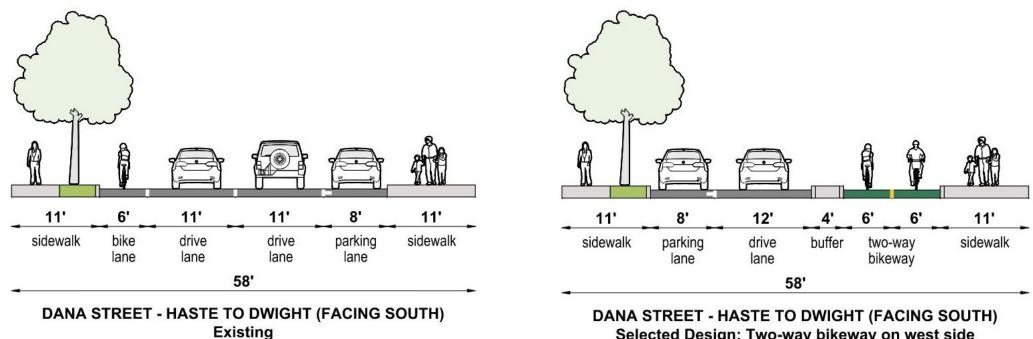
Berkeley Southside Complete Streets

## What we heard

### **Public Meeting General Takeaways**

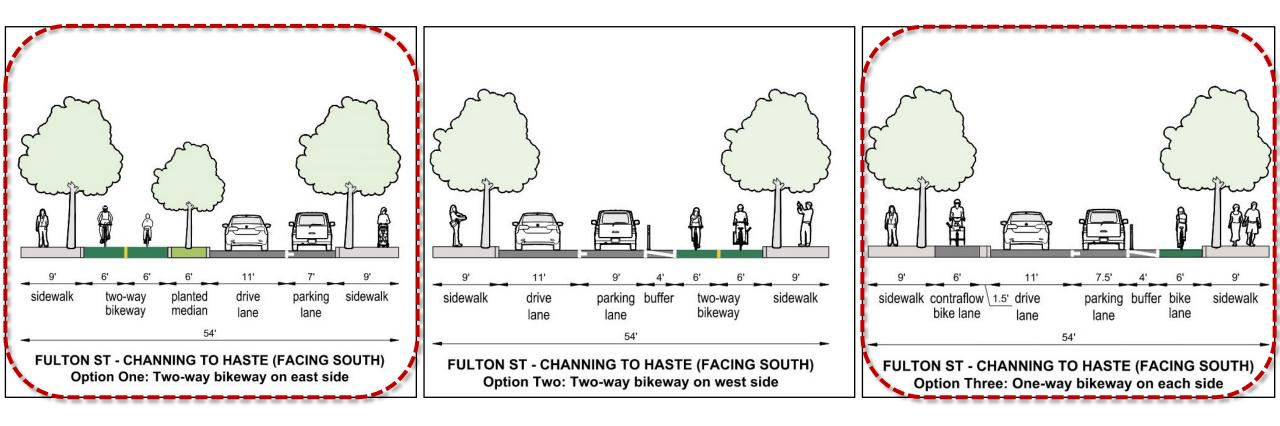
- Enthusiasm for improvements that support dedicating space in the public right of way to people walking, biking, and riding transit
- Importance of improvements within the project area connecting to larger citywide bike and transit networks
- Some concerns around merchant access and accommodating pick-up and drop-off for deliveries/ rideshare (primarily focused on Telegraph Ave)

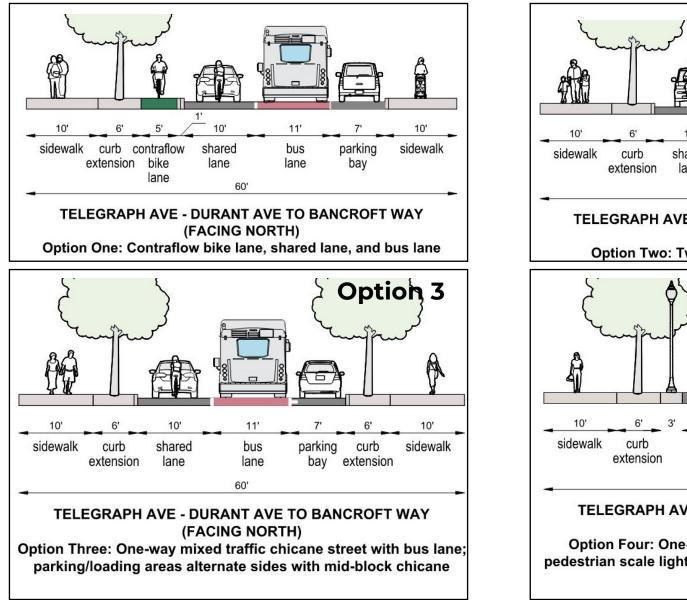
**Dana St**: General support for both pilot and permanent options.

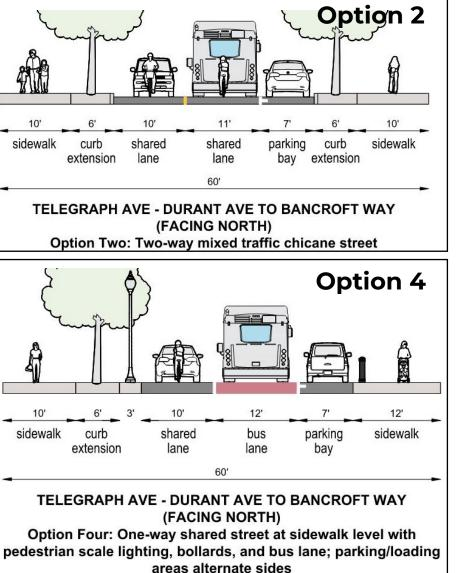


Selected Design: Two-way bikeway on west side

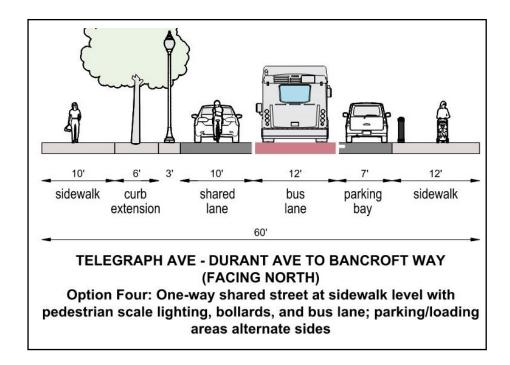
**Fulton St**: Preference for *Options 1 and 3*, but desire for protected bike facility that can connect easily to Oxford Street.



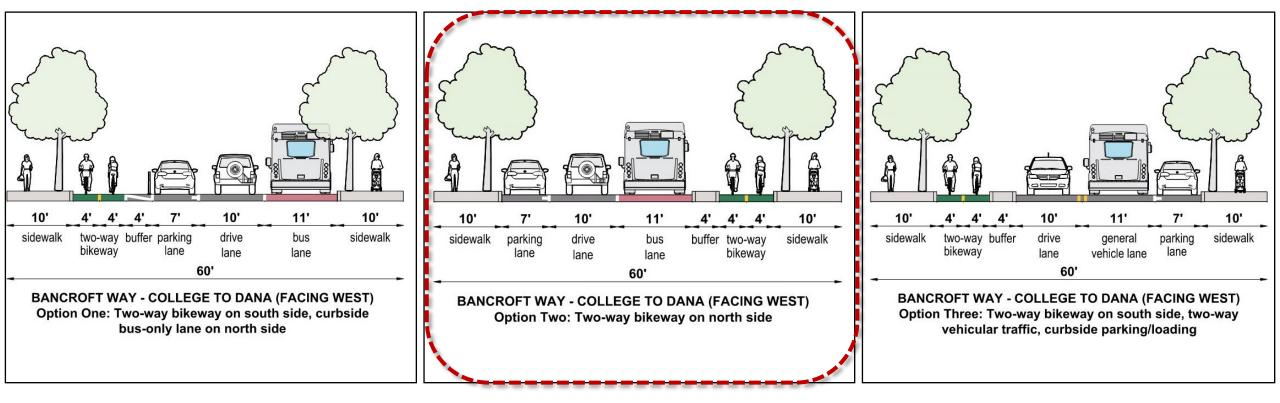




**Telegraph Ave**: Huge support for a car-free Telegraph Ave (with *Option 4* seen as the best option otherwise). Strong desire for dedicated/protected bike facility.



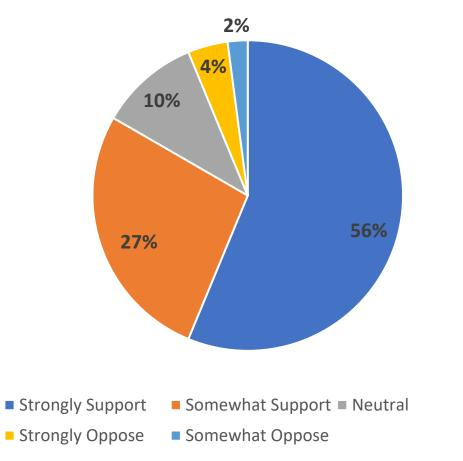
**Bancroft Way**: Preference for *Option 2*, interest expressed in wider sidewalks, concrete protection for cyclists, location of bike lane (next to campus). Concerns over driveway access.



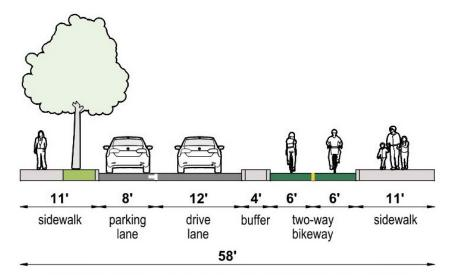
Berkeley Southside Complete Streets

### Public Meeting Poll Results: Dana Street

What do you think of the proposed design for Dana Street? (48 responses)



- Majority **strongly support** proposed design
- Top polled priorities for the street included:
  - Supporting local businesses
  - Safer, more comfortable, low-stress bike lanes
  - Building missing bikeway connections



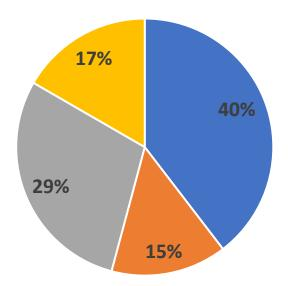
DANA STREET - HASTE TO DWIGHT (FACING SOUTH) Selected Design: Two-way bikeway on west side

### 11/19/2021

Berkeley Southside Complete Streets

### **Public Meeting Poll Results: Fulton Street**

Which option do you prefer for Fulton Street? (48 responses)

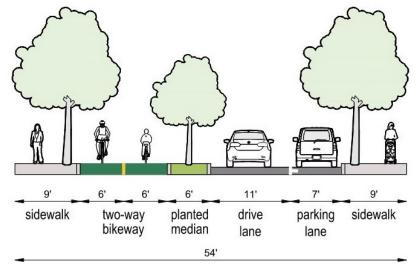


- Option 1
- Option 2

Option 3

I don't have a preference/I would prefer something else

- Preference for **Option 1**
- Top polled priorities for the street included:
  - Safer, more comfortable, low-street bike lanes
  - Building missing bikeways connections
  - Trees and greenery



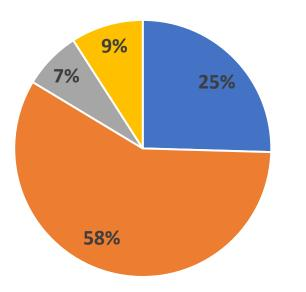
FULTON ST - CHANNING TO HASTE (FACING SOUTH) Option One: Two-way bikeway on east side

### 11/19/2021

Berkeley Southside Complete Streets

### Public Meeting Poll Results: Bancroft Way

Which option do you prefer for Bancroft Way? (55 responses)



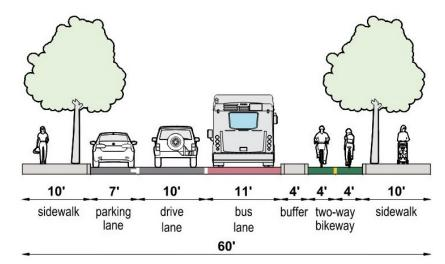
Option 1

Option 2

Option 3

I don't have a preference/I would prefer something else

- Safer, more comfortable, low-street bike lanes
- Building missing bikeways connections
- Faster, more efficient transit service



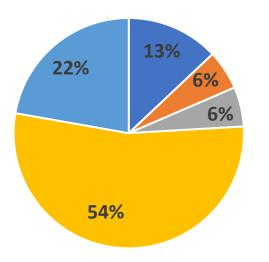
BANCROFT WAY - COLLEGE TO DANA (FACING WEST) Option Two: Two-way bikeway on north side

### 11/19/2021

Berkeley Southsiae Complete Streets

### Public Meeting Poll Results: Telegraph Ave

Which option do you prefer for Telegraph Avenue? (54 responses)



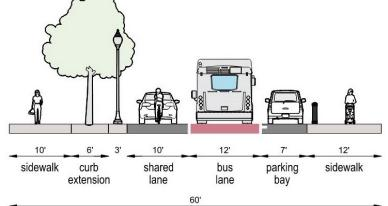
- Option 1
- Option 2

Option 3

- Option 4
- I don't have a preference/I would prefer something else

Building missing bikeway connections

bike lanes



• Safer, more comfortable, low-stress

Supporting local businesses

TELEGRAPH AVE - DURANT AVE TO BANCROFT WAY (FACING NORTH) Option Four: One-way shared street at sidewalk level with pedestrian scale lighting, bollards, and bus lane; parking/loading areas alternate sides

### 11/19/2021

Berkeley Southside Complete Streets

## **Online Survey**

### **Online Survey**

- 518 responses as of November 12
- 73% of respondents are Berkeley residents
- Survey opened on October 27
- Survey will close on November 28
- Following slides summarize responses through last Friday, November 12

Berkeley Southside Complete Streets Project: Join us on November 10, 2021 from 6:00-8:00PM for the first Online Open House. And don't forget to take our survey!

Take the Online Survey

#### Berkeley Southside Complete Streets Project Survey

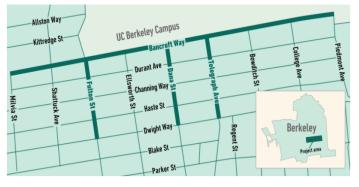
Welcome!

Thank you for participating in the Berkeley Southside Complete Streets Project Survey. This survey is being conducted by the City of Berkeley.

The Southside Complete Streets project will bring improvements for people walking, bicycling, taking transit, and supporting local businesses along Telegraph Avenue, Bancroft Way, Fulton Street, and Dana Street (see map below).

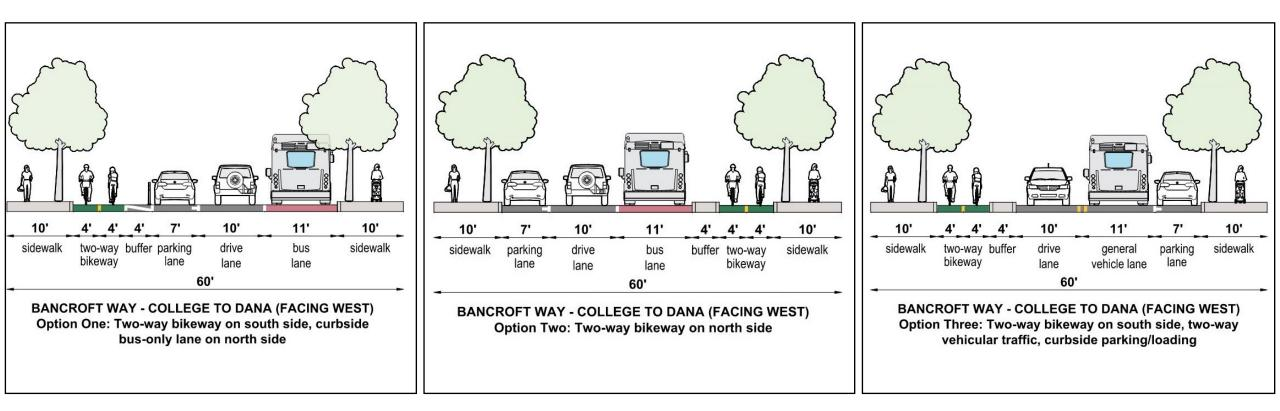
The City has just launched this project, and we are gathering community input to refine the draft designs. We're excited to hear your input!

The survey will close on Sunday, November 28, 2021 at 5:00PM PT.



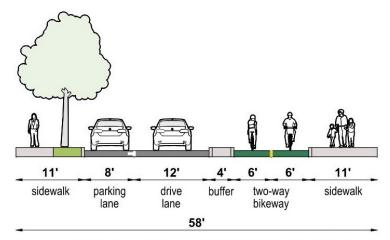
The focus of this project is Bancroft Way, Telegraph Avenue, Dana Street, and Fulton Street in Berkeley's Southside neighborhood

### **Example Online Survey Options**



### **Survey Results: Dana Street**

Options	Strongly Agree	Somewhat Agree	Neither Agree or Disagree		Strongly Disagree
Pilot Project Design	49.6%	34.5%	10.7%	2.1%	3.0%

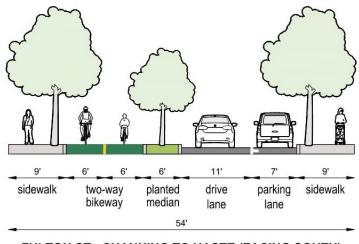


DANA STREET - HASTE TO DWIGHT (FACING SOUTH) Selected Design: Two-way bikeway on west side

Berkeley Southside Complete Streets

### **Survey Results: Fulton Street**

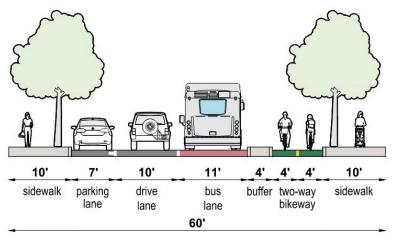
Options	Strongly Agree	Somewhat Agree	Neither Agree or Disagree	Somewhat Disagree	Strongly Disagree
<b>Option 1:</b> Two-way bikeway on east side	43.6%	39.3%	6.8%	5.9%	4.5%
<b>Option 2:</b> Two-way bikeway on west side	23.3%	44.3%	14.5%	11.8%	6.1%
<b>Option 3:</b> One-way bikeway on each side	21.1%	35.0%	18.2%	18.4%	7.4%



FULTON ST - CHANNING TO HASTE (FACING SOUTH) Option One: Two-way bikeway on east side

### Survey Results: Bancroft Way

Options	Strongly Agree	Somewhat Agree	Neither Agree or Disagree	Somewhat Disagree	Strongly Disagree
<b>Option 1:</b> Two-way bikeway south side, curbside bus-only lane on north side	27.9%	39.3%	15.3%	10.9%	6.6%
<b>Option 2</b> : Two-way bikeway on north side, bus-only lane on north side	35.4%	34.9%	12.5%	11.1%	6.0%
<b>Option 3</b> : Two-way bikeway on south side, two-way vehicular traffic, curbside parking/loading	11.1%	15.7%	16.7%	30.7%	25.9%



BANCROFT WAY - COLLEGE TO DANA (FACING WEST) Option Two: Two-way bikeway on north side

Berkeley Southside Complete Streets

# **Survey Results: Telegraph Avenue**

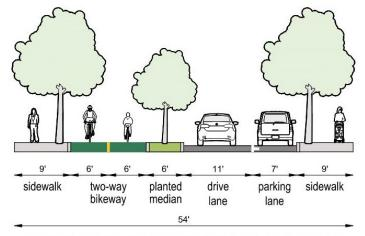
Options	Strongly Agree	Somewhat Agree	Neither Agree or Disagree	Somewhat Disagree	Strongly Disagree		
<b>Option 1:</b> Contraflow bike lane, shared lane, and bus lane	17.2%	34.2%	15.1%	20.2%	13.2%	10' 6' 5' 1' 10' 11' 7' 10' sidewalk curb contraflow shared bus parking sidewalk extension bike lane lane bay	
<b>Option 2</b> : Two-way mixed traffic, shared lane	4.9%	9.0%	12.4%	30.7%	43.1%	TELEGRAPH AVE - DURANT AVE TO BANCROFT WAY (FACING NORTH) Option One: Contraflow bike lane, shared lane, and bus lane	
<b>Option 3</b> : One-way mixed traffic chicane street with bus lane, parking/loading areas alternate sides with midblock chicane	5.3%	20.1%	20.8%	32.4%	21.4%		
<b>Option 4:</b> One-way shared street at sidewalk level with pedestrian scale lighting, bollards, and bus lane; parking/loading areas can alternate sides each block or mid-block	20.7%	25.7%	17.6%	20.5%	15.5%	10'       6'       3'       10'       12'       7'       12'         idewalk       curb       shared       bus       parking       sidewalk         60'       6'       6'       6'       6'       6'         TELEGRAPH AVE - DURANT AVE TO BANCROFT WAY (FACING NORTH)         Option Four: One-way shared street at sidewalk level with pedestrian scale lighting, bollards, and bus lane; parking/loading areas alternate sides	

Berkeley Southside **Complete Streets** 

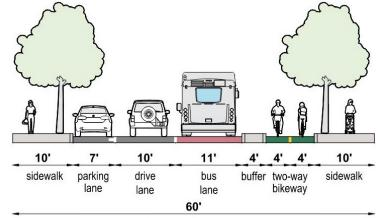
B-1

# **Preliminary Public Input Summary**

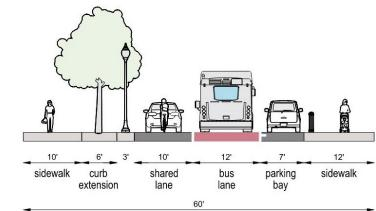
	Fulton	Bancroft	Telegraph
Workshop	Options 1 & 3	Option 2	Option 4
Survey	Option 1	Option 2	Options 1 & 4



FULTON ST - CHANNING TO HASTE (FACING SOUTH) Option One: Two-way bikeway on east side



BANCROFT WAY - COLLEGE TO DANA (FACING WEST) Option Two: Two-way bikeway on north side



TELEGRAPH AVE - DURANT AVE TO BANCROFT WAY (FACING NORTH) Option Four: One-way shared street at sidewalk level with pedestrian scale lighting, bollards, and bus lane; parking/loading

areas alternate sides

11/19/2021

# Institutional and Public Stakeholder Groups Engagement

### **Telegraph Business Improvement District (TBID):**

- Emergency response, especially EMTs responding to unhoused persons
- Would like better management of loading zones; double parking is an issue
- Would like better connection between Downtown and Telegraph Business Districts
- Goal: For Telegraph to operate as "the amazing complete commercial street it could be"

### Walk Bike Berkeley & Bike East Bay:

- Would like better connection between Downtown and Telegraph Business Districts
- Improve transit times with more frequent bus service and better bus reliability
- Support:
  - Telegraph Option 4 (Shared Street, but w/private vehicle traffic diverted at Haste St, contraflow bikeway)
  - Bancroft Option 1 or 2 (Bus only lane and two-way cycle track on south or north side of street)
  - Fulton Option 1 (Two-way cycle track on east side of street)
  - Dana Proposed Design

### Associated Students of the University of California (ASUC):

- General support for project
- Considering letter of support for specific alternatives

### UC Berkeley Staff (Capital Planning and Parking & Transportation):

- Concerned about cost and impacts to campus of Bancroft Option 2 (cycle track north side adjacent to curb and bus only lane)
- Recognizes the need for loading zones, business access, TNCs, overall curb management
- Aware that students are very excited about car-free/pedestrianized Telegraph
- Would like improved pedestrian scale sidewalk lighting
- Would like improvements to College/Bancroft (ie. raised intersection)
- Supports Fulton Option 1 (Two-way cycle track on east side of street) based on UC study
  of Oxford corridor

### AC Transit:

- Overall concerns about lane widths and turn radius sufficient for bus operations
- Supports:
  - Bancroft Option 1 (bus only lane north side; cycle track south side)
  - Telegraph Options 1, 3 (bus lane options)
  - Telegraph Option 4 (if includes bus lane)
- Does not support:
  - Bancroft Option 2 (cycle track north side adjacent to curb and bus only lane)
  - Bancroft Option 3 (1-way to 2-way)
  - Telegraph Option 2 (1-way to 2-way)

### **LBNL Shuttle operator:**

- Supports options for Bancroft and Telegraph with a bus lane, keeping 1-way traffic
- Concerned about confusion from contraflow bikeway in Telegraph Option 1

### **Berkeley Fire Dept**

- Need to maintain sufficient parking and travel lane widths for Fire truck operations
- Need clear width in the street for fire and emergency response as well as evacuation scenarios
- Consider fire aerial ladder access to taller buildings impacted by increasing setbacks from buildings
- Concrete bikeway buffers well-designed for Fire Dept vehicle access (a la Milvia)

### **Berkeley Traffic Engineering**

- Impacts to street operations from lane repurposing
- Maintain minimum parking and travel lane widths
- Need for traffic studies (currently being performed)

### **Commission on Disability**

- Overall support for project
- Detailed comments at December COD meeting

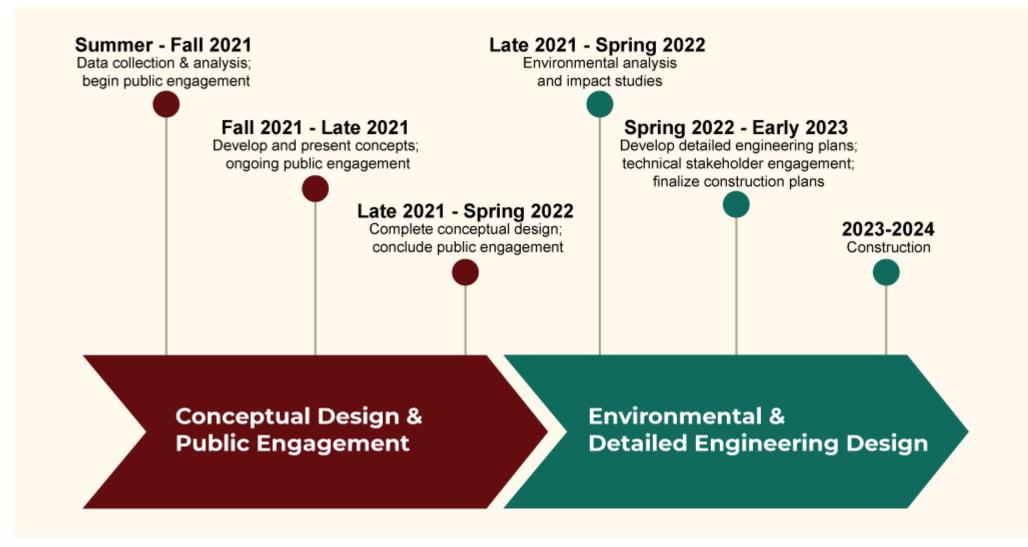


## **Next Steps**

- Technical Analysis of design alternatives (Nov/Dec):
  - Performance metrics based on three project goals:
    - Safety for all travelers
    - Transit performance improvements
    - Support Local Businesses
  - Assessment of baseline operations:
    - Traffic studies
    - ADA Accessibility
    - Parking Impacts
    - Emergency Access and Response (Police and Fire)

## **Next Steps**

- Identify Preferred Alternatives (Dec)
- Present to and seek feedback from Institutional and Public Groups Stakeholders (Dec/Jan)
- Open House #2 (Jan)
- Berkeley City Council (Feb)







#### MEMORANDUM

November 18, 2021

TO: Transportation Commission

FROM: Gordon Hansen, Senior Planner

SUBJECT: goBerkeley SmartSpace Parking Pilot Program

#### **RECOMMENDED ACTION**

Receive presentation and provide feedback and comments to staff on the proposed goBerkeley SmartSpace parking pilot and Council action for February 2022.

#### CURRENT SITUATION AND ITS EFFECTS

The City will introduce a one-year pilot program in June 2022 to improve parking availability, reduce greenhouse gas emissions, and increase travel options for visitors in two residential pilot areas. The pilot will be located on streets with Residential Preferential Parking (RPP) restrictions within one or two blocks of the Elmwood and Telegraph commercial districts.

The goBerkeley SmartSpace pilot will include:

- Demand-based paid parking for visitors (i.e., those without a valid parking permit), with a goal of 1-2 open spaces;
- Extending visitor time limits to eight (8) hours, providing additional parking options; and
- Providing more information about alternatives to driving and parking, particularly for local employees.

#### BACKGROUND


During the first goBerkeley parking pilot program (2013-2015), the City received feedback from residents, merchants, and employees about the "two-hour shuffle" in residential areas adjacent to commercial districts. The "two-hour shuffle" occurs when those who do not have a valid permit to park in RPP areas move their cars every two hours to avoid a citation for exceeding the time limit. In 2016, the City was awarded a grant for a pilot project to reduce pollution caused by this behavior and improve parking in residential areas. Originally called the Residential Shared Parking Pilot, the project was rebranded "goBerkeley SmartSpace" in 2019. Pilot planning and outreach was put on hold until mid-2021 due to the pandemic.

1947 Center Street, 4th Floor, Berkeley, California, 94704 Telephone: 510.981.7010 TDD: 510.981.6903 Fax: 510.981.7060 E-mail: transportation@ci.berkeley.ca.us

# City of Berkeley Vision 2050

Pathway to a Potential November 2022 Revenue Measure and Beyond





CITY **?F** BERKELEY

# What Is Driving the Problem?

- Most streets, sidewalks, sewer systems, parks, playgrounds, public buildings, etc. were built over 75 years ago.
- Revenues cannot keep pace with the rapid decline of aging infrastructure and the need for investments in sustainability and housing affordability
- \$1 Billion in deferred maintenance due to past underinvestment in local infrastructure
- Devastating impacts of climate change reliable and green infrastructure is even more important

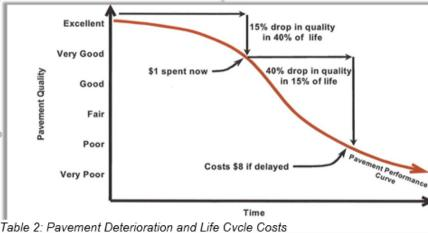


## Infrastructure Needs

#### \$1 BILLION IN CITYWIDE INFRASTRUCTURE NEEDS



Early investments in local infrastructure saves us money in the long-term and protects our quality of life.





## What Is the Goal?

- Create a dedicated source of funding to make a substantial impact on Berkeley's infrastructure, housing and sustainability needs
- Develop a program plan that reflects community priorities
- Ensure the funding mechanism is fair and equitable
- Ensure the distribution of benefits across communities is fair and equitable



# What We Need from You?

- Take our survey: <u>www.tinyurl.com/2050Survey</u>
- Your thoughts on:
  - State of local infrastructure
  - Availability of and access to affordable hous
  - Readiness for the impacts of climate chang
  - Ensuring equitable distribution of benefits
- Your input on potential funding priorities for Vision 2050 in the nearterm and long-term
- Your feedback on potential funding mechanisms





## **Local Needs**





Streets & Sidewalks




Affordable Housing

Bike, Pedestrian & Traffic Safety



## **Local Needs**





## Marina, Waterfront & Shoreline



Climate Change, Sea Level Rise & Wildfire Risk

Access to Transit



## **Local Needs**





Sewers, Storm Drains & Creeks to Protect Water Quality



Green Infrastructure

Aging Parks, Playgrounds, Restrooms & Public Buildings



## What are Your Priorities?

- Streets Reconstruction
- Traffic Safety
- Sidewalk Repair
- Underground Utilities
- ADA- Accessibility
- Infrastructure for Bicyclists/ Pedestrians
- Trees
- Old City Hall/Veterans Building
- Affordable Housing
- Seismic Safety
- Natural Gas Lines

Decommissioning

- Climate Change Resiliency
- San Pablo Park Pool and Center
- Solar Energy and Electric Vehicles
- Marina Docks, Pilings, Dredging
- Playgrounds
- Storm Drains
- Green Infrastructure
- Senior Centers
- Berkeley Pier/Ferry



# **Local Funding Mechanisms**

Тах Туре	Amount	Est. Total Funding	Avg. Cost Per Year	Tax Basis	Use of Funds	Tax Model	Exemptions
Infra. Bond	\$27 per \$100,000 AV	\$250m	\$200	\$ Assessed value	Capital only	Most progressive	No
	\$54 per \$100,000 AV	\$500m	\$400	\$ Assessed value	Capital only	Most progressive	No
Parcel Tax	15¢ per sq foot	\$250m (~\$12m /yr)	\$300	\$ per building sq foot	Capital + Maint.	Progressive	Low income/ senior
	30¢ per sq foot	\$500m (~\$25m /yr)	\$600	\$ per building sq foot	Capital + Maint.	Progressive	Low income/ senior
Sales Tax	0.5¢ per \$1.00	\$150m	Varies – 10.75% total rate	Taxable purchases	Capital + Maint.	Least Progressive	Yes*

\*Essential purchases like groceries and prescription medicine are exempt



## What is Vision 2050?

A long-term plan to integrate solutions for sustainable and resilient infrastructure to meet the serious challenges of the future, including climate change, inequality, population increases, and obsolescence.

### **Core Values for Infrastructure Development**





### What Has Already Been B4 Done?

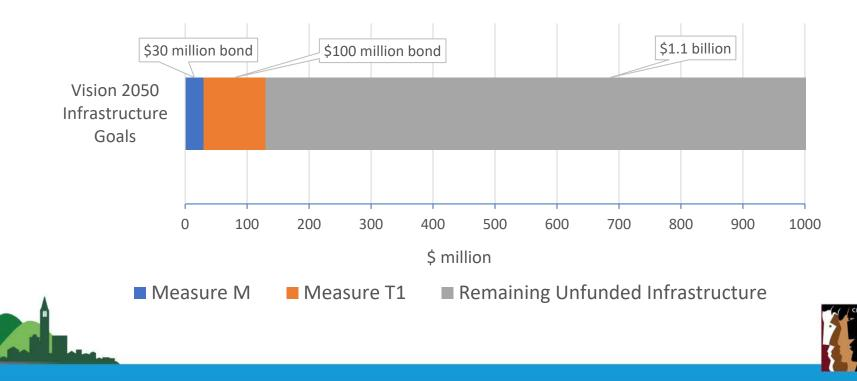
- Measure M Passed in 2012, \$30 million bond for street improvements/green infrastructure
- Measure T1 Passed in 2016, \$100 million bond to repair/replace aging infrastructure and facilities



## What Is Needed?

**B-4** 

Both measures started this important work, but significant additional funding is needed to implement Vision 2050



# **Current Work --> Long-Term Vision**

- Opinion polling of community to understand public priorities for investment and feasibility of various revenue measures
- Meetings with diverse community groups and stakeholders (residents, businesses, community orgs, advocates, etc.)
- Input gathered through polling/outreach will help identify priorities for a 2022 revenue measure and a long-term program plan to address local needs
   through 2050



## **Timeline to 2050**

### 2012-Now

- Measures M & T1 address first phase of infrastructure needs
- Adopt Vision 2050 framework for implementation
- Host community meetings to educate about Vision 2050

### Now – 2022

- Engage community to develop priorities for continued investment
- Finalize funding mechanism for a 2022 ballot measure

### 2022-2050

- Use feedback/lessons from 2022 revenue measure to develop future phases – thinking long-term about local priorities and how to fund them
- Fully implement Vision 2050



## How YOU Can Help

- Send questions/comments to Vision2050@CityofBerkeley.info
- Visit <u>www.tinyurl.com/2050Survey</u> and complete our Online Survey to let us know what local issues are important to you
- Spread the word! Share this survey with friends, neighbors and family to help us get a better understanding of community priorities






#### Divert Through Traffic on Telegraph to Haste Charles Siegel siegel@preservenet.com

There is heavy through traffic that travels north on Telegraph Ave. Currently, it continues north to Bancroft, turns left, and then continues north on Oxford St. or Shattuck Ave. As through traffic, it contributes nothing to neighborhood businesses.

There would be obvious benefits to sending this traffic west on Haste rather than Bamcroft. It would make Telegraph and Bancroft less congested, increasing pedestrian safety and transit speed and making it easier to convert Bancroft to one lane—and ultimately also to convert Oxford St. to two lanes.

This change would be easy to make and would be compatible with many options in the Southside Complete Streets project. Currently, the two main lanes on Telegraph only let traffic go straight ahead, while drivers must use an out-of-the-way turning lane to turn left.



Three ways of changing this are worth studying:

- Make both the center lane and the left lane left-turn-only and the right-lane straight-ahead-only.
- Make the left lane left-turn-only, the center lane both left-turn and straight-ahead, and the right lane straight-ahead-only.
- Widen the sidewalk on the west side of the street so there are only two traffic lanes, one left-turnonly lane and one straight-ahead-only lane.

There should also be signs above the intersection telling through traffic to turn left and local traffic to go straight ahead. If there are two left-turn lanes, there should probably be a pedestrian-only signal phase, as there is at Telegraph/Bancroft.

It makes no sense to direct through traffic through streets that are congested and filled with pedestrians. If we redirect this traffic down Haste, it can turn north on Shattuck, MLK, or Sacramento, dispersing the traffic so there is less congestion and giving us more leeway to improve Telegraph, Bancroft, and Oxford.





November 17, 2021

To Eric Anderson, Southside Complete Streets Consultants, Berkeley Transportation Commission Re: Southside Complete Streets

Thank you for working hard to advance needed safety improvements and connectivity on streets in Southside: many have struggled for years (decades) to keep people safe moving around the area, and this project moves us a long way in the right direction.

Bike East Bay and Walk Bike Berkeley support these high-level goals for this project:

- Better connecting the Telegraph and Downtown business districts. These two districts will greatly benefit when they function as one large Cal area destination.
- Improving transit times with more frequent bus service and better bus reliability.

With these two goals as primary concerns, Bike East Bay and Walk Bike Berkeley support the following options for Southside Complete Streets.

Telegraph Ave: We support Option 4, Sidewalk-Level Paving:

In addition, we support:

- Encouraging through traffic to turn left at Haste St by modifying the Haste/Telegraph intersection, in order to reduce congestion.
- This option would be even better if it included a southbound counterflow bike lane, as much pedestrian-orientation as possible, and restrictions on private vehicle traffic.
- If sidewalk-level paving is cost-prohibitive, we support a curbed design for the near term.

#### **Bancroft Way**

**College to Dana:** We support one traffic lane, an exclusive bus lane, and a two-way bike track, as in Options 1 and 2.

**Fulton to Shattuck:** We support one traffic lane, an exclusive bus lane, and a two-way bike track, as in Option 2. We are open to having the bike track on either the north or south side of the street, but of course, it should be on the same side along the entire length of Bancroft.

In addition, we support:

- From Dana to College: Removing parking to widen the sidewalk on the south side of the street where it would be helpful to support businesses and pedestrians.
- At Bancroft/Fulton: Removing the slip-right turn lane.

Fulton Street: We support Option 1, two-way bike track on the east side of the street.

In addition, we support

• In a future project, extending this bike track north to create a two-way bike track on Oxford St. adjacent to campus.

**Dana St:** We support the proposed option.

Thank you in advance for considering our input and we look forward to construction starting in 2023.

Charles Siegel and Ben Gerhardstein, Walk Bike Berkeley Dave Campbell. Bike East Bay

From:	Sam Kaplan-Pettus
To:	Javandel, Farid
Cc:	Gard, Alisha
Subject:	Re: Transportation Commission Public Comment
Date:	Tuesday, November 16, 2021 1:59:23 PM
Cc: Subject:	Gard, Alisha Re: Transportation Commission Public Comment

Ok, thank you. Here is my public comment.

My name is Sam Kaplan Pettus and I am the chair of the youth commission but not representing the commission.

I writing you regarding Discussion Item 1, the Southside Complete Streets Project, and in particular, the proposal for Telegraph avenue. I support an expanded option number 4. We should have no cars on Telegraph and we busses can take other routes. The youth of the city, whether middle school, high school, or college frequently go to Telegraph avenue. That environment is made more dangerous by cars and less accessible by the lack of space. Furthermore, youth are far more likely to rely on walking, biking, and bussing which are all modes of transportation that have been deprioritized. We need to build infrastructure that priorities those low emission alternatives rather than cars. Lastly, a car-free Telegraph would be an attraction for the youth of our city. By providing a safer area with space for eating and socializing youth will have a place to go and not only shop but stay and spend time. This change will be good for the youth of the city and the community at large. Thank you for your hard work and I look forward to collaboration between our commissions.

On Tue, Nov 16, 2021 at 12:50 PM Javandel, Farid <<u>FJavandel@cityofberkeley.info</u>> wrote:

Yes. Please send your written comment and we will provide it to the Commission members.

Best Regards,

Farid

From: Sam Kaplan-Pettus <<u>kpsmas123@gmail.com</u>> Sent: Tuesday, November 16, 2021 10:13 AM To: Javandel, Farid <<u>FJavandel@cityofberkeley.info</u>> Subject: Transportation Commission Public Comment

WARNING: This is not a City of Berkeley email. Do not click links or attachments unless you trust the sender and know the content is safe.

Hello,

I am hoping to submit a written public comment on an item on agenda for this Thursday's Transportation Commission meeting. Is that possible? I am the chair of the youth commission but will not be representing the commission.

Thank you so much for your work.

---

Thanks,

Sam

--Thanks, Sam ---sent by iPhone