

# AGENDA

# **REGULAR MEETING OF THE PLANNING COMMISSION**

This meeting is held in a wheelchair accessible location. <u>Click here to view the entire Agenda packet</u>.

Wednesday, October 3, 2018 7:00 PM North Berkeley Senior Center 1901 Hearst Ave / MLK Jr. Way

See "MEETING PROCEDURES" below. All written materials identified on this agenda are available on the Planning Commission webpage: <u>http://www.ci.berkeley.ca.us/ContentDisplay.aspx?id=13072</u>

# PRELIMINARY MATTERS

- Roll Call: Pinto, Prakash, appointed by Councilmember Maio, District 1 Martinot, Steve, appointed by Councilmember Davila, District 2 Schildt, Christine, Chair, appointed by Councilmember Bartlett, District 3 Lacey, Mary Kay, appointed by Councilmember Harrison, District 4 Beach, Benjamin, appointed by, Councilmember Hahn, District 5 Kapla, Robb William, for Councilmember Wengraf, District 6 Fong, Benjamin, appointed by Councilmember Worthington, District 7 Vincent, Jeff, appointed by Councilmember Droste, District 8 Wrenn, Rob, Vice Chair, appointed by Mayor Arreguin
- 2. Order of Agenda: The Commission may rearrange the agenda or place items on the Consent Calendar.
- **3.** *Public Comment:* Comments on subjects not included on the agenda. Speakers may comment on agenda items when the Commission hears those items. (See "Public Testimony Guidelines" below):
- 4. Planning Staff Report: In addition to the items below, additional matters may be reported at the meeting. Next Commission meeting: November 7, 2018
- 5. Chairperson's Report: Report by Planning Commission Chair.
- 6. Committee Reports: Reports by Commission committees or liaisons. In addition to the items below, additional matters may be reported at the meeting.
- 7. Approval of Minutes: Approval of Draft Minutes from the meeting on September 5, 2018.
- 8. Future Agenda Items and Other Planning-Related Events: None.

**AGENDA ITEMS:** All agenda items are for discussion and possible action. Public Hearing items require hearing prior to Commission action.

9.	Action: Recommendation:	Public Hearing: Zoning Ordinance Amendments Supporting Small Businesses Hold public hearing and consider Zoning Ordinance	
	Written Materials: Web Information: Continued From:	amendments recommended to support small businesses. Attached. N/A. 7/18/18.	
10.	Discussion: Recommendation:	<b>Planning Commission 2018-2019 Work Plan</b> Discuss Council's referral regarding Commission work plans and elect Commissioners to develop Planning Commission's 2018-2019 work plan.	
	<i>Written Materials: Web Information: Continued From:</i>	Attached. N/A. N/A.	
11.	Action: Recommendation:	<b>Cannabis October Council Work Session</b> Appoint a Commissioner to attend the Council's October 9, 2018 work session regarding cannabis ordinances and selection process.	
	Written Materials: Web Information: Continued From:	Attached. N/A. N/A.	
12.	Discussion: Recommendation: Written Materials: Web Information: Continued From:	<b>Council Referral: Auto Sales in C-SA District</b> Discuss referral. Attached. N/A. N/A.	

**ADDITIONAL AGENDA ITEMS:** In compliance with Brown Act regulations, no action may be taken on these items. However, discussion may occur at this meeting upon Commissioner request.

Information Items: None.

Communications: None.

Late Communications: None.

ADJOURNMENT

#### Meeting Procedures

#### Public Testimony Guidelines:

Speakers are customarily allotted up to three minutes each. The Commission Chair may limit the number of speakers and the length of time allowed to each speaker to ensure adequate time for all items on the Agenda. *To speak during Public Comment or during a Public Hearing, please line up behind the microphone.* Customarily, speakers are asked to address agenda items

when the items are before the Commission rather than during the general public comment period. Speakers are encouraged to submit comments in writing. See "Procedures for Correspondence to the Commissioners" below.

#### Consent Calendar Guidelines:

The Consent Calendar allows the Commission to take action with no discussion on projects to which no one objects. The Commission may place items on the Consent Calendar if no one present wishes to testify on an item. Anyone present who wishes to speak on an item should submit a speaker card prior to the start of the meeting, or raise his or her hand and advise the Chairperson, and the item will be pulled from the Consent Calendar for public comment and discussion prior to action.

### Procedures for Correspondence to the Commissioners:

- To have materials included in the packet, the latest they can be submitted to the Commission Secretary is close of business (5:00 p.m.), on Tuesday, eight (8) days prior to the meeting date.
- To submit late materials for Staff to distribute at the Planning Commission meeting, those materials must be received by the Planning Commission Secretary, by 12:00 p.m. (noon), the day before the Planning Commission meeting.
- Members of the public may submit written comments at the Planning Commission meeting. To submit correspondence at the meeting, please provide 15 copies, and submit to the Planning Commission Secretary before the start time of the meeting.
- If correspondence is more than twenty (20) pages, requires printing of color pages, or includes pages larger than 8.5x11 inches, please provide 15 copies.
- Written comments/materials should be directed to the Planning Commission Secretary, at the Land Use Planning Division (Attn: Planning Commission Secretary).

**Communications are Public Records:** Communications to Berkeley boards, commissions, or committees are public records and will become part of the City's electronic records, which are accessible through the City's website. **Please note: e-mail addresses, names, addresses, and other contact information are not required, but if included in any communication to a City board, commission, or committee, will become part of the public record.** If you do not want your e-mail address or any other contact information to be made public, you may deliver communications via U.S. Postal Service, or in person, to the Secretary of the relevant board, commission, or committee. If you do not want your contact information included in the public record, please do not include that information in your communication. Please contact the Secretary to the relevant board, commission, or commission, or commission, or commission, or commission, or commission, or commission.

*Written material* may be viewed in advance of the meeting at the Department of Planning & Development, Permit Service Center, **1947 Center Street**, **3**<sup>rd</sup> **Floor**, during regular business hours, or at the Reference Desk, of the Main Branch Library, 2090 Kittredge St., or the West Berkeley Branch Library, 1125 University Ave., during regular library hours.

*Note: If you object to a project or to any City action* or procedure relating to the project application, any lawsuit which you may later file may be limited to those issues raised by you or someone else in the public hearing on the project, or in written communication delivered at or prior to the public hearing. The time limit within which to commence any lawsuit or legal challenge related to these applications is governed by Section 1094.6, of the Code of Civil Procedure, unless a shorter limitations period is specified by any other provision. Under Section 1094.6, any lawsuit

or legal challenge to any quasi-adjudicative decision made by the City must be filed no later than the 90th day following the date on which such decision becomes final. Any lawsuit or legal challenge, which is not filed within that 90-day period, will be barred.

Meeting Access: This meeting is being held in a wheelchair accessible location. To request a disability-related accommo-dation(s) to participate in the meeting, including auxiliary aids or services, please contact the Disability Services Specialist, at 981-6418 (V) or 981-6347 (TDD), at least three (3) business days before the meeting date.

Please refrain from wearing scented products to public meetings.



#### 1 2

# DRAFT MINUTES OF THE REGULAR PLANNING COMMISSION MEETING September 5, 2018

- 3 The meeting was called to order at 7:01 p.m.
- 4 Location: North Berkeley Senior Center, Berkeley, CA
- 5 **Commissioners Present:** Steve Martinot, Robb William Kapla, Christine Schildt, Jeff Vincent,
- Benjamin Fong, Prakash Pinto, Rob Wrenn, Benjamin Beach, Leah Simon-Weisberg (substitute
  for Mary Kay Lacey) (arrived at 7:09).
- 8 **Commissioners Absent:** Mary Kay Lacey (excused).
- 9 Staff Present: Secretary Alene Pearson, Sydney Stephenson, and Elizabeth Greene.
- 10 **ORDER OF AGENDA:** No changes.
- 11 CONSENT CALENDAR: None.
- 12 **PUBLIC COMMENT PERIOD:** No speakers.
- 13 **PLANNING STAFF REPORT:** Staff has provided a laminated Zoning Map for each
- 14 Commissioner meeting. The next Commission meeting will be on October 3 with two items:
- public hearing for the small business package and formalized work plan report for the Planning
   Commission.
- 17 COMMUNICATIONS IN PACKET:
- 2018-09-05 Marisa Kendall Housing Reporter for East Bay Times Information
   Request
- 2018-09-05 Rob Wrenn Planning Commissioner Memo with attachments for Item 9
- 2018-09-05 Cal Dems More Student Housing Now Support, Item 9
- 2018-09-05 ASUC Letter of Support More Student Housing Now Resolution, Item 9
- 23 24
  - LATE COMMUNICATIONS (Received after the Packet deadline):
- 2018-09-05 Aaron Eckhouse Student Housing in the Southside, Item 9
- 2018-09-05 Derek Sagehorn Student Housing in the Southside, Item 9
- 27 **LATE COMMUNICATIONS** (Received and distributed at the meeting): None.
- 28 CHAIR REPORT: There has been no commission or subcommittee meeting since July. The

29 Chair reported on the Ashby Bart Community meeting for public comment on the Adeline

30 Corridor Project.

- 31 **COMMITTEE REPORT:** The second bundle of the Zoning Ordinance Revision Project (ZORP)
- is being worked on by staff and the next subcommittee meeting shall be at the end of October or
- beginning on November. The September 20 JSISHL committee meeting is cancelled.

# 34 **7. APPROVAL OF MINUTES:**

Motion/Second/Carried (Vincent/Schildt) to approve the Planning Commission Meeting
 Minutes from July 18, 2018. Ayes: Martinot, Schildt, Fong, Kapla, Vincent, Beach. Noes: None.
 Abstain: Pinto and Wrenn. Absent: Simon-Weisberg. (6-0-2-1)

38

49

50

51

52

54 55

# 39 8. FUTURE AGENDA ITEMS AND OTHER PLANNING-RELATED EVENTS: None.

# 40 AGENDA ITEMS

# 41 9. Discussion: Student Housing in the Southside

Staff presented the report by briefly reviewing the six related Council referrals, UC related actions, and State regulations related to affordable student housing. The report included analysis of six Council referrals related to affordable housing; the City Attorney's analysis of the possible local density bonus regulations; description of SB 1227 related to creating affordable housing; and potential CEQA analysis that may be necessary to implement Zoning changes. Staff identified five possible actions related to student housing in the Southside:

- 48 Short term:
  - 1. Car-Free Housing
  - 2. Community benefit
  - 3. Convert commercial space
    - 4. Implement SB 1227
- 53 Long-term
  - 5. ZO changes to modify height and FAR

The Commission first discussed the City Attorney's memo and requested that staff and the 56 City Attorney continue to explore the option of creating a local density bonus program with an 57 additional 15% density bonus. The Commission then discussed the five actions proposed by 58 staff, as well as the actions proposed by Commissioner Wrenn. Commissioner Wrenn's memo 59 60 included: eliminating parking requirement in the R-S, upzoning R-3 parcels in the Southside to R-S, and creating an additional 15% density bonus in the Southside. The Commission also 61 62 discussed connecting the actions discussed to incentives for affordable housing as much as possible. The Planning Commission discussed the possibility of a supplemental EIR that would 63 have a shorter timeframe than two years, and the possibility of using the Council approved 64 \$45,000 for CEQA analysis of student housing zoning amendments. The Commission made 65 the following motion: 66

67 68

69

Motion/Second/Carried (Fong/Kapla) to give direction to staff to: 1) prioritize the car-free housing and conversion of commercial space to residential actions and continue analyzing

the other three actions; 2) consider affordability incentives and requirements for all five
actions; 3) analyze Commissioner Wrenn's proposals; 4) explore expediting EIR and/or
supplemental EIR options; 5) analyze the in-lieu option and additional 15% for density
bonus; 6) encourage UC to build affordable student housing; and 7) prioritize actions that
take less time and money. Ayes: Martinot, Schildt, Fong, Kapla, Vincent, Wrenn, Beach
Simon-Weisberg, Pinto. Noes: None. Abstain: None. Absent: None. (9-0-0)

- 76
- 77 Public Comments: 26 speakers.

# 7810. Discussion:Referral Response: Amending Moderate Impact Home79Occupation Regulations

- 80 Staff presented the Council referral related to Moderate-Impact Home Occupation and the
- four additional amendments to the Home Occupations Chapter (BMC 23C.16) that staff
- proposed. The Referral includes an amendment to reduce the level of discretion for
- 83 Moderate Impact Home Occupations that involve five or fewer customer or client visits per
- day from UP to an AUP. The Use Permit would still be required for Moderate Impact Home
- 85 Occupations that involve more than 5 visits and storage or handling of goods on-site.
- 86 The four issues discussed in the report included:
- 1. Expanding customer/client visits to not only teaching-related Home Occupation (HO) 87 businesses. Two options were presented: 88 Allow five or fewer visits per day for Moderate-Impact HOs with an AUP 89 Allow four or fewer visits per day for Low-Impact HOs (with a ZC) and allow five 90 or more visits per day for Moderate Impact HOs (with an AUP) 91 2. Allow HO businesses in Accessory Buildings and Accessory Dwelling Units. The 20% 92 and 400 sq. ft. threshold would apply to ADUs but would not apply to Accessory 93 Buildings. 94 3. Allow handling, processing, and storage of goods on-site (except outdoors). 95 4. Reformat and restructure the chapter by consolidating information and requirements. 96 The Planning Commission discussed the four issues and proposals and provided staff with 97 direction and input. The Commission made the following motion: 98 Motion/Second/Carried (Schildt/Vincent) to request from staff to prepare Zoning language for 99 the Home Occupations chapter amendments including: 1) staff proposed option to allow four 100 or fewer visits per day for Low-Impact HOs (with a ZC) and allow five or more visits per day 101 for Moderate Impact HOs (with an AUP); 2) allow HO businesses in Accessory Buildings and 102 Accessory Dwelling units (making sure that HOs in ADUs are owner occupied) and 103 eliminating size threshold for Accessory Buildings; 3) allow handling, processing, and 104 storage of goods on-site (except outdoors); and 4) reformat and restructure the chapter by 105 consolidating information and requirements. Ayes: Martinot, Schildt, Fong, Kapla, Vincent, 106 Wrenn, Beach Simon-Weisberg, Pinto. Noes: None. Abstain: None. Absent: None. (9-0-0-0) 107

#### 108

- 109 Public Comments: 1 speaker.
- 110 The meeting was adjourned at 10:02 pm
- 111 Commissioners in attendance: 9 of 9
- 112 Members in the public in attendance: 46
- 113 **Public Speakers: 27 speakers**
- Length of the meeting: 3 hour and 1 minute

# Page 1 of 13



Planning and Development Department Land Use Planning Division

# STAFF REPORT

DATE: October 3, 2018

TO: Members of the Planning Commission

FROM: Alene Pearson, Principal Planner

SUBJECT: Public Hearing on Zoning Ordinance Amendments Supporting Small Businesses

#### SUMMARY

On June 20, 2018 and July 18, 2018, the Planning Commission considered a set of six City Council recommendations for Zoning Ordinance modifications that support Berkeley's small businesses. On July 18th, the Commission requested that a Public Hearing be set on October 3, 2018 to decide final direction on draft Zoning Ordinance amendments.

The list of amendments under consideration can be found in the September 21, 2018 Public Hearing Notice (*see Attachment 1*). Full red-lined text of draft Zoning Ordinance amendments is provided as *Attachment 2*. This report provides information requested by Commission, a summary of draft amendments, and questions for the Commission to consider. Direction given by the Planning Commission will provide information needed to finalize Zoning Ordinance amendments, which will be forwarded to City Council.

#### BACKGROUND

In April 2017, City Council referred to the City Manager development of programs and policies to support Berkeley's small businesses. The referral specifically called for streamlined zoning and permitting. Over the course of two meetings, Planning Commission considered recommendations, gave direction and asked staff to draft Zoning Ordinance amendments to be discussed at a Public Hearing. The Planning Commission also requested staff provide additional information on the following three subjects:

#### Parking Standards

Many cities' parking standards are based on the *Parking Generation Manual* published by the Institute of Transportation Engineers (ITE). Berkeley developed parking standards using this source in 1999 and landed on a base parking requirement of 1 space per 500 square feet (1:500) for most commercial uses and 1 space per 300 square feet (1:300) for Quick Service and Full Service Restaurants. The thought at the time was that restaurants generated more trips than generalized commercial businesses and therefore needed additional parking.

Over the last 20 years, climate awareness and improved public transportation options and experiences (e.g. real time arrival tracking etc.) have changed the way people travel. In recent years, adoption of bike-, car-, and ride-sharing has contributed to mode-shifts and reduced

Public Hearing on Zoning Ordinance Amendments to Support Small Businesses Page 2 of 13

parking needs. Reduction in parking requirements may also be justified in walkable districts where patrons "park once and walk" to multiple destinations.

In trying to weigh the benefits of 1:500 versus 1:300 (as required with Recommendation 2), staff looked to neighboring cities, but found this approach problematic. Similar to Berkeley, most jurisdictions used earlier versions of ITE's *Parking Generation Manual* or followed other neighboring jurisdiction's standards. These comparisons created circular logic and did not illustrate any obvious best practices.

#### Levels of Discretion

The City of Berkeley has two types of Use Permits: Administrative Use Permits (AUPs) and Use Permits with a Public Hearings (UP(PH)s). AUPs and UP(PH)s are required (as designed in the Zoning Ordinance) for land uses that have the potential for negative impacts on surrounding neighborhoods. Permits can be approved if use is consistent with the purposes of the district and not detrimental to the neighborhood.

Both AUPs and UP(PH)s require noticing of neighbors, allow for public comment, and can be appealed. AUPs are reviewed and approved by staff. If an AUP is appealed, it goes to ZAB. ZAB's decision on an AUP can be appealed to City Council. UP(PH)s are reviewed by the Zoning Adjustments Board and require a Public Hearing. ZAB's decision can be appealed to City Council. AUPs can take approximately 2-8 months for approval. A UP(PH) can take between 6-24 months. An AUP can cost between \$1800 and \$3,300. A UP(PH) can cost between \$5,200 and \$7,000.

#### Permit Thresholds

Recommendations 2 and 5 require Planning Commission to evaluate permit thresholds<sup>1</sup> for certain commercial uses in select districts. Specifically, 1) condensing food service categories requires permit threshold modifications in C-DMU and C-E; and 2) modifying level of discretion for Commercial Recreation Centers (CRCs) from UP(PH) to Zoning Certificate (ZC) and AUP requires establishing new permitting thresholds.

The July 18, 2018 Staff Report (*see Attachment 3*) provides a table of average sizes of commercial spaces by district. This analysis (based on available information) showed that commercial spaces in Neighborhood Commercial districts ranged between 1,237 -- 1,520 square feet and commercial spaces in Avenue Commercial districts ranged between 1,472 – 3,577 square feet.

At the July 18, 2018 meeting, the Commission recommended applying C-DMU's CRC permit thresholds to Avenue Commercial districts. The Commission was considering 3,000 to 5,000 square feet for the AUP-UP(PH) threshold for Neighborhood Commercial districts. Table 1 (below) provides examples of commercial spaces in Neighborhood Commercial districts that fall into this size range. This information is provided for illustrative purposes only and is meant to help visualize storefront sizes.

Table 1. Selected Commercial Spaces between 5000 and 5000 Square Feet					
Zoning District	Property Address	Square Feet	Current Tennant (Q2 2018)		
C-E	2887 College	3,231	Elmwood Laundry		
C-E	2635 Ashby	3461	Donato & Co.		
C-E	2959 College	3500	Wells Fargo Bank		
C-NS	2100 Vine	3,306	Earthly Goods		
C-NS	1475 Shattuck	3,350	Saul's Deli & Restaurant		
C-NS	1491 Shattuck	4,918	Books Inc		

#### Table 1: Selected Commercial Spaces between 3000 and 5000 Square Feet

<sup>1</sup> Permit thresholds are referred to throughout this report as the size in square feet that triggers a change in permit type (and level of discretion).

Public Hearing on Zoning Ordinance Amendments to Support Small Businesses Page 3 of 13

C-SA	2974 Sacramento	3,290	Sacramento Market
C-SA	3192 Adeline	3130	Firehouse Art Collective
C-SA	3250 Adeline	3,477	The Vault Cafe
C-SA	3215 Adeline	3,577	Washington Coin Wash
C-SO	1870 Solano (upper floor)	3,075	Old Republic Title Company
C-SO	1744 Solano	3,348	Pharmaca
C-SO	889 Ensenada Ave	3,500	Happy Hour Fitness

#### DISCUSSION

The Discussion section presents each of the six Recommendations in the context of:

- Existing Regulations
- Proposed Amendments (excerpts of code see Attachment 2 for full text)
- <u>Reasoning</u>
- Questions for Planning Commission

#### 1. <u>Remove Requirement to Provide Incremental Change in Parking Spaces Associated</u> with a Change of Use in the Commercial Districts

<u>Existing Regulations:</u> The Zoning Ordinance currently requires new businesses to provide additional parking ("the incremental change in parking") if a proposed use has a higher parking requirement than a previous use. This change is triggered solely by use and does not involve an increase in size of commercial space.

#### Proposed Amendments:

- In Chapter 23E.28 (Off-Street Parking and Transportation Services Fee), modify Section 23E.28.130 (Parking Requirements for Change of Use and Expansions of Buildings in the C, M, MM, MU and R-SMU Districts) to explicitly list districts requiring the incremental change in parking (i.e. M, MM, MU and R-SMU), thereby exempting C-districts. The following red-lined code excerpt from 23E.28.130 is provided as an example:
  - A. No change of use shall be required to meet the off-street parking requirements of either the district or this chapter unless <u>1</u>) the structure has been expanded to include new floor are or <u>2</u>) in the <u>M</u>, <u>MM, MU and R-SMU Districts</u>, the use is changed to one with a higher numerical parking standard than the district minimum.
- In Chapters 23E.36 (C-1), 23E.40 (C-N), 23E.48 (C-NS), 23E.52 (C-SA), 23E.60 (C-SO) and 23E.64 (C-W), modify Section 23E.XX.080.B (Parking Number of Spaces) to remove "or change of use." The following red-lined code excerpt from 23E.36.080 is provided as an example:
  - B. The district minimum standard parking requirement for commercial floor area is two spaces per 1,000 square feet of gross floor area. Uses listed in Table <u>23E.36.080</u> shall meet the requirements listed or the district minimum, whichever is more restrictive, for newly constructed floor area-or changes of use.

<u>Reasoning:</u> Finding additional off-street parking for existing commercial spaces is difficult and can require a parking waiver. Parking waivers are expensive and involve an AUP – adding time and money to the permitting process for businesses wanting to locate in existing commercial spaces. Removing the requirement for incremental parking associated with Public Hearing on Zoning Ordinance Amendments to Support Small Businesses Page 4 of 13

change of use has the potential to reduce vacancies by making existing commercial spaces more attractive to small businesses.

**QUESTION FOR PLANNING COMMISSION:** Do the proposed draft amendments for Recommendation 1 reflect Planning Commission goals? If no, provide additional direction.

#### 2. <u>Condense Existing Food Service Categories (Carry Out, Quick Service, and Full</u> <u>Service) into a Single Category (Food Service Establishment)</u>

<u>Existing Regulations:</u> The Zoning Ordinance currently splits food service into three categories: Carry Out Food Stores, Quick Service Restaurants or Full Service Restaurants. Parking standards, levels of discretion, permitting thresholds, and findings differ by category and by commercial district. See Attachment 3, Table 2 (Food Service Establishment Regulations) for a summary current regulations.

#### Proposed Amendments:

# Note that collapsing food Service Categories creates four discrepancies in level of discretion that need to be addressed. Amendments resolve these issues as follows:

- 1. <u>Reduce level of discretion in C-T for Quick Service Restaurants</u> from UP(PH) to AUP if commercial space is greater than 1,500 square feet.
- 2. <u>Reduce level of discretion in C-W for Quick Service Restaurants</u> from UP(PH) to AUP if commercial space is greater than 1,500 square feet.
- 3. <u>Reduce level of discretion in the C-W for Full Service Restaurants</u> from UP(PH) to AUP if commercial space is over 2,500 square feet.
- 4. <u>Decrease the permit threshold that triggers an AUP in the C-DMU for Quick Service</u> <u>Restaurants and Carry Out Food Stores</u> from 2,000 square feet to 4,000 square feet.
- In Chapters 23E.36 (C-1), 23E.40 (C-N), 23E.44 (C-E), 23E.48 (C-NS), 23E.52 (C-SA), 23E.56 (C-T), 23E.60 (C-SO), 23E.64 (C-W), and 23E.68 (C-DMU), modify Section 23E.XX.030.A (Uses Permitted Table) to 1) replace three existing food service categories with "food service establishment"; 2) add corresponding levels of discretion; and 3) delete references to parking standards in 23E.XX.080. See red-lined excerpt from 23E.40.030.A as an example:

Table 23E.40.030				
Use and Required Permits				
Use Classification Special Requirements (if any)				
Food Service Establishments				
Carry Out Food Service Stores	AUP**			
Under 1,000 s.f.	ZC			
<u>Over 1,000 s.f.</u>	AUP**			
Quick Service Restaurants		Subject to additional parking requirements under		
<del>Under 1,000 s.f.</del>	ZC	Section <u>23E.40.080</u> .B		

# Page 5 of 13

Public Hearing on Zoning Ordinance Amendments to Support Small Businesses Page 5 of 13

Table 23E.40.030				
Use and Required Permits				
Use	Classification	Special Requirements (if any)		
Full Service Restaurants	AUP**			
Under 1,000 s.f.	ZC			

In Chapters 23E.36 (C-1), 23E.40 (C-N), 23E.44 (C-E), 23E.48 (C-NS), 23E.52 (C-SA), 23E.56 (C-T), 23E.60 (C-SO), 23E.64 (C-W), and 23E.68 (C-DMU), modify Section 23E.XX.030.A (Uses Permitted Table) to replace "incidental to food service at quick and full service restaurants" with "incidental to seated food service". Exact text may vary slightly, but will be similar to red-lined excerpt from 23E.40.030.A shown below:

Table 23E.40.030					
Use and Required Permits					
Use	Classification	Special Requirements (if any)			
Alcoholic Beverage Service of beer and	AUP	For on-site consumption only			
wine incidental to <u>seated</u> food service <del>at</del>	<u>ZC</u>				
quick and full service restaurants					

In Chapters 23E.36 (C-1), 23E.40 (C-N), 23E.44 (C-E), 23E.48 (C-NS), 23E.52 (C-SA), 23E.60 (C-SO), 23E.64 (C-W), and 23E.68 (C-DMU), modify Section 23E.XX.030.A (Uses Permitted Table) to delete references to "Quick and Full Service Restaurants" associated with Outdoor Café Seating. See red-lined excerpt from Table 23E.40.030.A as example:

Table 23E.40.030					
Use and Required Permits					
Use	Classification	Special Requirements (if any)			
Outdoor Cafe Seating		Quick and Full-Service Restaurants only			
When seating not abutting R-District	ZC				

Note that collapsing food Service Categories creates a discrepancy with respect to parking requirements for Food Service Categories. Amendments resolve this issue by reducing parking requirements from 1:300 to 1:500 for Quick Service and Full Service Restaurants in the Commercial districts.

 In Chapters 23E.36 (C-1), 23E.40 (C-N), 23E.48 (C-NS), 23E.52 (C-SA), 23E.60 (C-SO), and 23E.64 (C-W), modify Section 23E.XX.080.B (Parking – Number of Spaces Table or Public Hearing on Zoning Ordinance Amendments to Support Small Businesses Page 6 of 13

Off-Street Parking and Loading Requirements Table) to delete "Quick or Full Service Restaurants" row. See red-lined excerpt from Table 23E.40.080 as an example:

Table 23E.40.080			
Parking Required			
Use	Number of spaces		
Hospitals	One per each four beds plus one per each three employees		
Libraries	One per 500 sq. ft. of floor area that is publicly accessible		
Medical Practitioner Offices	One per 300 sq. ft. of floor area		
Quick or Full Service Restaurants	One per 300 sq. ft. of floor area		
Residential Uses, Nursing Homes	Refer to R-3 Standards, Section 23D.36.080		

Note that collapsing food Service Categories creates a discrepancy with respect to 1,000 square foot limit that currently applies to Carry Out Food Stores and Quick Service Restaurants in C-E. Amendments resolve this issue as by removing the size limitation.

 In Chapters 23E.44 (C-E), modify Section 23E.44.040 (Numerical Limitations Table) to delete food service categories.

Table 23E.44.040			
Numerical Li	mitations		
Use	Number Limit	Size (sq. ft.)	Type of Permit
Art/Craft Shops, Gift/Novelty Shops, Jewelry/Watch Shops	No limit	1,500	Zoning Certificate
Bookstores, Periodical Stands	No limit	2,000	Zoning Certificate
Food Service Establishments:	25		
Carry Out Food Service		<del>1,000</del>	Subject to
Quick Service Restaurants		<del>1,000</del>	classifications listed
Full Service Restaurants		None	in Table <u>23E.44.030</u>
Photocopy Stores, Printing, Fax, Magnetic Disk	No limit	1,000	Zoning Certificate
Reproduction Services			

• The following Sections explicitly reference one or more food service categories. Modifications remove these references, but maintain the intent of the Zoning Ordinance using alternate language. Code excerpts are provided below:

# Page 7 of 13

Public Hearing on Zoning Ordinance Amendments to Support Small Businesses Page 7 of 13

#### 23E.52.030.A (Uses Permitted Table/Alcoholic Beverage Service)

No service of distilled alcoholic beverages is allowed along Adeline Street south of Ashby Avenue, except as incidental to meals in Full Service Restaurants only seated food service; see Section 23D.52.060 D1.

#### 23E.56.030.A (Uses Permitted Table/Alcoholic Beverage Service)

Service of distilled alcoholic beverages may be approved for full service restaurants only seated food service

#### 23E.60.030.A (Uses Permitted Table/Alcoholic Beverage Service)

Service of distilled alcoholic beverages may be approved for <u>full service restaurants only food</u> <u>service establishments providing seated food service; see Section 23E.60.060 D1</u>

#### 23E.52.060.D.1 (Use Limitations\*)

The sale and service of distilled alcoholic beverages (hard liquor) is prohibited along Adeline Street, south of Ashby Avenue, except that such service may be allowed subject to obtaining a Use Permit for <u>full seated food</u> service <u>and onsite consumption</u> restaurants when such service is incidental to meals.

#### 23E.56.060.C (Use Limitations\*)

On-premises service and consumption of distilled alcoholic beverages shall be permitted <u>with</u> in full service restaurants <u>seated</u> food service only.

#### 23E.60.060.D.1 (Use Limitations\*)

No on-premises service and consumption of distilled alcoholic beverages shall be allowed except in full service restaurants with seated food service, and subject to obtaining a Use Permit.

#### 23E.68.040.A.2 (Downtown Arts District Overlay)

The types of uses which would enhance the Arts District include ground floor retail uses which would contribute to the cultural vitality of the area, full- and quick-service restaurants seated food service, and uses which provide pedestrian scale and siting.

#### 23E.68.040.C (Downtown Arts District Overlay)

No new carry out food service store food service establishment exclusively providing food for offsite consumption or office use located on the ground floor adjacent to a street frontage may be established within the Downtown Arts District Overlay, either as a new use or as a change of use, unless an Administrative Use Permit is approved by the Zoning Officer subject to the findings in Section 23E.68.090.C.

#### 23E.68.090.C (Findings)

For each Administrative Use Permit obtained under Section <u>23E.68.040</u>.C to allow a <u>new food</u> <u>service establishment carry out food service store exclusively providing food for offsite</u> <u>consumption</u> or ground floor office use within the Downtown Arts District Overlay, the Zoning Officer must find that:

#### Section 23E.98.050 Definitions

Specialized food products and no more than 25% of retail space is devoted to one or more of the following Incidental Uses: owner operated and/or independent-Carry Out Food and/or Quick Service Restaurants food service establishments selling food from local and regional producers and sales of Retail Products from local and regional produce.

• The following Sections relate to findings for Carry Out Food Stores or Quick Service Restaurants. Modifications remove references or specific findings:

Public Hearing on Zoning Ordinance Amendments to Support Small Businesses Page 8 of 13

#### 23E.64.030.A (Uses Permitted Table/Food Service Categories)

Food service drive-through prohibited on San Pablo. See Section <u>23E.64.040</u>.C and E. Also see Section <u>23E.64.090</u>.H for special findings

**23E.64.090.H (Findings for Quick Service and Carry Out Food Stores):** Delete "H"

<u>Reasoning</u>: Food service categories were established to track quotas, which are no longer in effect. In most districts, levels of discretion and thresholds are consistent, eliminating the need for specific categories. In the instances where there are inconsistencies, staff has noted exceptions.

#### **QUESTIONS FOR PLANNING COMMISSION:**

<u>Reducing Discretion from UP(PH) to AUP:</u> In three instances (in C-T and C-W) certain food service categories require UP(PH)s and therefore create a conflict in condensing food categories. Since the aim of this referral is to streamline permitting, staff used the lower level of discretion (AUPs – which still require neighbor noticing and are subject to appeal) in the draft Zoning Ordinance amendments in these districts. **Does the Commission agree with this approach? If not, provide alternate direction.** 

<u>Determining ZC-AUP threshold for Food Service Establishments in the C-DMU:</u> Currently the permit threshold that triggers an AUP in the C-DMU for Quick Service Restaurants and Carry Out Food Stores is 2,000 square feet. The permit threshold that triggers an AUP for Full Service Restaurants is 4,000 square feet. Other commercial districts consistently have low ZC-AUP permit thresholds of either 1,000 square feet (Neighborhood Commercial) or 1,500 square feet (Avenue Commercial). However, the C-DMU is unique in its proximity to transit, UC Berkeley, the Civic Center Overlay, and the Arts District Overlay. It is also characterized by high density housing. *What ZC-AUP threshold does the Commission want to use for Food Service Establishments in the C-DMU?* 

<u>Removing 1:300 Parking Requirement for Food Service Establishments:</u> Two food service categories (Quick Service Restaurants and Full Service Restaurants) require more parking than Carry Out Food Stores. As explained in this report, parking regulations were established in 1999 and may not reflect current needs and/or customer shopping patterns. Since the aim of this referral is to reduce barriers to small businesses, draft Zoning Ordinance amendments are written with 1:500 parking requirements for Food Service Establishments. **Does the Commission agree with this approach? If not, provide alternate direction.** 

<u>Removing 1,000 square foot Cap on Food Service Establishments in C-E:</u> Currently in the Zoning Ordinance, Carry Out Food Stores and Quick Serve Restaurants in C-E cannot exceed 1,000 square feet without a variance. This regulation was established to preserve the character and quality of storefronts within the commercial district. This regulation does not apply to Full Service Restaurants. Currently 25 Food Service Establishments are allowed in the C-E. The draft Zoning Ordinance amendments propose to remove the 1,000 square foot limit, but keep the numerical limitation of 25 and the AUP requirement to locate a Food Service Establishments in the district. **Does the Commission agree with this approach? If not, provide alternate direction.** 

Public Hearing on Zoning Ordinance Amendments to Support Small Businesses Page 9 of 13

# In addition to the above, do the proposed draft amendments for Recommendation 2 reflect Planning Commission goals? If no, provide additional direction.

#### 3. <u>Standardize Change of Use Square Footage Thresholds in Commercial Districts</u>

<u>Existing Regulations:</u> The Zoning Ordinance currently requires a UP(PH) for commercial businesses that establish in existing storefronts over a certain size that involve a change of use. Table 2 (below) lists Commercial districts and corresponding size thresholds that trigger a UP(PH):

Zoning District	Commercial Space (square feet)	Existing
C-E, C-N, C-NS, C-SO	over 3,000	UPPH
C-1, C-SA	over 5,000	UPPH

#### Table 2: Permits Required for Commercial Change of Use

#### Proposed Amendments:

In Chapters 23E.36 (C-1), 23E.40 (C-N), 23E.44 (C-E), 23E.48 (C-NS), 23E.52 (C-SA), and 23E.60 (C-SO) modify the legend in Section 23E.XX.030.A (Uses Permitted Table) to reduce the level of discretion from UP(PH) to AUP for the size thresholds listed in the table above. See red-lined example from 23E.36.030.A:

Legend:				
ZC – Zoning Certificate	*Change of Use of floor area <del>between 3,000 and 5,000 sq. ft. shall</del>			
AUP – Administrative Use Permit	<del>require an AUP;</del> over <u>3,000 </u> 5,000 sq. ft. shall require an <u>AUP <del>UP(PH)</del></u>			
UP(PH) – Use Permit, public hearing	**Change of Use of floor area over 5,000 sq. ft. shall require an AUP			
required	<del>UP(PH)</del>			
Prohibited – Use not permitted				

<u>Reasoning:</u> Analysis of district standards showed that existing regulations for change of use thresholds were consistent across Avenue Commercial districts and across Neighborhood Commercial districts (see Attachment 3 for details). Therefore the focus of this recommendation shifted to a helping small business owners by lowering the level of discretion from a UP(PH) to an AUP for commercial businesses moving into existing spaces. This change will shorten permitting timelines and reduce permit costs while still allowing interested parties to comment on applications and submit appeals.

**QUESTION FOR PLANNING COMMISSION:** Do the proposed draft amendments for Recommendation 3 reflect Planning Commission goals? If no, provide additional direction.

#### 4. <u>Reduce the Level of Discretion from a UPPH to an AUP when Establishing a "Use</u> <u>Deemed Compatible" in a Commercial District</u>

# Page 10 of 13

Public Hearing on Zoning Ordinance Amendments to Support Small Businesses Page 10 of 13

Existing Regulations: The Zoning Officer can approve an unlisted use for a commercial business if the use is deemed compatible with the purposes of the district. The C-N, C-E, C-NS, C-SA and C-SO (all Neighborhood Commercial districts) require a UP(PH) to initiate this process. In all other districts, an AUP is required.

#### Proposed Amendments:

- In Chapters 23E.40 (C-N), 23E.44 (C-E), 23E.48 (C-NS), 23E.52 (C-SA), and 23E.60 (C-SO) modify Section 23E.XX.030.B to reduce level of discretion. See red-lined excerpt from 23E.40.030.B as an example:
  - B. Any Use not listed that is compatible with the purposes of the C-N District shall be permitted subject to securing an Administrative Use Permit. Any use that is not compatible with the purposes of the C-N District shall be prohibited

<u>Reasoning:</u> This modification creates consistency across all commercial districts and reduces the permit process for business owners. All new uses will be subject to discretionary review and neighbor noticing. Uses must be determined to be compatible with the unique purposes of the district. Note that with an AUP, the Zoning Officer's decision would still be subject to appeal.

**QUESTION FOR PLANNING COMMISSION:** Do the proposed draft amendments for Recommendation 4 reflect Planning Commission goals? If no, provide additional direction.

#### 5. <u>Apply the Permitting Thresholds for Commercial Recreation Centers in the C-DMU to</u> <u>All Commercial Districts.</u>

<u>Current Regulations</u>: Commercial Recreation Centers (CRCs) currently require a UP(PH) in all commercial districts, except in the C-T and the C-DMU. CRCs are allowed in the C-T (all sizes) with an AUP and 300 foot noticing to neighbors. In the C-DMU, the following regulations apply, as shown in Table 3:

Size Threshold (square feet)	Permit Required			
under 5,000	ZC			
5,000 - 10,000	AUP			
over 10,000	UPPH			

#### Table 3: Permits Required for CRCs in the C-DMU

Proposed Amendments:

In Chapters 23E.36 (C-1), 23E-56 (C-T), and 23E.64 (C-W) – the Avenue Commercial districts -- modify Section 23E.XX.030.A (Uses Permitted Table/Commercial Recreation Row) to match C-DMU's regulations. See red-lined excerpt from 23E.40.030.B as an example:

Table 23E.36.030			
Use and Required Permits			
Use Classification Special Requirements (if any)			
Commercial Recreation Center UP(PH) Outdoor use requires UP(PH)			

# Page 11 of 13

Item 9 Planning Commission October 3, 2018

Public Hearing on Zoning Ordinance Amendments to Support Small Businesses Page 11 of 13

Table 23E.36.030		
Use and Required Permits		
Use	Classification	Special Requirements (if any)
<u>Under 5,000 s.f.</u>	ZC	
Between 5,00010,000 s.f.	AUP	
<u>Over 10,000 s.f.</u>	<u>UP(PH)</u>	

In Chapters 23E.40 (C-N), 23E.44 (C-E), 23E.48 (C-NS), 23E.52 (C-SA), and 23E.60 (C-SO) modify Section 23E.XX.030.A (Uses Permitted Table/Commercial Recreation Center Row) where ZC-AUP permitting threshold is 1,500 square feet and AUP-UP(PH) permitting threshold is 5,000 square feet. See red-lined excerpt from 23E.40.030.B as an example:

Table 23E.40.030		
Use and Required Permits		
Use	Classification	Special Requirements (if any)
Commercial Recreation Center	<del>UP(PH)</del>	Outdoor use requires UP(PH)
<u>Under 1,500 s.f.</u>	ZC	
Between 1,5005,000 s.f.	AUP	
<u>Over 5,000 s.f.</u>	<u>UP(PH)</u>	

<u>Reasoning:</u> Appling C-DMU's permitting thresholds to Avenue Commercial districts and a lower permit threshold to Neighborhood Commercial districts (note 5,000 square feet is used in the draft Zoning Ordinance amendments) achieves consistency across districts with similar purposes and simplifies the permitting process for business owners. CRCs traditionally have low profit-margins and are operated independently. Reducing the level of discretion will help these smaller businesses establish in Berkeley. CRCs bring energy and foot traffic to commercial districts. This recommendation provides equity for business applicants by creating more location options (i.e. less competition for retail space) and helping with to distribute CRCs throughout the City.

#### **QUESTION FOR PLANNING COMMISSION:**

*What AUP-UP(PH) threshold does the Planning Commission recommend for Neighborhood Commercial districts?* See the *Threshold* discussion in the Background section of this report for more information.

*Do the proposed draft amendments for Recommendation 5 reflect Planning Commission goals: If not, provide direction?* 

Public Hearing on Zoning Ordinance Amendments to Support Small Businesses Page 12 of 13

#### 6. <u>Allow the incidental service of beer and wine at food service establishments with a</u> <u>Zoning Certificate and conformance to performance standards.</u>

<u>Current Regulations</u>: Currently, beer and wine incidental to seated food service requires an AUP in all commercial districts. AUPs require conditions of approval that outline operating procedures and expectations.

#### Proposed Amendments:

In Chapters 23E.36 (C-1), 23E.40 (C-N), 23E.44 (C-E), 23E.48 (C-NS), 23E.52 (C-SA), 23E.56 (C-T), 23E.60 (C-SO), 23E.64 (C-W), and 23E.68 (C-DMU), modify Section 23E.XX.030.A (Uses Permitted Table) to lower the level of discretion from an AUP to a ZC for "Alcoholic Beverage Service of beer and wine incidental to seated food service." Exact language may differ, but see red-lined excerpt from 23E.40.030.A as an example:

Table 23E.40.030 Use and Required Permits				
Use Classification Special Requirements (if any)				
Alcoholic Beverage Service of beer and wine incidental to	AUP	For on-site consumption only		
seated food service at quick and full service restaurants ZC				

- In Chapters 23E.16 (Special Provisions) modify Section 23E.16.040.A (Alcoholic Beverages) to add performance standards to be applied with beer and wine service incidental to food service in Commercial districts. Full text of code is provided in Attachment 2. See red-lined excerpt from 23E.16.040.A to see how existing code has been modified to accommodate performance standards.
  - A. No alcoholic beverage sales or alcoholic beverage service may be commenced or increased in any way unless authorized by a Use Permit, except that:
    - In C-prefixed districts, quick-service or full service food service establishments with incidental beer and/or wine service for seated, onsite consumption may be authorized by a Zoning Certificate subject to the following ALCOHOLIC BEVERAGE SERVICE performance standards:

<< see Attachment 2 for performance standards >>

2. <u>In all other districts, food service establishments with incidental beer and/or wine service</u> <u>for seated, onsite consumption may be authorized by an Administrative Use Permit.</u>

<u>Reasoning</u>: Applications for beer and wine are non-controversial and rarely denied. The conditions that are applied to this activity have been proven overtime to effectively limit detriment and will be codified in Section 23E.16.040 (Alcoholic Beverages).

**QUESTION FOR PLANNING COMMISSION:** Do the proposed draft amendments for Recommendation 6 reflect Planning Commission goals? If no, provide additional direction.

#### **NEXT STEPS**

Staff recommends that the Planning Commission hold a Public Hearing, take public comment, and provide final direction on draft Zoning Ordinance amendments that support small businesses by way of a vote.

### Page 13 of 13

Public Hearing on Zoning Ordinance Amendments to Support Small Businesses Page 13 of 13

#### **ATTACHMENTS**

- 1. September 21, 2018 Public Hearing Notice
- 2. Draft Zoning Ordinance Amendments
- 3. July 18, 2018 Staff Report



# PLANNING COMMISSION

NOTICE OF PUBLIC HEARING

# Consider Zoning Ordinance Amendments that Support Small Businesses by Modifying Parking Requirements, Levels of Discretion, Permitting Size Thresholds and Food Service Categories in Berkeley's Commercial Districts

Berkeley Municipal Code (BMC) Chapters 23E.16, 23E.36, 23E.40, 23E.44, 23E.48, 23E.52, 23E.56, 23E.60, 23E.64, 23E.68, and 23E.98

The Planning Commission, of the City of Berkeley, will hold a public hearing on the above matter, pursuant to Zoning Ordinance Section 23A.20.30, on **Wednesday, October 3, 2018**, at the North Berkeley Senior Center, 1901 Hearst Ave. (at Martin Luther King, Jr. Way), Berkeley (wheelchair accessible). The meeting starts at 7:00 p.m.

**PROJECT DESCRIPTION:** The proposed amendments to Berkeley's Zoning Ordinance support small businesses by reducing parking requirements, levels of discretion, and permitting size thresholds for businesses in Commercial districts. Amendments also create a single food service category and provide performance standards for restaurants serving food or service beer and wine incidental to food service. Amendments recommended by Planning Commission respond to City Council's May 15, 2018, direction to make the zoning process for small businesses less complex and more efficient.

Full text of Zoning Ordinance Amendments can be found on the Planning Commission's homepage (<u>https://www.cityofberkeley.info/Clerk/Commissions/Commissions</u> Planning\_Commission\_Homepage.a <u>spx</u>). Changes to be considered apply only to Commercial districts and are summarized below:

- Remove incremental parking requirement associated with a change of use in existing commercial spaces. (BMC Sections 23E.28.130, 23E.36.030.A, 23E.36.080.B, 23E.40.030.A, 23E.40.080.B, 23E.48.030.A, 23E.48.080.B, 23E.52.030.A, 23E.52.080.B, 23E.60.030.A, 23E.60.080.B, 23E.64.030.A, 23E.64.080);
  - Condense three food service categories into one category. Consolidation requires reducing parking ratio from 1 space: 300 ft<sup>2</sup> to 1 space: 500 ft<sup>2</sup>, removing the Use Permit with Public Hearing (UP(PH)) process for certain restaurants in C-T and C-W; modifying permitting threshold-size for certain restaurants in C-W and C-DMU; and removing the 1,000 ft<sup>2</sup> sizelimit on certain restaurants in the C-E. (BMC Sections 23E.36.030.A, 23E.36.080.B, 23E.40.030.A, 23E.40.080.B, 23E.44.030.A, 23E.44.040.A, 23E.48.030.A, 23E.48.080.B, 23E.52.030.A. 23E.52.060.D.1. 23E.52.080.B, 23E.56.030.A, 23E.56.060.C. 23E.60.030.A, 23E.60.060.D.1, 23E.60.080.B, 23E.64.030.A, 23E.64.080.B, 23E.64.090.H, 23E.68.030. A, 23E.68.040.A.2, 23E.68.090.C, 23E.98.050);
- Reduce level of discretion associated with a change of use from UP(PH) to Administrative Use Permit (AUP) for certain uses. Changes apply to existing commercial spaces greater than 3,000 ft<sup>2</sup> in C-E, C-N, C-NS, C-SO and existing commercial spaces greater than 5,000 ft<sup>2</sup> in C-1 and C-SA. (BMC Sections 23E.36.030, 23E.40.030, 23E.44.030, 23E.48.030, 23E.52.030, 23E.60.030);

ZO AMENDMENTS THAT SUPPORT SMALL BUSINESSES Page 2 of 2

- Reduce the level of discretion from a UP(PH) to an AUP when establishing a "Use Deemed Compatible" in C-E, C-N, C-NS, C-SA, C-SO. (BMC Sections 23E.40.030.B, 23E.44.030.B, 23E.48.030.B, 23E.52.030.B, 23E.60.030.B);
- Reduce level of discretion for Commercial Recreation Centers from UP(PH) to AUP or Zoning Certificate (ZC) depending on size and location of business. (BMC Sections 23E.36.030.A, 23E.40.030.A, 23E.44.030.A, 23E.48.030.A, 23E.52.030.A, 23E.56.030.A, 23E.60.030.A, 23E.64.030.A); and
- Allow incidental service of beer and wine at Food Service Establishments with a ZC and conformance to performance standards. Codify performance standards for beer/wine and food service. (BMC Chapter 23E.16 and BMC Sections 23E.36.030.A, 23E.40.030.A, 23E.44.030.A, 23E.48.030.A, 23E.52.030.A, 23E.56.030.A, 23E.60.030.A, 23E.64.030.A, 23E.68.030.A).

**LOCATION:** Affected districts include: C-1, C-E, C-N, C-NS, C-SA, C-SO, C-T, C-W, and C-DMU. The zoning map is available online: <u>http://www.ci.berkeley.ca.us/uploadedFiles/IT/Level\_3</u>-<u>General/Zoning%20Map%2036x36%2020050120.pdf</u>

**ENVIRONMENTAL REVIEW STATUS:** The project is categorically exempt from the California Environmental Quality Act by Guidelines Section 15301 as a Class 1 project that pertains to the operation and permitting of existing facilities.

#### **PUBLIC COMMENT**

Comments may be made verbally at the public hearing and in writing before the hearing. Those wishing to speak at the hearing must submit a speaker card. Written comments concerning this project should be directed to:

Planning Commission Alene Pearson, Secretary Land Use Planning Division 1947 Center Street Berkeley, CA 94704 Fax: (510) 981-7489 E-mail: apearson@cityofberkeley.info

To assure distribution to Commission members prior to the meeting, **correspondence must be received by 12:00 noon, eight (8) days before the meeting date.** Fifteen (15) copies must be submitted of any correspondence that requires color printing or pages larger than 8.5x11 inches.

#### COMMUNICATION ACCESS

To request a meeting agenda in large print, Braille, or on audiocassette, or to request a sign language interpreter for the meeting, call (510) 981-7410 (voice), or 981-6903 (TDD). Notice of at least five (5) business days will ensure availability.

#### FURTHER INFORMATION

Questions should be directed to **Alene Pearson**, at (510) 981-7489, or **apearson@cityofberkeley.info**. Past and future agendas are also available on the Internet at: <a href="https://www.cityofberkeley.info/Clerk/Commissions/Commissions">https://www.cityofberkeley.info/Clerk/Commissions/Commissions</a> Planning\_Commission\_Homepag e.aspx

	DRAFT ZONING ORDINANCE AMENDMENTS TO SUPPORT SMALL BUSINESSES
1	
2	23E. 16.040 Alcoholic Beverages
3	
4	A. No alcoholic beverage sales or alcoholic beverage service may be commenced or increased in any
5	way unless authorized by a Use Permit, except that:
6	1. In C-prefixed districts, quick-service or full service food service establishments with incidental
7	beer and/or wine service <u>for seated, onsite consumption may</u> be authorized by <u>a Zoning</u>
8	Certificate subject to the following ALCOHOLIC BEVERAGE SERVICE performance
9	standards:
10	
11	a. <u>Licensing</u>
12	1) The food service establishment shall comply with all applicable regulations of the
13	California Department of Alcoholic Beverage Control; and
14	2) Any operator of the licensed establishment shall not have had a prior licensed
15 16	establishment that was the subject of verified complaints or violations regarding
16 17	alcohol, public safety or nuisance statutes or regulations prior to issuance or
18	transfer of a business license at this location.
19	b. <u>Service</u>
20	3) Beer and wine beverage service shall be "incidental" to the primary food service
21	use, as defined in Berkeley Municipal Code (BMC) Zoning Ordinance Section
22	23F.04.010 Definitions;
23	4) Beer and wine service incidental to seated food service shall only be allowed at a
24	"bona fide eating place" making "actual and substantial sales of meals," as
25	determined and required by the California Department of Alcohol Beverage
26	Control (ABC);
27 28	5) The sale of beer and wine for off-site consumption is prohibited;
20 29	6) Employees shall not serve beer or wine to patrons who appear to be inebriated
30	or otherwise unable to behave in an orderly manner upon consuming alcohol;
31	and 7) All beer and wine served to patrons must be served in durable restaurant
32	tableware. No beer or wine may be distributed in its original bottle or can, or in
33	any other potentially disposable container.
34	
35	c. <u>Operations</u>
36	1) The food service establishment must operate at least five days a week;
37	2) The service of beer and wine shall be limited to the restaurant's hours of
38	operation;
39 40	3) At no time shall the operator rent the restaurant space to a third-party promoter;
40	4) The owner or operator of the establishment shall take reasonable measures to
41 42	prevent disturbances by patrons in the immediate vicinity. Such measures shall
42 43	include:
75	<ul> <li>Signs reminding patrons of nearby residences and requests not to congregate or loiter near such residences nor operate vehicles in a noisy manner on</li> </ul>
	<u>residential streets.</u>

Page **1** of **105** 

44		Surveillance to public areas near the establishment, keep such areas free of
45		trash and litter, provide lighting, and otherwise attempt to prevent conduct
46		that might disturb the peace and quiet of residences in the vicinity.
47		5) The operator shall assume reasonable responsibility for ensuring that patrons do
48		not block the entrance or interfere with pedestrian activity on the adjacent public
49		sidewalk; and
50		6) The applicant shall establish cash handling procedures to reduce the likelihood of
51		robberies and theft.
52		
53	d.	Advertising
54		1) There shall be no exterior advertising or sign of any kind or type, including
55		advertising directed to the exterior from within, promoting or indicating the
56		availability of alcoholic beverages. Interior displays of alcoholic beverages or signs
57		which are clearly visible to the exterior shall constitute a violation of this code;
58		and
59		2) <u>Neither alcohol-dispensing facilities nor sign(s) advertising alcoholic beverages</u>
60		shall be visible from the public right-of-way.
61		
62	e.	Training
63		1) <u>Crime Prevention through Environmental Design (CPTED) survey shall be</u>
64 65		completed prior to commencing alcohol service; and
65 66		2) All employees selling and/or serving beer and wine, or directly supervising such
66 67		sales and/or service, shall comply with BMC 9.84.030 (Responsible Beverage
67 68		Service Training) and complete the Licensee Education on Alcohol and Drugs
69		(LEAD) program, or another equivalent program offered or certified by the California Department of Alcoholic Beverage Control within 90 days of
70		employment at the establishment. Employees who have completed the course
71		within the last twelve (12) months shall be exempt from this requirement.
72		
12		
73	2. <u>In</u>	Il other districts, food service establishments with incidental beer and/or wine service for
74	sea	ted, onsite consumption may be authorized by an Administrative Use Permit.
75		
76	23E.28.130 Park	ng Requirements for Change of Use and Expansions of Buildings in C,
77	M, MM, MU and	
//		
78	A. No change of u	se shall be required to meet the off-street parking requirements of either the district or this
79	chapter unless 1) th	e structure has been expanded to include new floor are or 2) in the M, MM, MU and R-SMU
80	Districts, the use is	hanged to one with a higher numerical parking standard than the district minimum. When
81	the new use has the	same or a lower numerical parking standard than the previous use, the new use shall not
82	be required to meet	he off-street parking requirements of the district and this chapter.
83	B. No new floor ar	ea shall be created through building expansions, unless it satisfies the parking
84	requirements of the	listrict and this chapter. However, the Zoning Officer may modify the parking requirements

Page **2** of **105** 

85

#### DRAFT ZONING ORDINANCE AMENDMENTS TO SUPPORT SMALL BUSINESSES

for new floor area for expansions of existing buildings with an Administrative Use Permit, subject to the findings

86	in Section <u>23E.28.140</u> or <u>23E.28.145</u> .
87	C. In the M, MM, MU and R-SMU districts, Ffor a change of use of existing floor area where the new use has
88	a higher numerical parking standard than the existing use as listed in the district provisions, the following
89	applies :
90	1. The new use must provide the incremental difference between the two numerical parking standards,
91	which must meet all other parking requirements.
92	2. A higher numerical parking standard may be reduced to the district minimum and other parking
93	requirements may be modified with an Administrative Use Permit, subject to the findings in
94	Section 23E.28.140 or 23E.28.145. If the new use requires a Use Permit, the Zoning Adjustments Board
95	shall approve, deny or modify the request, subject to the findings in Section 23E.28.140 or 23E.28.145. If
96	the numerical parking reduction is approved, no additional off-street parking is required. (Ord. 7210-NS
97	§ 17, 2011: Ord. 7167-NS § 1, 2011: Ord. 6856-NS § 6 (part), 2005)
98	

# 99 **C-1**

#### 100 23E.36.030 Uses Permitted

- 101 A. The following table sets forth the permits required for each listed item. Each use or structure shall be
- 102 subject to either a Zoning Certificate (ZC), an Administrative Use Permit (AUP), a Use Permit approved after a
- 103 public hearing (UP(PH)) or is prohibited.

Table 23E.36.030		
	Use	and Required Permits
Use	Classification	Special Requirements (if any)
Retail Sales		
All Retail Sales Uses, except those listed below	ZC*	As defined in Sub-title F, except otherwise listed (does not include Video Rental Stores)
Alcoholic Beverage Retail Sales including Liquor Stores and Wine Shops	UP(PH)	Includes sale for off-site consumption at restaurants Prohibited within the University Avenue Strategic Plan Overlay (unless in conjunction with a restaurant or general food product store)
Department Stores	ZC*	
Firearm/Munitions Businesses	UP(PH)	Prohibited on any property devoted to residential use
Pawn Shops, including Auction Houses	UP(PH)	Prohibited within the University Avenue Strategic Plan Overlay
Pet Stores, including Sales and Grooming of Animals (but not Boarding)	UP(PH)	
Smoke Shops	UP(PH)	Prohibited if within 1,400 feet of a school or public park
Personal and Household Services		
All Personal and Household Services, except those listed below	ZC*	As defined in Sub-title F, except those otherwise listed (does not include Massage)

		Table 23E.36.030
	Use	and Required Permits
Use	Classification	Special Requirements (if any)
Laundromats	AUP**	
Veterinary Clinics, including Pet Hospitals	UP(PH)	
Offices		
Financial Services, Retail (Banks)	AUP**	
Insurance Agents, Title Companies, Real Estate Agents, Travel Agents	ZC*	
Medical Practitioners, including Holistic Health and Mental Health Practitioners	ZC*	Subject to parking requirements; see Table <u>23E.36.080</u>
Non-Chartered Financial	UP(PH)	Subject to additional requirements; see Table <u>23E.36.080</u>
Other Professionals, and Government, Institutions, Utilities	ZC*	
Food and Alcohol Service, Lodging, Entertainment, and Assembly Uses		
Adult-oriented Businesses	UP(PH)	Subject to additional requirements; see Section 23E.16.030
Alcoholic Beverage Service of beer and wine incidental to <u>seated</u> food service <del>at quick</del> and full service restaurants	AUP ZC	For on-site consumption only

Table 23E.36.030			
	Use and Required Permits		
Use	Classification	Special Requirements (if any)	
Alcoholic Beverage Service, including Bars, Cocktail Lounges, and Taverns	UP(PH)	Includes service of distilled spirits incidental to food service	
Amusement Device Arcades	UP(PH)	Subject to additional requirements; see Section 23E.16.050	
Commercial Recreation Center <u>Under 5,000 s.f.</u> <u>Between 5,00010,000 s.f.</u> <u>Over 10,000 s.f.</u>	<del>up(ph)</del> <u>ZC</u> <u>AUP</u> <u>UP(ph)</u>	Outdoor use requires UP(PH)	
Dance, Exercise, Martial Arts and Music Studios	ZC*		
Entertainment Establishments, including Nightclubs	UP(PH)		
Food Service Establishments			
Carry Out Food Service Stores	AUP**	Food service establishments that exclusively sell food for offsite	
Under 1,500 s.f. <u>Over 1,500 s.f.</u>	ZC <u>AUP**</u>	consumption are Pprohibited at any location on University Avenue between Oxford Street and Martin Luther King Jr. Way until a Downtown Retail Plan is adopted by the City Council	
Quick Service Restaurants	AUP**	Subject to parking requirements; see Section 23E.36.080	
<del>Under 1,500 s.f.</del>	ZC		
Full Service Restaurants Under 1,500 s.f.	AUP** ZC	Subject to parking requirements; see Section <u>23E.36.080</u>	
Group Class Instruction for Business, Vocational or Other Purposes	ZC*		

Page **6** of **105** 

		Table 23E.36.030		
	Use and Required Permits			
Use	Classification	Special Requirements (if any)		
Gyms and Health Clubs	AUP**			
Under 7,500 s.f.	ZC*			
Hotels, Tourist, including Inns, Bed and Breakfasts and Hostels	UP(PH)	Subject to parking requirements; see Section <u>23E.36.080</u>		
Motels, Tourist	UP(PH)	Subject to parking requirements; see Section 23E.36.080		
Theaters, including Motion Pictures and Stage Performance	UP(PH)			
Automobile and Other Vehicle	Oriented Uses			
Automobile Parts Stores	ZC*	Excluding service of auto parts. Prohibited within the University Avenue Strategic Plan Overlay		
Automobile Repair and Service, including Parts Service	AUP**	Prohibited within the University Avenue Strategic Plan Overlay		
Automobile Sales and Rentals	AUP**	Prohibited within the University Avenue Strategic Plan Overlay		
Automobile Washes, Mechanical or Self-Service	UP(PH)	Prohibited within the University Avenue Strategic Plan Overlay		
Automobile Wrecking Establishments	Prohibited			
Gasoline/Automobile Fuel Stations	UP(PH)			
Motorcycle Stores, including Sales and/or Service	UP(PH)	Prohibited within University Avenue Strategic Plan Overlay		

#### DRAFT ZONING ORDINANCE AMENDMENTS TO SUPPORT SMALL BUSINESSES

Table 23E.36.030		
Use and Required Permits		
Use	Classification	Special Requirements (if any)
Recreational Vehicle and Trailers Sales and Rental, including Boats	AUP**	Prohibited within University Avenue Strategic Plan Overlay
Tire Sales/Service Stores	UP(PH)	Prohibited within University Avenue Strategic Plan Overlay
Parking, Outdoor and Exterior Se	ervice Window L	Jses
Automatic Teller Machines	AUP	Exterior and when part of a Retail Financial Service
Drive-in Uses	UP(PH)	Providing service to customers in their cars. See definition in Sub- title F. Prohibited within University Avenue Strategic Plan Overlay
Activities or Storage outside of a building		
Not abutting R-District	AUP	
When abutting R-District	UP(PH)	
Parking Lots		
Five or fewer Off-street Parking Spaces	ZC	
More than five Off-street Parking Spaces	UP(PH)	
Recycling Redemption Centers	AUP	
Outdoor Cafe Seating When seating not abutting R- District	zc	Quick and Full-Service Restaurants only
When seating abutting R- District	AUP	

Page **8** of **105** 

Г

٦

#### DRAFT ZONING ORDINANCE AMENDMENTS TO SUPPORT SMALL BUSINESSES

Table 23E.36.030						
Use and Required Permits						
Use	Classification	Special Requirements (if any)				
Combination Commercial/Residential Uses						
Live/Work Units						
Not requiring a UP under Chapter <u>23E.20</u>	ZC					
Requiring a UP under Chapter <u>23E.20</u>	UP(PH)					
Mixed Use Developments (Residential/Commercial)	UP(PH)	Subject to Sections <u>23E.36.070</u> .D and <u>23E.36.080</u> .E. Within the University Avenue Strategic Plan Overlay areas, the following uses are not allowed on the ground floor of a Mixed Use building unless a Use Permit is issued pursuant to Sections <u>23E.36.090</u> .A and B: residential units and uses (other than parking) which serve the residential uses, e.g., leasing and management of the building				
Uses Incidental to a Permitted Us	se					
Amusement Devices (up to three)	AUP					
Food or Beverage for Immediate Consumption	ZC					
Live Entertainment						
Unamplified	ZC					
Amplified	AUP					
Manufacturing Uses	AUP					
Storage of Goods (over 25% of gross floor area)	AUP					
Wholesale Activities	AUP					

Page **9** of **105** 

Г

٦

#### DRAFT ZONING ORDINANCE AMENDMENTS TO SUPPORT SMALL BUSINESSES

Table 23E.36.030					
Use and Required Permits					
Use	Classification	Special Requirements (if any)			
Uses Permitted in Residential Districts					
Accessory Dwelling Unit in compliance with Section 23C.24.050	zc				
Accessory Dwelling Unit that does not comply with requirements under Section 23C.24.050	AUP	Subject to making applicable findings in Section 23C.24.070			
Accessory Uses and Structures	Per R-3 District	See Table <u>23D.36.030</u>			
Accessory Buildings and Structures with Urban Agriculture	ZC	23C.26, 23D.08.010, 23D.08.020, 23D.08.050, and 23D.08.060			
Short-Term Rental	ZC	Subject to requirements of Chapter 23C.22			
Child Care Centers	UP(PH)				
Clubs, Lodges	UP(PH)				
Community Centers	UP(PH)				
Dwelling Units, subject to R-3 Standards	UP(PH)	Standards may be modified under Section <u>23E.36.070</u> .E. Residential-only projects are prohibited within the University Avenue Node Overlay areas, and permitted within University Avenue Overlay Mixed Use areas			
Group Living Accommodations subject to R-3 Standards	UP(PH)	Standards may be modified under Section <u>23E.36.070</u> .E			
Hospitals	UP(PH)	Subject to parking requirements; see Section 23E.36.080			

		Table 23E.36.030			
Use and Required Permits					
Use	Classification	Special Requirements (if any)			
Hotels, Residential, including Single Room Occupancy (SRO) Hotels	UP(PH)				
Libraries	UP(PH)	Subject to parking requirements; see Section 23E.36.080			
Nursing Homes	UP(PH)	Subject to parking requirements; see Section 23E.36.080			
Parks and Playgrounds	ZC				
Public Safety and Emergency Services	UP(PH)				
Religious Assembly Uses	UP(PH)				
Schools, Public or Private	UP(PH)				
Senior Congregate Housing		Changes of use from an existing dwelling unit			
Six or fewer people	ZC				
Seven or more persons	AUP				
New Construction	UP(PH)				
Miscellaneous Uses					
Automatic Teller Machines	UP(PH)	When not a part of a Retail Financial Service			
Cafeteria, Employee or Residential	UP(PH)				
Cemeteries, Crematories, Mausoleums	Prohibited				
Columbaria	AUP	Allowed with a ZC if incidental to a Community and Institutional Use, limited to 400 niches, no more than 5% of the subject property area, and located within the main building			

		Table 23E.36.030			
Use and Required Permits					
Use	Classification	Special Requirements (if any)			
Circus or Carnival	UP(PH)				
Commercial Excavation	UP(PH)	Including earth, gravel, minerals, or other building materials including drilling for, or removal of, oil or natural gas			
Dry Cleaning and Laundry Plants	UP(PH)				
Emergency Shelter		See Chapter <u>23C.10</u> .			
Up to 25 beds	ZC				
More than 25 beds	UP(PH)				
Kennels or Pet Boarding	Prohibited				
Laboratories, Testing	AUP**				
Mortuaries	UP(PH)				
Public Utility Substations, Tanks	UP(PH)				
Radio, Television, or Audio/Sound Recording and/or Broadcast Studios	UP(PH)				
Warehouses or Storage including Mini-storage Warehouses	UP(PH)	Prohibited within the University Avenue Strategic Plan Overlay			
Wireless Telecommunications Facilities					
Microcell Facilities, Modifications to Existing Sites, and Additions to Existing Sites When the Site	AUP	Subject to the requirements of Section <u>23C.17.100</u>			

Page **12** of **105** 

Table 23E.36.030		
	Use	and Required Permits
Use	Classification	Special Requirements (if any)
Is Not Adjacent to a Residential District		
All Other Telecommunication Facilities	UP(PH)	Subject to the requirements and findings of Section 23C.17.100
Urban Agriculture		<u>23C.26</u>
Low-Impact Urban Agriculture (LIUA)	ZC	
High-Impact Urban Agriculture (HIUA)	AUP	
Legend:		
ZC – Zoning Certificate	*Change of Use of floor area between 3,000 and 5,000 sq. ft. shall require an	
AUP – Administrative Use	<del>AUP;</del> over <u>3,000 5,000</u> sq. ft. shall require an <u>AUP <del>UP(PH)</del></u>	
Permit UP(PH) – Use Permit, public	**Change of Us	se of floor area over 5,000 sq. ft. shall require an AUP <del>UP(PH)</del>
hearing required Prohibited – Use not permitted		

104

# 105 23E.36.080 Parking -- Number of Spaces

106 B. The district minimum standard parking requirement for commercial floor area is two spaces per 1,000

107 square feet of gross floor area. Uses listed in Table <u>23E.36.080</u> shall meet the requirements listed or the district

108 minimum, whichever is more restrictive, for newly constructed floor area-or changes of use.

Page **13** of **105** 

Table 23E.36.080 Parking Required			
Hospitals	One per each four beds plus one per each three employees		
Hotels	One per each three guest/sleeping rooms or suites plus one per each three employees		
Libraries	One per 500 sq. ft. of floor area that is publicly accessible		
Medical Practitioner Offices	One per 300 sq. ft. of floor area		
Motels	One per each guest/sleeping room plus one space for owner or manager*		
Quick or Full Service Restaurants	One per 3/500 sq. ft. of floor area		
Residential Uses, Nursing Homes	Refer to R-3 Standards, Section 23D.36.080		
*Required parking shall be on same	lot as building it serves.		

109 110

# 111 **C-N**

## 112 23E.40.030 Uses Permitted

- A. The following table sets forth the permits required for each listed item. Each use or structure shall be
- 114 subject to either a Zoning Certificate (ZC), an Administrative Use Permit (AUP), a Use Permit approved after a
- 115 public hearing (UP(PH)) or is prohibited.

		Table 23E.40.030	
Use and Required Permits			
Use	Classification	Special Requirements (if any)	
Retail Sales	Retail Sales		
All Retail Sales Uses, except those listed below	ZC*	As defined in Sub-title F, except otherwise listed. (Does not include Video Rental Stores)	
Alcoholic Beverage Retail Sales including liquor stores and wine shops	UP(PH)	Includes sale for off-site consumption at restaurants	
Department Stores Over 3,000 s.f.	AUP Prohibited		
Drugstores	ZC*	A new or expanded Drugstore is prohibited if it is over 5000 square feet in Gross Floor Area, and within 1000 feet of any property containing an existing Drugstore, as measured by a straight line from the nearest point of the property line of the parcel on which the Drugstore is proposed to the nearest point of the property line of the parcel on which the nearest Drugstore is located.	
Firearm/Munitions Businesses	UP(PH)	Prohibited on any property devoted to residential use	
Pawn Shops, including Auction Houses	Prohibited		

Page **15** of **105** 

## DRAFT ZONING ORDINANCE AMENDMENTS TO SUPPORT SMALL BUSINESSES

Table 23E.40.030			
Use and Required Permits			
Use	Classification	Special Requirements (if any)	
Pet Stores, including Sales and Grooming of Animals (but not Boarding)	UP(PH)		
Smoke Shops	UP(PH)	Prohibited if within 1,400 feet of a school or public park	
Personal and Household Service	s		
All Personal and Household Services, except those listed below	ZC*	As defined in Sub-title F, except those otherwise listed (does not include Massage)	
Laundromats	UP(PH)		
Veterinary Clinics, including Pet Hospitals	UP(PH)		
Offices			
Financial Services, Retail (Banks)	UP(PH)		
Insurance Agents, Title Companies, Real Estate Agents, Travel Agents	ZC*	When located on the ground floor adjacent to a street frontage, storefront windows required to include a window display or to be transparent and provide pedestrian viewing a minimum of 10 feet into the storefront area	
Non-Chartered Financial Institutions	Prohibited		
Medical Practitioners including Holistic Health and Mental Health Practitioners	AUP**	Subject to additional parking requirements under Section 23E.40.080.B	

Page **16** of **105** 

## DRAFT ZONING ORDINANCE AMENDMENTS TO SUPPORT SMALL BUSINESSES

		Table 23E.40.030	
Use and Required Permits			
Use		Special Requirements (if any)	
Other Professionals and Government, Institutions, Utilities	AUP**	When located on the ground floor adjacent to a street frontage, storefront windows required to include a window display or to be transparent and provide pedestrian viewing a minimum of 10 feet into the storefront area	
Food and Alcohol Service, Lodgi	ng, Entertainme	nt and Assembly Uses	
Adult-oriented Businesses	Prohibited		
Alcoholic Beverage Service of beer and wine incidental to <u>seated</u> food service <del>at quick</del> and full service restaurants	AUP ZC	For on-site consumption only	
Alcoholic Beverage Service, including Bars, Cocktail Lounges and Taverns	UP(PH)	Includes service of distilled spirits incidental to food service	
Amusement Device Arcades	Prohibited		
Commercial Recreation Center <u>Under 1,500 s.f.</u> <u>Between 1,5005,000 s.f.</u> <u>Over 5,000 s.f.</u>	UP(PH) ZC <u>AUP</u> <u>UP(PH)</u>	Outdoor use requires UP(PH)	
Dance, Exercise, Martial Arts and Music Studios	ZC*		
Entertainment Establishments	UP(PH)	Includes Nightclubs	

Page **17** of **105** 

٦

# DRAFT ZONING ORDINANCE AMENDMENTS TO SUPPORT SMALL BUSINESSES

Table 23E.40.030			
Use and Required Permits			
Use	Classification	Special Requirements (if any)	
Food Service Establishments			
Carry Out Food Service Stores	AUP**		
Under 1,000 s.f.	ZC		
<u>Over 1,000 s.f.</u>	<u>AUP**</u>		
Quick Service Restaurants	AUP**	Subject to additional parking requirements under	
<del>Under 1,000 s.f.</del>	ZC	Section <u>23E.40.080</u> .B	
Full Service Restaurants	AUP**		
Under 1,000 s.f.	ZC		
Group Class Instruction for	AUP**		
Business, Vocational or Other			
Purposes			
Gyms and Health Clubs	ZC*		
Hotels, Tourist	UP(PH)	Includes Inns, Bed and Breakfasts and Hostels	
Motels, Tourist	Prohibited		
Theaters	UP(PH)	Includes Motion Pictures and Stage Performance	
Automobile and Other Vehicle O	riented Uses		
Automobile Parts Stores	ZC*	Excluding service of auto parts	
Automobile Repair and Service	Prohibited	Includes Parts Service	
Automobile Sales and Rentals	Prohibited		
Automobile Washes,	Prohibited		
Mechanical or Self-Service			

		Table 23E.40.030	
Use and Required Permits			
Use	Classification	Special Requirements (if any)	
Automobile Wrecking Establishments	Prohibited		
Gasoline/Automobile Fuel Stations	UP(PH)		
Motorcycle Stores	Prohibited	Includes Sales and/or Service	
Recreational Vehicle and Trailers Sales and Rental	Prohibited	Includes Boats	
Tire Sales/Service Stores	Prohibited	leas	
Activities or Storage Outside of a building Not abutting R-District	AUP		
When abutting R-District	UP(PH)		
Automatic Teller Machines	UP(PH)	Exterior and when part of a Retail Financial Service	
Drive-in Uses	Prohibited	Providing service to customers in their cars. See definition in Sub- title F	
Parking Lots	UP(PH)		
Recycling Redemption Centers	AUP		
Outdoor Cafe Seating When seating not abutting R- District	ZC	Quick and Full Service Restaurants only	
When seating abutting R- District	AUP		

Table 23E.40.030		
Use and Required Permits		
Use	Classification	Special Requirements (if any)
Combination Commercial/Reside	ential Uses	r
Live/Work Units		
Not requiring a UP under Chapter 23E.20	zc	
Requiring a UP under Chapter <u>23E.20</u>	UP(PH)	
Mixed Use Developments (Residential/Commercial)	UP(PH)	Subject to the standards under Section <u>23E.40.070</u> .D
Uses Incidental to a Permitted U	se	
Amusement Devices (up to three)	UP(PH)	
Food or Beverage for Immediate Consumption	AUP	
Live Entertainment		
Unamplified	ZC	
Amplified	UP(PH)	
Manufacturing Uses	UP(PH)	
Storage of Goods (over 25% of gross floor area)	AUP	
Wholesale Activities	UP(PH)	
Uses Permitted in Residential Districts		

Page **20** of **105** 

٦

# DRAFT ZONING ORDINANCE AMENDMENTS TO SUPPORT SMALL BUSINESSES

Table 23E.40.030		
Use and Required Permits		
Use	Classification	Special Requirements (if any)
Accessory Dwelling Unit in compliance with Section <u>23C.24.050</u>	ZC	
Accessory Dwelling Unit that does not comply with requirements under Section <u>23C.24.050</u>	AUP	Subject to making applicable findings in Section 23C.24.070
Accessory Uses and Structures	Per R-3 District	See Table <u>23D.36.030</u>
Accessory Buildings and Structures with Urban Agricultures	ZC	23C.26, 23D.08.010, 23D.08.020, 23D.08.050, and 23D.08.060
Child Care Centers	UP(PH)	
Clubs, Lodges	UP(PH)	
Community Centers	UP(PH)	
Dwelling Units, subject to R-3 Standards	UP(PH)	Standards may be modified under Section <u>23E.40.070</u> .E
Group Living Accommodations subject to R-3 Standards	UP(PH)	Standards may be modified under Section <u>23E.40.070</u> .E
Hospitals	Prohibited	
Hotels, Residential, including Single Room Occupancy (SRO) Hotels	UP(PH)	
Libraries	UP(PH)	Subject to parking requirements; see Section <u>23E.40.080</u> .B

		Table 23E.40.030	
Use and Required Permits			
Use	Classification	Special Requirements (if any)	
Nursing Homes	UP(PH)	Subject to parking requirements; see Section <u>23E.40.080</u> .B	
Parks and Playgrounds	ZC		
Public Safety and Emergency Services	UP(PH)		
Religious Assembly Uses	UP(PH)		
Schools, Public or Private	UP(PH)		
Senior Congregate Housing		Changes of use from an existing dwelling unit	
Six or fewer persons	ZC		
Seven or more persons	AUP		
New Construction	UP(PH)		
Miscellaneous Uses			
Automatic Teller Machines	UP(PH)	When not a part of a Retail Financial Service	
Cafeteria, Employee or Residential	UP(PH)		
Cemeteries, Crematories, Mausoleums	Prohibited		
Columbaria	AUP	Allowed with a ZC if incidental to a Community and Institutional Use, limited to 400 niches, no more than 5% of the subject property area, and located within the main building	
Circus or Carnival	UP(PH)		
Commercial Excavation	UP(PH)	Including earth, gravel, minerals, or other building materials including drilling for, or removal of, oil or natural gas	

Page **22** of **105** 

Table 23E.40.030			
Use and Required Permits			
Use	Classification	Special Requirements (if any)	
Dry Cleaning and Laundry Plants	Prohibited		
Kennels or Pet Boarding	Prohibited		
Laboratories, Testing	Prohibited		
Mortuaries	Prohibited		
Public Utility Substations, Tanks	UP(PH)		
Radio, Television or Audio/Sound Recording and/or Broadcast Studios	UP(PH)		
Warehouses or Storage including Mini-storage Warehouses	Prohibited		
Wireless Telecommunications Facilities			
Microcell Facilities, Modifications to Existing Sites, and Additions to Existing Sites When the Site Is Not Adjacent to a Residential District	AUP	Subject to the requirements of Section 23C.17.100	
All Other Telecommunication Facilities	UP(PH)	Subject to the requirements of Section 23C.17.100	
Urban Agriculture		<u>23C.26</u>	

Page **23** of **105** 

Table 23E.40.030			
	Use and Required Permits		
Use	Classification	Special Requirements (if any)	
Low-Impact Urban	ZC		
Agriculture (LIUA)			
High-Impact Urban	AUP		
Agriculture (HIUA)			
Legend:			
ZC – Zoning Certificate	*Change of Us	e of floor area <del>between 2,000 and 3,000 sq. ft. shall require an</del>	
AUP – Administrative Use	AUP; over 2,00	<u>)0</u>	
Permit	**Change of Use of floor area over 3,000 sq. ft. shall require an <u>AUP UP(PH)</u>		
UP(PH) – Use Permit, public			
hearing required			
Prohibited – Use not permitted			

B. Any Use not listed that is compatible with the purposes of the C-N District shall be permitted subject to

117 securing an Administrative Use Permit. Any use that is not compatible with the purposes of the C-N District

shall be prohibited

Г

#### 119 23E.40.080 Parking -- Number of Spaces

- 120 B. The district minimum standard parking requirement for commercial floor area is two spaces per 1,000
- 121 square feet of gross floor area. Uses listed in Table <u>23E.40.080</u> shall meet the requirements listed or the district
- 122 minimum, whichever is more restrictive, for newly constructed floor area or changes of use.

	Table 23E.40.080
	Parking Required
Use	Number of spaces
Hospitals	One per each four beds plus one per each three employees

Table 23E.40.080 Parking Required		
Use	Number of spaces	
Libraries	One per 500 sq. ft. of floor area that is publicly accessible	
Medical Practitioner Offices	One per 300 sq. ft. of floor area	
Quick or Full Service Restaurants	<del>One per 300 sq. ft. of floor area</del>	
Residential Uses, Nursing Homes	Refer to R-3 Standards, Section 23D.36.080	

123

Page **25** of **105** 

# 124 **C-E**

## 125 23E.44.030 Uses Permitted

- 126 A. The following table sets forth the permits required for each listed item. Each use or structure shall be
- 127 subject to either a Zoning Certificate (ZC), an Administrative Use Permit (AUP), a Use Permit approved after a
- 128 public hearing (UP(PH)) or is prohibited.

		Table 23E.44.030	
	Use	and Required Permits	
Use	Classification	Special Requirements (if any)	
Retail Sales			
All Retail Sales Uses, except	ZC*	As defined in Sub-title F, except otherwise listed (does not include	
those listed below		Video Rental Stores).	
Alcoholic Beverage Retail	UP(PH)	Includes sale for off-site consumption at restaurants	
Sales, including liquor stores			
and wine shops			
Department Stores	ZC*		
Over 3,000 s.f.	Prohibited		
Drugstores	ZC*	A new or expanded Drugstore is prohibited if it is over 5000	
		square feet in Gross Floor Area, and within 1000 feet of any	
		property containing an existing Drugstore, as measured by a	
		straight line from the nearest point of the property line of the	
		parcel on which the Drugstore is proposed to the nearest point of	
		the property line of the parcel on which the nearest Drugstore is	
		located.	
Firearm/Munitions Businesses	UP(PH)	Prohibited on any property devoted to residential use	
Pawn Shops, including Auction	Prohibited		
Houses			

Page **26** of **105** 

		Table 23E.44.030
		and Required Permits
Use	Classification	Special Requirements (if any)
Pet Stores, including Sales and Grooming of Animals	UP(PH)	Does not include boarding of animals
Smoke Shops	UP(PH)	Prohibited if within 1,400 feet of a school or public park
Personal and Household Service	S	
All Personal/Household Services, except those listed below	ZC*	As defined in Sub-title F, except those otherwise listed (does not include Massage).
Laundromats	UP(PH)	
Veterinary Clinics, including Pet Hospitals	UP(PH)	
Video Tape/Disk Rental Stores	AUP**	
Offices		
Financial Services, Retail (Banks)	UP(PH)	
Insurance Agents, Title Companies, Real Estate Agents, Travel Agents	ZC*	When located on the ground floor adjacent to a street frontage, storefront windows required to include a window display or to be transparent and provide pedestrian viewing a minimum of 10 feet into the storefront area
Medical Practitioners	Prohibited	Including Holistic Health and Mental Health Practitioners
Non-Chartered Financial Institutions	Prohibited	
Other Professionals and Government, Institutions, Utilities	AUP**	When located on the ground floor adjacent to a street frontage, storefront windows required to include a window display or to be

Page **27** of **105** 

		Table 23E.44.030	
Use and Required Permits			
Use	Classification	Special Requirements (if any)	
		transparent and provide pedestrian viewing a minimum of 10 feet into the storefront area	
Food and Alcohol Service, Lodgi	ing, Entertainme	nt and Assembly Uses	
Adult-oriented Businesses	Prohibited		
Alcoholic Beverage Service	UP(PH)	Service of alcoholic beverages allowed only as incidental to food service in Food Service Establishments	
Alcoholic Beverage Service of beer and wine incidental to <u>seated</u> food service <del>at quick</del> and full service restaurants	AUP ZC	For on-site consumption only	
Amusement Device Arcades	Prohibited		
Commercial Recreation Center <u>Under 1,500 s.f.</u> <u>Between 1,5005,000 s.f.</u> <u>Over 5,000 s.f.</u>	UP(PH) ZC <u>AUP</u> <u>UP(PH)</u>	Outdoor use requires UP(PH)	
Dance, Exercise, Martial Arts and Music Studios	AUP**		
Entertainment Establishments, including Nightclubs	Prohibited		
Food Service Establishments <del>:</del> Carry Out Food Service Stores	AUP**		
Quick Service Restaurants	AUP**		
Full Service Restaurants	AUP**		

Page **28** of **105** 

Table 23E.44.030			
	Use and Required Permits		
Use	Classification	Special Requirements (if any)	
Group Class Instruction for Business, Vocational or Other Purposes	AUP**		
Gyms and Health Clubs	AUP**		
Hotels, Tourist, including Inns, Bed and Breakfasts and Hostels	UP(PH)		
Motels, Tourist	Prohibited		
Theaters	UP(PH)	Including Motion Pictures and Stage Performance	
Automobile and Other Vehicle O	riented Uses		
Automobile Parts Stores	ZC*	Excluding service of auto parts	
Automobile Repair and Service, including Parts Service	Prohibited		
Automobile Sales and Rentals	Prohibited		
Automobile Washes, Mechanical or Self-Service	Prohibited		
Automobile Wrecking Establishments	Prohibited		
Gasoline/Automobile Fuel Stations	Prohibited		
Motorcycle Stores, including Sales and/or Service	Prohibited		

Page **29** of **105** 

		Table 23E.44.030
Use and Required Permits		
Use	Classification	Special Requirements (if any)
Recreational Vehicle and Trailers Sales and Rental, including Boats	Prohibited	
Tire Sales/Service Stores	Prohibited	
Parking, Outdoor and Exterior Se	ervice Window L	Jses
Activities or Storage Outside of a building		
Not abutting R-District	AUP	
When abutting R-District	UP(PH)	
Automatic Teller Machines (exterior and when part of a Retail Financial Service)	UP(PH)	
Drive-in Uses	Prohibited	Providing service to customers in their cars. See definition in Sub- title F
Parking Lots	UP(PH)	
Recycling Redemption Centers	AUP	
Outdoor Cafe Seating		Quick and Full-Service Restaurants only
When seating not abutting R- District	zc	
When seating abutting R- District	AUP	
Combination Commercial/Reside	ential Uses	
Live/Work Units		

Page **30** of **105** 

## DRAFT ZONING ORDINANCE AMENDMENTS TO SUPPORT SMALL BUSINESSES

		Table 23E.44.030		
	Use and Required Permits			
Use	Classification	Special Requirements (if any)		
Not requiring a UP under Chapter <u>23E.20</u>	ZC			
Requiring a UP under Chapter <u>23E.20</u>	UP(PH)			
Mixed Use Developments (Residential/Commercial)	UP(PH)	Subject to the standards under Section <u>23E.44.070</u> .E		
Uses Incidental to a Permitted U	se			
Amusement Devices (up to three)	UP(PH)			
Food or Beverage for Immediate Consumption	UP(PH)	Treated as Food Service Establishment and subject to numerical limitations in Table <u>23E.44.040</u> . Incidental Food and Beverage for Immediate Consumption off the premises is permitted as an Accessory Use of a Food Product Store.		
Live Entertainment Unamplified Amplified	ZC Prohibited			
Manufacturing Uses	UP(PH)			
Storage of Goods (over 25% of gross floor area)	AUP			
Wholesale Activities	UP(PH)			
Six or fewer persons	ZC			
Seven or more persons	AUP			
New Construction	UP(PH)			

		Table 23E.44.030	
Use and Required Permits			
Use	Classification	Special Requirements (if any)	
Uses Permitted in Residential Dis	stricts		
Accessory Dwelling Unit in compliance with Section <u>23C.24.050</u>	ZC		
Accessory Dwelling Unit that does not comply with requirements under Section <u>23C.24.050</u>	AUP	Subject to making applicable findings in Section <u>23C.24.070</u>	
Accessory Uses and Structures	Per R-3 District	See Table <u>23D.36.030</u>	
Accessory Buildings and Structures with Urban Agriculture	ZC	23C.26, 23D.08.010, 23D.08.020, 23D.08.050, and 23D.08.060	
Child Care Centers	UP(PH)		
Clubs, Lodges	UP(PH)		
Community Centers	UP(PH)		
Dwelling Units, subject to R-3 Standards	UP(PH)	Standards may be modified under Section <u>23E.44.070</u> .F	
Group Living Accommodations, subject to R-3 Standards	UP(PH)	Standards may be modified under Section 23E.44.070.F	
Hospitals	Prohibited		
Hotels, Residential, including Single Room Occupancy (SRO) Hotels	UP(PH)		

Page **32** of **105** 

٦

# DRAFT ZONING ORDINANCE AMENDMENTS TO SUPPORT SMALL BUSINESSES

Table 23E.44.030		
Use and Required Permits		
Use	Classification	Special Requirements (if any)
Libraries	UP(PH)	Subject to parking requirements under Section 23E.44.080
Nursing Homes	UP(PH)	Subject to parking requirements under Section 23E.44.080
Parks and Playgrounds	ZC	
Public Safety and Emergency Services	UP(PH)	
Religious Assembly Uses	UP(PH)	
Schools, Public or Private	UP(PH)	
Senior Congregate Housing		Changes of use from an existing dwelling unit
Six or fewer persons	ZC	
Seven or more persons	AUP	
New Construction	UP(PH)	
Miscellaneous Uses	1	
Automatic Teller Machines	Prohibited	When not a part of a Retail Financial Service
Cafeteria, Employee or Residential	UP(PH)	
Cemeteries, Crematories, Mausoleums	Prohibited	
Columbaria	AUP	Allowed with a ZC if incidental to a Community and Institutional Use, limited to 400 niches, no more than 5% of the subject property area, and located within the main building
Circus or Carnival	UP(PH)	
Commercial Excavation	UP(PH)	Including earth, gravel, minerals, or other building materials including drilling for, or removal of, oil or natural gas

Page **33** of **105** 

Table 23E.44.030 Use and Required Permits		
Dry Cleaning and Laundry Plants	Prohibited	
Emergency Shelter		See Chapter <u>23C.10</u> .
Up to 25 beds	ZC	
More than 25 beds	UP(PH)	
Kennels or Pet Boarding	Prohibited	
Laboratories, Testing	Prohibited	
Mortuaries	Prohibited	
Public Utility Substations, Tanks	UP(PH)	
Radio, Television or	UP(PH)	
Audio/Sound Recording and/or		
Broadcast Studios		
Warehouses or Storage	Prohibited	
including Mini-storage		
Warehouses		
Wireless Telecommunications		
Facilities		
Microcell Facilities,	AUP	Subject to the requirements and findings of Section 23C.17.100
Modifications to Existing		
Sites, and Additions to		
Existing Sites When the Site		
Is Not Adjacent to a		
Residential District		

Page **34** of **105** 

Table 23E.44.030			
	Use	and Required Permits	
Use	Classification	Special Requirements (if any)	
All Other Telecommunication Facilities	UP(PH)	Subject to the requirements and findings of Section <u>23C.17.100</u>	
Urban Agriculture		<u>23C.26</u>	
Low-Impact Urban Agriculture (LIUA)	zc		
High-Impact Urban Agriculture (HIUA)	AUP		
Legend:			
ZC – Zoning Certificate	*Change of Us	e of floor area between 2,000 and 3,000 sq. ft. shall require an	
AUP – Administrative Use	<del>AUP;</del> over <u>2,000 <del>3,000</del> sq. ft. shall require a<u>n AUP</u> <del>UP(PH)</del></u>		
Permit	**Change of Use of floor area over 3,000 sq. ft. shall require an AUP <del>UP(PH)</del>		
UP(PH) – Use Permit, public			
hearing required			
Prohibited – Use not permitted			

129 B. Any Use not listed that is compatible with the purposes of the C-E District shall be permitted subject to

130 securing a<u>n Administrative</u> Use Permit. Any Use that is not compatible with the purposes of the C-E District

131 shall be prohibited.

## 132 23E.44.040 Special Provisions -- Numerical Limitations

- A. Uses subject to numerical limitations as set forth in Table <u>23E.44.040</u> shall also be subject to the
- requirements of Section <u>23E.44.030</u>. No such limitation may be exceeded unless the Board issues an
- 135 Administrative Use Permit and makes the findings under Section <u>23E.44.090</u>.C.

Page **35** of **105** 

Table 23E.44.040				
Nu	merical Limi	tations		
Use	Number Limit	Size (sq. ft.)	Type of Permit	
Art/Craft Shops, Gift/Novelty Shops, Jewelry/Watch Shops	No limit	1,500	Zoning Certificate	
Bookstores, Periodical Stands	No limit	2,000	Zoning Certificate	
Food Service Establishments:	25			
Carry Out Food Service		<del>1,000</del>	Subject to classifications listed in	
Quick Service Restaurants		<del>1,000</del>	Table 23E.44.030	
Full Service Restaurants		None	<u>1000 <u>202.11000</u></u>	
Photocopy Stores, Printing, Fax, Magnetic Disk Reproduction Services	No limit	1,000	Zoning Certificate	

136

137

# 138 **C-NS**

Г

## 139 23E.48.030 Uses Permitted

- 140 A. The following table sets forth the permits required for each listed item. Each use or structure shall be
- 141 subject to either a Zoning Certificate (ZC), an Administrative Use Permit (AUP), a Use Permit approved after a
- 142 public hearing (UP(PH)) or is prohibited.

Table 23E.48.030			
	Use	and Required Permits	
Use	Classification	Special Requirements (if any)	
Retail Sales			
All Retail Sales Uses, except	ZC*	As defined in Sub-title F, except otherwise listed (does not include	
those listed below		Video Rental Stores).	
Alcoholic Beverage Retail	UP(PH)	Includes sale for off-site consumption at restaurants	
Sales, including liquor stores			
and wine shops			
Department Stores	ZC*		
Over 3,000 s.f.	Prohibited		
Drugstores	ZC*	A new or expanded Drugstore is prohibited if it is over 5000	
		square feet in Gross Floor Area, and within 1000 feet of any	
		property containing an existing Drugstore, as measured by a	
		straight line from the nearest point of the property line of the parcel	
		on which the Drugstore is proposed to the nearest point of the	
		property line of the parcel on which the nearest Drugstore is	
		located.	
Firearm/Munitions Businesses	UP(PH)	Prohibited on any property devoted to residential use	
Pawn Shops, including Auction	Prohibited		
Houses			

Page **37** of **105** 

Table 23E.48.030			
	Use	and Required Permits	
Use	Classification	Special Requirements (if any)	
Pet Stores, including Sales and Grooming of Animals (but not Boarding)	UP(PH)		
Smoke Shops	UP(PH)	Prohibited if within 1,400 feet of a school or public park	
Personal and Household Service	S		
All Personal and Household Services, except those listed below	ZC*	As defined in Sub-title F, except those otherwise listed (does not include Massage)	
Laundromats	UP(PH)		
Veterinary Clinics, including Pet Hospitals	UP(PH)		
Offices			
Financial Services, Retail (Banks)	UP(PH)		
Insurance Agents, Title Companies, Real Estate Agents, Travel Agents	ZC*	When located on the ground floor adjacent to street frontage, storefront windows required to include a window display or to be transparent and provide pedestrian viewing a minimum of 10 feet into the storefront area	
Medical Practitioners	UP(PH)	Including Holistic Health and Mental Health Practitioners. Subject to parking requirements; see Table <u>23E.48.080</u>	
Non-Chartered Financial Institutions	Prohibited		

Page **38** of **105** 

Table 23E.48.030			
Use and Required Permits			
Use	Classification	Special Requirements (if any)	
Other Professionals and	AUP**	When located on the ground floor adjacent to street frontage,	
Government, Institutions, Utilities		storefront windows required to include a window display or to be transparent and provide pedestrian viewing a minimum of 10 feet	
		into the storefront area	
Food and Alcohol Service, Lodgi	ng, Entertainme	nt and Assembly Uses	
Adult-oriented Businesses	Prohibited		
Alcoholic Beverage Service of	AUP	For on-site consumption only	
beer and wine incidental to	ZC		
seated food service at quick			
and full service restaurants			
Alcoholic Beverage Service (no	UP(PH)	Service of distilled alcoholic beverages may be approved only for	
Bars, Cocktail Lounges, or		Full Service Restaurants	
Taverns allowed)			
Amusement Device Arcades	Prohibited		
Commercial Recreation Center	<del>UP(PH)</del>	Outdoor use requires UP(PH)	
<u>Under 1,500 s.f.</u>	ZC		
Between 1,5005,000 s.f.	<u>AUP</u>		
<u>Over 5,000 s.f.</u>	<u>UP(PH)</u>		
Dance, Exercise, Martial Arts	AUP**		
and Music Studios			
Entertainment Establishments,	UP(PH)		
including Nightclubs			
Food Service Establishments			
Carry Out Food Service Stores	AUP**		
Under 1,000 s.f.	ZC		

Page **39** of **105** 

Table 23E.48.030			
Use and Required Permits			
Use	Classification	Special Requirements (if any)	
<u>Over 1,000 s.f.</u>	<u>AUP**</u>		
Quick Service Restaurants	AUP**	Subject to parking requirements; see Section 23E.48.080	
Under 1,000 s.f.	ZC		
Full Service Restaurants	AUP**		
Under 1,000 s.f.	ZC		
Group Class Instruction for Business, Vocational or Other Purposes	AUP**	When located on the ground floor adjacent to street frontage, storefront windows required to include a window display or to be transparent and provide pedestrian viewing a minimum of 10 feet into the storefront area; not to exceed 2,500 sq. ft.	
Gyms and Health Clubs	AUP**		
Hotels, Tourist, including Inns, Bed and Breakfasts and Hostels	UP(PH)		
Motels, Tourist	Prohibited		
Theaters, including Motion Pictures and Stage Performance	Prohibited		
Automobile and Other Vehicle Oriented Uses			
Automobile Parts Stores	ZC*	Excluding service of auto parts	
Automobile Repair and Service, including Parts Service	Prohibited		
Automobile Sales and Rentals	Prohibited		
Automobile Washes, Mechanical or Self-Service	Prohibited		

Page **40** of **105** 

		Table 23E.48.030
	Use	and Required Permits
Use	Classification	Special Requirements (if any)
Automobile Wrecking Establishments	Prohibited	
Gasoline/Automobile Fuel Stations	UP(PH)	
Motorcycle Stores, including Sales and/or Service	Prohibited	
Recreational Vehicle and Trailers Sales and Rental, including Boats	Prohibited	
Tire Sales/Service Stores	Prohibited	
Parking, Outdoor and Exterior Se	ervice Window l	Jses
Activities or Storage Outside of a building		
Not abutting R-District	AUP	
When abutting R-District	UP(PH)	
Automatic Teller Machines	AUP	Exterior and when part of a Retail Financial Service
Drive-in Uses	UP(PH)	Providing service to customers in their cars. See definition in Sub- title F
Parking Lots	UP(PH)	
Recycling Redemption Centers	AUP	
Outdoor Cafe Seating		Quick and Full-Service Restaurants only
When seating not abutting R- District	ZC	

Page **41** of **105** 

		Table 23E.48.030
	Use	and Required Permits
se	Classification	Special Requirements (if any)
When seating abutting R- District	AUP	
Combination Commercial/Resid	ential Uses	
ive/Work Units		
Not requiring a UP under Chapter 23E.20	ZC	
Requiring a UP under Chapter <u>23E.20</u>	UP(PH)	
/lixed Use Developments Residential/Commercial)	UP(PH)	Subject to the standards under Sections <u>23E.48.070</u> .E and <u>23E.48.080</u> .D
Jses Incidental to a Permitted L	lse	
Amusement Devices (up to	UP(PH)	
ood or Beverage for mmediate Consumption	UP(PH)	
ive Entertainment		
Unamplified	ZC	
Amplified	UP(PH)	
Nanufacturing Uses	Prohibited	
Storage of Goods (over 25% of pross floor area)	AUP	
Vholesale Activities	Prohibited	

Page **42** of **105** 

		Table 23E.48.030
	Use	and Required Permits
Use	Classification	Special Requirements (if any)
Accessory Dwelling Unit in compliance with Section <u>23C.24.050</u>	zc	
Accessory Dwelling Unit that does not comply with requirements under Section <u>23C.24.050</u>	AUP	Subject to making applicable findings in Section <u>23C.24.070</u>
Accessory Uses and Structures	Per R-3 District	See Table <u>23D.36.030</u>
Accessory Buildings and Structures with Urban Agriculture	ZC	23C.26, 23D.08.010, 23D.08.020, 23D.08.050, and 23D.08.060
Short-Term Rental	ZC	Subject to requirements of Chapter 23C.22
Child Care Centers	UP(PH)	
Clubs, Lodges	Prohibited	
Community Centers	UP(PH)	
Dwelling Units, subject to R-3 Standards	UP(PH)	Subject to the standards under Section <u>23E.48.070</u> .F
Group Living Accommodations, subject to R-3 Standards	UP(PH)	Subject to the standards under Section <u>23E.48.070</u> .F
Hospitals	Prohibited	
Hotels, Residential, including Single Room Occupancy (SRO) Hotels	UP(PH)	

Page **43** of **105** 

		Table 23E.48.030
	Use	and Required Permits
Use	Classification	Special Requirements (if any)
Libraries	UP(PH)	Subject to parking requirements; see Section 23E.48.080
Nursing Homes	UP(PH)	Subject to parking requirements; see Section 23E.48.080
Parks and Playgrounds	ZC	
Public Safety and Emergency Services	UP(PH)	
Religious Assembly Uses	UP(PH)	
Schools, Public or Private	UP(PH)	
Senior Congregate Housing		Change of use from an existing dwelling unit
Six or fewer persons	ZC	
Seven or more persons	AUP	
New Construction	UP(PH)	
Miscellaneous Uses		-
Automatic Teller Machines	UP(PH)	When not a part of a Retail Financial Service
Cafeteria, Employee or Residential	UP(PH)	
Cemeteries, Crematories, Mausoleums	Prohibited	
Columbaria	AUP	Allowed with a ZC if incidental to a Community and Institutional Use, limited to 400 niches, no more than 5% of the subject property area, and located within the main building
Circus or Carnival	UP(PH)	
Commercial Excavations	UP(PH)	Including earth, gravel, minerals, or other building materials including drilling for, or removal of, oil or natural gas

Page **44** of **105** 

Table 23E.48.030			
	Use	and Required Permits	
Use	Classification	Special Requirements (if any)	
Dry Cleaning and Laundry Plants	UP(PH)		
Emergency Shelter		See Chapter 23C.10.	
Up to 25 beds	ZC		
More than 25 beds	UP(PH)		
Kennels or Pet Boarding	Prohibited		
Laboratories, Testing	Prohibited		
Mortuaries	Prohibited		
Radio, Television, or Audio/Sound Recording and/or Broadcast Studios	UP(PH)		
Public Utility Substations, Tanks	UP(PH)		
Warehouses or Storage including Mini-storage Warehouses	Prohibited		
Wireless Telecommunications Facilities			
Microcell Facilities, Modifications to Existing Sites, and Additions to Existing Sites When the Site Is Not Adjacent to a Residential District	AUP	Subject to the requirements and findings of Section <u>23C.17.100</u>	

Page **45** of **105** 

Table 23E.48.030			
	Use	and Required Permits	
Use	Classification	Special Requirements (if any)	
All Other Telecommunication Facilities	UP(PH)	Subject to the requirements and findings of Section 23C.17.100	
Urban Agriculture		<u>23C.26</u>	
Low-Impact Urban Agriculture (LIUA)	ZC		
High-Impact Urban Agriculture (HIUA)	AUP		
Legend:			
ZC – Zoning Certificate AUP – Administrative Use	-	se of floor area <del>between 2,000 and 3,000 sq. ft. shall require an</del> <u>20 3,000</u> sq. ft. shall require a <u>n AUP <del>UP(PH)</del></u>	
Permit UP(PH) – Use Permit, public	** Change of Use of floor area over 3,000 sq. ft. shall require an AUP UP(PH)		
hearing required Prohibited – Use not permitted			

143 B. Any use not listed that is compatible with the purposes of the C-NS District shall be permitted subject to

144 securing an Administrative Use Permit. Any Use that is not compatible with the purposes of the C-NS District

shall be prohibited.

#### 146 23E.48.080 Parking -- Number of Spaces

- 147 B. The district minimum standard parking requirement for commercial floor area is two spaces per 1,000
- square feet of gross floor area. Uses listed in Table 23E.48.080 shall meet the requirements listed or the district
- 149 minimum, whichever is more restrictive, for newly constructed floor area-or changes of use.

Page **46** of **105** 

Table 23E.48.080 Parking Required		
Use	Number of spaces	
Libraries	One per 500 sq. ft. of floor area that is publicly accessible	
Medical Practitioner Offices	One per 300 sq. ft. of floor area	
Quick or Full Service Restaurants	One per 300 sq. ft. of floor area	
Residential Uses, Nursing Homes	Refer to R-3 Standards, Section 23D.36.080	

150

151

Page **47** of **105** 

# 152 **C-SA**

## 153 23E.52.030 Uses Permitted

- A. The following table sets forth the permits required for each listed item. Each use or structure shall be
- 155 subject to either a Zoning Certificate (ZC), an Administrative Use Permit (AUP), a Use Permit approved after a
- 156 public hearing (UP(PH)) or is prohibited.

Table 23E.52.030		
Use and Required Permits		
Use	Classification	Special Requirements (if any)
Retail Sales		
All Retail Sales Uses, except those	ZC*	As defined in Sub-title F, except otherwise listed (does not
listed below		include Video Rental Stores)
Alcoholic Beverage Retail Sales,	UP(PH)	Includes sale for off-site consumption at restaurants
including liquor stores and wine		No sales of distilled alcoholic beverages are allowed along
shops		Adeline Street south of Ashby Avenue
Department Stores	ZC*	
Over 3,000 s.f.	UP(PH)	
Firearm/Munitions Businesses	UP(PH)	Prohibited on any property devoted to residential use
Pawn Shops	Prohibited	Including Auction Houses
Pet Stores	UP(PH)	Including Sales and Grooming of Animals (but not Boarding)
Smoke Shops	UP(PH)	Prohibited if within 1,400 feet of a school or public park
Personal and Household Services		
All Personal and Household	ZC*	As defined in Sub-title F, except those otherwise listed (does
Services, except those listed below		not include Massage)
Laundromats	AUP**	
Veterinary Clinics	UP(PH)	Including Pet Hospitals

Page **48** of **105** 

### DRAFT ZONING ORDINANCE AMENDMENTS TO SUPPORT SMALL BUSINESSES

Table 23E.52.030		
Use and Required Permits		
Use	Classification	Special Requirements (if any)
Offices		
Financial Services, Retail (Banks)	ZC*	
Insurance Agents, Title Companies, Real Estate Agents, Travel Agents	ZC*	
Medical Practitioners, including Holistic Health and Mental Health Practitioners	ZC*	Subject to parking requirements; see Table 23E.52.080
Non-Chartered Financial Institutions	UP(PH)	Subject to additional requirements; see Section 23E.16.080
Other Professionals and Government, Institutions, Utilities	ZC*	
Food and Alcohol Service, Lodging, Er	ntertainment, an	d Assembly Uses
Adult-oriented Businesses	Prohibited	
Alcoholic Beverage Service of beer and wine incidental to <u>seated</u> food service <del>at quick and full service</del> r <del>estaurants</del>	AUP ZC	For on-site consumption only
Alcoholic Beverage Service, including Bars, Cocktail Lounges and Taverns	UP(PH)	Includes service of distilled spirits incidental to food service. <u>No service of distilled alcoholic beverages is allowed along</u> <u>Adeline Street south of Ashby Avenue, except as incidental</u> <u>to meals in Full Service Restaurants only seated food</u> <u>service; see Section 23D.52.060 D1</u>
		No service of distilled alcoholic beverages is allowed along Adeline Street south of Ashby Avenue, except as incidental to meals in Full Service Restaurants only

Page **49** of **105** 

Table 23E.52.030		
Use and Required Permits		
Use	Classification	Special Requirements (if any)
Amusement Device Arcades	UP(PH)	Subject to additional requirements; see Section 23E.16.050
Commercial Recreation Center	<del>UP(PH)</del>	Outdoor use requires UP(PH)
<u>Under 1,500 s.f.</u>	<u>ZC</u>	
<u>Between 1,5005,000 s.f.</u>	<u>AUP</u>	
<u>Over 5,000 s.f.</u>	UP(PH)	
Dance, Exercise, Martial Arts and Music Studios	ZC*	
Entertainment Establishments	UP(PH)	Including Nightclubs
Food Service Establishments		
Carry Out Food Service Stores	AUP**	
Under 1,000 s.f.	ZC	
<u>Over 1,000 s.f.</u>	<u>AUP**</u>	
Quick Service Restaurants	AUP**	Subject to parking requirements; see Table <u>23E.52.080</u>
<del>Under 1,000 s.f.</del>	zc	
Full Service Restaurants	AUP**	
Under 1,000 s.f.	ZC	
Group Class Instruction for Business,	ZC*	
Vocational or Other Purposes		
Gyms and Health Clubs	ZC*	
Hotels, Tourist	UP(PH)	Including Inns, Bed and Breakfasts and Hostels
Motels, Tourist	Prohibited	
Theaters	UP(PH)	Including Motion Pictures and Stage Performance
Theaters Automobile and Other Vehicle Oriente	UP(PH)	Including Motion Pictures and Stage Performance

Page **50** of **105** 

Table 23E.52.030		
Use and Required Permits		
Use	Classification	Special Requirements (if any)
Automobile Parts Stores	ZC*	Excluding service of auto parts
Automobile and Motorcycle Repair and Service, including Parts Service	Prohibited	
Automobile and Motorcycle Sales Exclusively indoor operations With outdoor activities	ZC* UP(PH)	Subject to additional requirements, see <u>23E.52.070</u> .F. Uses with outdoor activities limited to the Dealership Overlay Area by Section <u>23E.52.060</u> .E.
Automobile and Motorcycle Rentals Automobile Washes, Mechanical or Self-Service	Prohibited Prohibited	
Automobile Wrecking Establishments	Prohibited	
Gasoline/Automobile Fuel Stations Recreational Vehicle and Trailers Sales and Rental	UP(PH) Prohibited	Including Boats
Tire Sales/Service Stores Parking, Outdoor and Exterior Service	Prohibited Window Uses	
Activities or Storage Outside of a building		
Not abutting R-District When abutting R-District	AUP UP(PH)	
Automatic Teller Machines Drive-in Uses	AUP UP(PH)	Exterior and when part of a Retail Financial Service Which provide service to customers in their cars; see definition in Sub-title <u>23F</u>

Page **51** of **105** 

### DRAFT ZONING ORDINANCE AMENDMENTS TO SUPPORT SMALL BUSINESSES

Table 23E.52.030		
Use and Required Permits		
Use	Classification	Special Requirements (if any)
Parking Lots, Parking Structures	UP(PH)	
Recycling Redemption Centers	AUP	
Outdoor Cafe Seating		Quick and Full-Service Restaurants only
When seating not abutting R- District	ZC	
When seating abutting R-District	AUP	
Combination Commercial/Residential Uses		
Live/Work Units	UP(PH)	Subject to the standards of Chapter 23E.20
Mixed Use Developments		
(Residential/Commercial) of less than 5,000 sq. ft.	ZC	Subject to the standards of Section <u>23E.52.070</u> .D.1 through 6
(Residential/Commercial) of 5,000 sq. or more	UP(PH)	Subject to the standards of Section <u>23E.52.070</u> .D.7
Uses Incidental to a Permitted Use	,	
Amusement Devices (up to three)	UP(PH)	
Food or Beverage for Immediate Consumption	ZC	
Live Entertainment		
Unamplified	ZC	
Amplified	AUP	
Manufacturing Uses	AUP	
Storage of Goods (over 25% of gross floor area)	AUP	

Page **52** of **105** 

Table 23E.52.030 Use and Required Permits		
Wholesale Activities	AUP	
Uses Permitted in Residential Districts		
Accessory Dwelling Unit in compliance with Section <u>23C.24.050</u>	ZC	
Accessory Dwelling Unit that does not comply with requirements under Section 23C.24.050	AUP	Subject to making applicable findings in Section 23C.24.070
Accessory Uses and Structures	Per R-3 District	See Table <u>23D.36.030</u>
Accessory Buildings and Structures with Urban Agriculture	zc	<u>23C.26, 23D.08.010, 23D.08.020, 23D.08.050,</u> and <u>23D.08.060</u>
Short-Term Rental	ZC	Subject to requirements of Chapter 23C.22
Child Care Centers	UP(PH)	
Clubs, Lodges	UP(PH)	
Community Centers	UP(PH)	
Dwelling Units, subject to R-3 Standards	UP(PH)	Subject to the standards under Section <u>23E.52.070</u> .E
Group Living Accommodations subject to R-3 Standards	UP(PH)	Subject to the standards under Section <u>23E.52.070</u> .E
Hospitals	Prohibited	
Hotels, Residential, including Single Room Occupancy (SRO) Hotels	UP(PH)	
Libraries	UP(PH)	Subject to parking requirements; see Section 23E.52.080

Table 23E.52.030 Use and Required Permits		
Nursing Homes	UP(PH)	Subject to parking requirements; see Section 23E.52.080
Parks and Playgrounds	ZC	
Public Safety and Emergency Services	UP(PH)	
Religious Assembly Uses	UP(PH)	
Schools, Public or Private	UP(PH)	
Senior Congregate Housing		Change of use from an existing dwelling unit
Six or fewer people	ZC	
Seven or more people	AUP	
New construction	UP(PH)	
Miscellaneous Uses		
Automatic Teller Machines	UP(PH)	When not a part of a Retail Financial Service
Cafeteria, Employee or Residential	UP(PH)	
Cemeteries, Crematories, Mausoleums	Prohibited	
Columbaria	AUP	Allowed with a ZC if incidental to a Community and Institutional Use, limited to 400 niches, no more than 5% of the subject property area, and located within the main building
Circus or Carnival	UP(PH)	
Commercial Excavation	UP(PH)	Including earth, gravel, minerals, or other building materials including drilling for, or removal of, oil or natural gas
Dry Cleaning and Laundry Plants	Prohibited	

Page **54** of **105** 

Table 23E.52.030 Use and Required Permits		
Emergency Shelter		See Chapter <u>23C.10</u> .
Up to 25 beds	ZC	
More than 25 beds	UP(PH)	
Kennels or Pet Boarding	Prohibited	
Laboratories, Testing	Prohibited	
Mortuaries	Prohibited	
Public Utility Substations, Tanks	UP(PH)	
Radio, Television or Audio/Sound Recording and/or Broadcast Studios	UP(PH)	
Warehouses or Storage, including Mini-storage Warehouses	Prohibited	
Wireless Telecommunications Facilities		
Microcell Facilities, Modifications to Existing Sites, and Additions to Existing Sites When the Site Is Not Adjacent to a Residential District	AUP	Subject to the requirements and findings of Section 23C.17.100
All Other Telecommunication Facilities	UP(PH)	Subject to the requirements and findings of Section 23C.17.100
Urban Agriculture Low-Impact Urban Agriculture (LIUA)	ZC	<u>23C.26</u>

Table 23E.52.030		
Use and Required Permits		
Use	Classification	Special Requirements (if any)
High-Impact Urban Agriculture	AUP	
(HIUA)		
Legend:		
ZC – Zoning Certificate	*Change of Us	e of floor area <del>between 3,000 and 5,000 sq. ft. shall require</del>
AUP – Administrative Use Permit	an AUP; over 3	9 <u>,000</u> <del>5,000</del> sq. ft. shall require a <u>n AUP</u> <del>UP(PH)</del>
UP(PH) – Use Permit, public hearing	**Change of Us	se of floor area over 5,000 sq. ft. shall require a <u>n AUP</u>
required	<del>UP(PH)</del>	
Prohibited – Use not permitted		

157 B. Any use not listed that is compatible with the purposes of the C-SA District shall be permitted subject to

securing an <u>Administrative</u> Use Permit. Any use that is not compatible with the purposes of the C-SA District

shall be prohibited.

#### 160 23E.52.060 Use Limitations\*

161 D. Adult-oriented Businesses are prohibited. Alcoholic Beverage Sales or Service Uses, Amusement

162 Arcades, Live/Work Uses, and Non-Chartered Financial Institutions shall be subject to the requirements of

163 Chapters <u>23E.16</u> and <u>23E.20</u> and the following requirement:

- 1641. The sale and service of distilled alcoholic beverages (hard liquor) is prohibited along Adeline Street,165south of Ashby Avenue, except that such service may be allowed subject to obtaining a Use Permit for
- 166 full seated food service and onsite consumption restaurants when such service is incidental to meals.

#### 167 23E.52.080 Parking -- Number of Spaces

- 168 B. The district minimum standard parking requirement for commercial floor area is two spaces per 1,000
- 169 square feet of gross floor area. Uses listed in Table 23E.52.080 shall meet the requirements listed or the district
- 170 minimum, whichever is more restrictive, for newly constructed floor area or changes of use.

Page **56** of **105** 

Table 23E.52.080		
	Parking Required	
Use	Number of spaces	
Libraries	One per 500 sq. ft. of floor area that is publicly accessible	
Medical Practitioner Offices	One per 300 sq. ft. of floor area	
Quick or Full Service Restaurants	One per 300 sq. ft. of floor area	
Residential Uses, Nursing Homes	Refer to R-4 Standards, Section 23D.40.080	
Automobile and Motorcycle Sales	One per 1,000 sq. ft. of floor area	

171

172

Page **57** of **105** 

## 173 **C-T**

#### 174 23E.56.030 Uses Permitted

- 175 A. The following table sets forth the permits required for each listed item. Each use or structure shall be
- 176 subject to either a Zoning Certificate (ZC), an Administrative Use Permit (AUP), a Use Permit approved after a
- 177 public hearing (UP(PH)), or is Prohibited. See also Section <u>23E.56.070</u>.C for restrictions on usage of upper
- 178 floors.

Table 23E.56.030			
	Use and	Required Permits	
Use	Classification	Special Requirements (if any)	
Retail Sales	1		
All Retail Sales Uses, except those	ZC	As defined in Sub-title 23F, except otherwise listed (does not	
listed below		include Video Rental Stores)	
Alcoholic Beverage Retail Sales	Prohibited	Includes sale for off-site consumption at restaurants	
including liquor stores and wine			
shops			
Department Stores	ZC		
Over 3,000 s.f.	UP(PH)		
Drug Paraphernalia (any use	Prohibited	As defined in California Health and Safety Code	
involving the sale or distribution		Section <u>11364.5(</u> d)	
thereof)			
Firearm/Munitions Businesses	UP(PH)	Prohibited on any property devoted to residential use	
Pawn Shops	Prohibited	Including Auction Houses	
Pet Stores	UP(PH)	Including Sales and Grooming of Animals (but not Boarding)	
Smoke Shops	UP(PH)	Prohibited if within 1,400 feet of a school or public park	

Page **58** of **105** 

### DRAFT ZONING ORDINANCE AMENDMENTS TO SUPPORT SMALL BUSINESSES

Table 23E.56.030			
Use and Required Permits			
Use	Classification	Special Requirements (if any)	
All Personal and Household	ZC	As defined in Sub-title <u>23F</u> , except those otherwise listed	
Services, except those listed below		(does not include Massage).	
Laundromats	AUP*		
Veterinary Clinics	UP(PH)	Including Pet Hospitals	
Offices			
Financial Services, Retail (Banks)	AUP*		
Insurance Agents, Title Companies, Real Estate Agents, Travel Agents Medical Practitioners, including Holistic Health and Mental Health Practitioners	ZC AUP*	Subject to restrictions above the ground floor except on Bancroft Way; see Section <u>23E.56.070</u> . When located on the ground floor adjacent to street frontage, storefront windows required to include a window display or to be transparent and provide pedestrian viewing a minimum of 10 feet into the storefront area. Subject to restrictions above the ground floor except on Bancroft Way; see Section <u>23E.56.070</u> .C. When located on the ground floor adjacent to street frontage, storefront windows required to include a window display or to be transparent and provide pedestrian viewing a minimum of 10 feet into the storefront area.	
Non-Chartered Financial Institutions	UP(PH)	Subject to additional requirements; see Section 23E.16.080	
Other Professionals and Government, Institutions, Utilities	AUP*	Subject to restrictions above the ground floor except on Bancroft Way; see Section <u>23E.56.070</u> .C. When located on the ground floor adjacent to street frontage, storefront windows required to include a window display or to be transparent and provide pedestrian viewing a minimum of 10 feet into the storefront area.	

Page **59** of **105** 

### DRAFT ZONING ORDINANCE AMENDMENTS TO SUPPORT SMALL BUSINESSES

Table 23E.56.030			
Use and Required Permits			
Use	Classification	Special Requirements (if any)	
Food and Alcohol Service, Lodging,	Entertainment a	Ind Assembly Uses	
Adult-oriented Businesses	Prohibited		
Alcoholic Beverage Service of beer and wine incidental to <u>seated</u> food service <del>at quick and full service</del> <del>restaurants</del>	AUP ZC	For on-site consumption only	
Alcoholic Beverage Service, including Bars, Cocktail Lounges and Taverns	UP(PH)	For on-site consumption only Service of distilled alcoholic beverages may be approved for full service restaurants only seated food service	
Amusement Device Arcades	Prohibited		
Commercial Recreation Center <u>Under 5,000 s.f.</u> <u>Between 5,00010,000 s.f.</u> <u>Over 10,000 s.f.</u>	AUP* ZC AUP* UP(PH)	Outdoor use requires UP(PH)	
Dance, Exercise, Martial Arts and Music Studios	ZC		
Entertainment Establishments	UP(PH)	Including Nightclubs	
Food Service Establishments Carry Out Food Service Stores Under 1,500 s.f. Over 1,500 s.f. Quick Service Restaurants	<del>AUP*</del> ZC <u>AUP*</u> <del>UP(PH)</del>		
Under 1,500 s.f.	Z <del>C</del>		
Full Service Restaurants Under 1,500 s.f.	<del>∆UP*</del> <del>ZC</del>		

Page 60 of 105

Table 23E.56.030			
Use and Required Permits			
Use	Classification	Special Requirements (if any)	
Group Class Instruction for Business, Vocational or Other Purposes	ZC	Prohibited on ground floor adjacent to street frontage	
Gyms and Health Clubs	ZC		
Hotels, Tourist, including Inns, Bed and Breakfasts and Hostels	UP(PH)		
Motels, Tourist	Prohibited		
Theaters, including Motion Pictures and Stage Performance	UP(PH)		
Automobile and Other Vehicle Orient	ed Uses		
Automobile Parts Stores	ZC	Excluding service of auto parts	
Automobile Repair and Service	Prohibited		
Automobile Sales and Rentals	Prohibited		
Automobile Washes, Mechanical or Self-Service	Prohibited		
Automobile Wrecking Establishments	Prohibited		
Automobile/Motorcycle Parts Service	UP(PH)		
Gasoline/Automobile Fuel Stations	Prohibited	Except when located in a parking structure	
Motorcycle Stores	Prohibited	Including Sales and/or Service	
Recreational Vehicle and Trailers Sales and Rental, including Boats	Prohibited		

Table 23E.56.030				
Use and Required Permits				
Use	Classification	Special Requirements (if any)		
Tire Sales/Service Stores	Prohibited			
Parking, Outdoor and Exterior Servic	e Window Uses	5		
Activities or Storage Outside of a building				
Not abutting R- District	AUP*			
When abutting R- District	UP(PH)			
Automatic Teller Machines	AUP*	Exterior and when part of a Retail Financial Service		
Drive-in Uses	Prohibited	Which provide service to customers in their cars. See definition in Sub-title $\underline{23F}$		
Parking Lots	Prohibited			
Parking Structures	UP(PH)			
Recycling Redemption Centers	AUP*			
Combination Commercial/Residential	Uses			
Live/Work Units Not requiring a UP under Chapter <u>23E.20</u>	ZC			
Requiring a UP under Chapter <u>23E.20</u>	UP(PH)			
Mixed Use Developments (Residential/Commercial)	UP(PH)	Subject to Section <u>23E.56.070</u> .E		
Uses Incidental to a Permitted Use	Uses Incidental to a Permitted Use			
Amusement Devices (up to 3)	AUP*			

Table 23E.56.030			
Use and Required Permits			
Use	Classification	Special Requirements (if any)	
Food or Beverage for Immediate Consumption	AUP*		
Live Entertainment Unamplified	AUP* ZC		
Manufacturing Uses	AUP*		
Storage of Goods (over 25% of gross floor area)	AUP*		
Wholesale Activities	AUP*		
Uses Permitted in Residential Distric	ts		
Accessory Dwelling Unit in compliance with Section <u>23C.24.050</u>	ZC		
Accessory Dwelling Unit that does not comply with requirements under Section <u>23C.24.050</u>	AUP	Subject to making applicable findings in Section 23C.24.070	
Accessory Uses and Structures	Per R-3 District	See Table <u>23D.36.030</u>	
Accessory Buildings and Structures with Urban Agriculture	ZC	<u>23C.26, 23D.08.010, 23D.08.020, 23D.08.050,</u> and <u>23D.08.060</u>	
Short-Term Rental	ZC	Subject to requirements of Chapter 23C.22	
Child Care Centers	UP(PH)		
Clubs, Lodges	UP(PH)		
Community Centers	UP(PH)		

Table 23E.56.030			
Use and Required Permits			
Use	Classification	Special Requirements (if any)	
Dwelling Units, subject to R-3 Standards	UP(PH)	Subject to the standards under Section <u>23E.56.070</u> .E	
Group Living Accommodations subject to R-3 Standards	UP(PH)	Subject to the standards under Section <u>23E.56.070</u> .E	
Hospitals	Prohibited		
Hotels, Residential, including Single Room Occupancy (SRO) Hotels	UP(PH)		
Libraries	UP(PH)		
Nursing Homes	UP(PH)		
Parks and Playgrounds	ZC		
Public Safety and Emergency Services	UP(PH)		
Religious Assembly Uses	UP(PH)		
Schools, Public or Private	UP(PH)		
Senior Congregate Housing		Change of use from an existing dwelling unit	
Six or fewer people	ZC		
Seven or more persons	AUP		
New Construction	UP(PH)		
Miscellaneous Uses			
Automatic Teller Machines	UP(PH)	When not a part of a Retail Financial Service	
Cafeteria, Employee or Residential	UP(PH)		

Table 23E.56.030			
Use and Required Permits			
Use	Classification	Special Requirements (if any)	
Cemeteries, Crematories, Mausoleums	Prohibited		
Circus or Carnival	UP(PH)		
Columbaria	AUP	Allowed with a ZC if incidental to a Community and Institutional Use, limited to 400 niches, no more than 5% of the subject property area, and located within the main building	
Commercial Excavation	UP(PH)	Including earth, gravel, minerals, or other building materials including drilling for, or removal of, oil or natural gas	
Dry Cleaning and Laundry Plants	Prohibited		
Emergency Shelter		See Chapter <u>23C.10</u> .	
Up to 25 beds	ZC		
More than 25 beds	UP(PH)		
Kennels or Pet Boarding	Prohibited		
Laboratories	Prohibited	Except photographic processing laboratories	
Mortuaries	Prohibited		
Public Utility Substations, Tanks	UP(PH)		
Radio, Television or Audio/Sound Recording and/or Broadcast Studios	UP(PH)		
Warehouses or Storage, including Mini-storage Warehouses	Prohibited		
Wireless Telecommunications Facilities			

Table 23E.56.030		
Use and Required Permits		
Use	Classification	Special Requirements (if any)
Microcell Facilities, Modifications	AUP	Subject to the requirements and findings of
to Existing Sites, and Additions		Section <u>23C.17.100</u>
to Existing Sites When the Site Is		
Not Adjacent to a Residential		
District		
All Other Telecommunication	UP(PH)	Subject to the requirements and findings of
Facilities		Section <u>23C.17.100</u>
Urban Agriculture		<u>23C.26</u>
Low-Impact Urban Agriculture	ZC	
(LIUA)		
High-Impact Urban Agriculture	AUP	
(HIUA)		
Legend:		
ZC – Zoning Certificate	* For the purposes of the C-T zoning district, uses established by AUP require	
AUP – Administrative Use Permit *	public notification of a decision within a 300-foot radius of the subject	
UP(PH) – Use Permit, public	property.	
hearing required		
Prohibited – Use not permitted		

#### 179 23E.56.060 Use Limitations\*

- 180 C. On-premises service and consumption of distilled alcoholic beverages shall be permitted with in full
- 181 service restaurants seated food service only.

182

# 183 **C-SO**

### 184 23E.60.030 Uses Permitted

- 185 A. The following table sets forth the permits required for each listed item. Each use or structure shall be
- 186 subject to either a Zoning Certificate (ZC), an Administrative Use Permit (AUP), a Use Permit approved after a
- 187 public hearing (UP(PH)) or is prohibited.

Table 23E.60.030			
Use and Required Permits			
Use	Classification	Special Requirements (if any)	
Retail Sales			
All Retail Sales Uses, except	ZC*	As defined in Sub-title F, except otherwise listed (does not include	
those listed below		Video Rental Stores)	
Alcoholic Beverage Retail	UP(PH)	Includes sale for off-site consumption at restaurants	
Sales, including liquor stores and wine shops			
Department Stores	ZC*		
Over 3,000 s.f.	Prohibited		
Drugstores	ZC*	A new or expanded Drugstore is prohibited if it is over 5000 square feet in Gross Floor Area, and within 1000 feet of any property containing an existing Drugstore, as measured by a straight line from the nearest point of the property line of the parcel on which the Drugstore is proposed to the nearest point of the property line of the parcel on which the nearest Drugstore is located.	
Firearm/Munitions Businesses	UP(PH)	Prohibited on any property devoted to residential use	
Pawn Shops	Prohibited		

Page **67** of **105** 

Table 23E.60.030		
	Use	and Required Permits
Use	Classification	Special Requirements (if any)
Pet Stores including Sales and Grooming of Animals (but not Boarding)	UP(PH)	
Smoke Shops	UP(PH)	Prohibited if within 1,400 feet of a school or public park
Personal and Household Service	es	
All Personal and Household Services, except those listed below	ZC*	As defined in Sub-title F, except those otherwise listed (does not include Massage)
Laundromats	UP(PH)	
Veterinary Clinics	UP(PH)	Including Pet Hospitals
Offices	•	
Financial Services, Retail (Banks)	UP(PH)	
Insurance Agents, Title Companies, Real Estate Agents, Travel Agents	ZC*	When located on the ground floor adjacent to a street frontage, storefront windows required to include a window display or to be transparent and provide pedestrian viewing a minimum of 10 feet into the storefront area
Medical Practitioners, including Holistic Health & Mental Health Practitioners	UP(PH)	Subject to parking requirements; see Section <u>23E.60.080</u>
Non-Chartered Financial Institutions	Prohibited	

Page **68** of **105** 

Table 23E.60.030			
	Use	and Required Permits	
Use	Classification	Special Requirements (if any)	
Other Professionals, and	AUP**	When located on the ground floor adjacent to a street frontage,	
Government, Institutions,		storefront windows required to include a window display or to be	
Utilities		transparent and provide pedestrian viewing a minimum of 10 feet	
		into the storefront area	
Food and Alcohol Service, Lodgi	ng, Entertainme	nt, and Assembly Uses	
Adult-oriented Businesses	Prohibited		
Alcoholic Beverage Service of	AUP	For on-site consumption only	
beer and wine incidental to	<u>ZC</u>		
seated food service at quick			
and full service restaurants			
Alcoholic Beverage Service (no	UP(PH)	Service of distilled alcoholic beverages may be approved for full	
Bars, Cocktail Lounges, &		service restaurants only food service establishments providing	
Taverns)		seated food service; see Section 23E.60.060 D1	
Amusement Device Arcades	Prohibited		
Commercial Recreation Center	<del>UP(PH)</del>	Outdoor use requires UP(PH)	
<u>Under 1,500 s.f.</u>	<u>ZC</u>		
Between 1,5005,000 s.f.	<u>AUP</u>		
<u>Over 5,000 s.f.</u>	<u>UP(PH)</u>		
Dance, Exercise, Martial Arts	AUP**		
and Music Studios			
Entertainment Establishments	UP(PH)	Including Nightclubs	
Food Service Establishments			
Carry Out Food Service Stores	AUP**		
Under 1,000 s.f.	ZC		
<u>Over 1,000 s.f.</u>	AUP**		

Page **69** of **105** 

٦

Table 23E.60.030			
Use and Required Permits			
Use	Classification	Special Requirements (if any)	
Quick Service Restaurants	AUP**	Subject to parking requirements; see Section 23E.60.080	
<del>Under 1,000 s.f.</del>	ZC		
Full Service Restaurants	AUP**		
<del>Under 1,000 s.f.</del>	ZC		
Group Class Instruction for Business, Vocational or Other Purposes	AUP**		
Gyms and Health Clubs	AUP**		
Hotels, Tourist	UP(PH)	Including Inns, Bed and Breakfasts and Hostels, subject to parking requirements; see Section 23E.60.080	
Motels, Tourist	Prohibited		
Theaters	Prohibited	Including Motion Pictures and Stage Performance	
Automobile and Other Vehicle O	riented Uses		
Automobile Parts Stores	ZC*	Excluding service of auto parts	
Automobile Repair and Service, including Parts Service	Prohibited		
Automobile Sales and Rentals	Prohibited		
Automobile Washes, Mechanical or Self-Service	Prohibited		
Automobile Wrecking Establishments	Prohibited		
Gasoline/Automobile Fuel Stations	UP(PH)		

### DRAFT ZONING ORDINANCE AMENDMENTS TO SUPPORT SMALL BUSINESSES

Table 23E.60.030			
Use and Required Permits			
Use	Classification	Special Requirements (if any)	
Motorcycle Stores (sales or service)	Prohibited		
Recreational Vehicle and Trailers Sales and Rental, including Boats	Prohibited		
Tire Sales/Service Stores	Prohibited		
Parking, Outdoor and Exterior Se	ervice Window l	Jses	
Activities or Storage Outside of a building			
Not abutting R-District	AUP		
When abutting R-District	UP(PH)		
Automatic Teller Machines (exterior and when part of a Retail Financial Service)	AUP	Limited to 2 machines and only when off-street parking is provided	
Drive-in Uses	UP(PH)	Which provide service to customers in their cars. See definition in Sub-title 23F	
Parking Lots			
5 or fewer Off-street Parking Spaces	AUP		
More than 5 Off-street Parking Spaces	UP(PH)		
Recycling Redemption Centers	AUP		
Outdoor Cafe Seating		Quick and Full-Service Restaurants only	

Page **71** of **105** 

Γ

٦

### DRAFT ZONING ORDINANCE AMENDMENTS TO SUPPORT SMALL BUSINESSES

Table 23E.60.030				
Use and Required Permits				
Use	se Classification Special Requirements (if any)			
When seating not abutting R- District	ZC			
When seating abutting R- District	AUP			
Combination Commercial/Reside	ential Uses			
Live/Work Units				
Not requiring a UP under Chapter <u>23E.20</u>	ZC			
Requiring a UP under Chapter <u>23E.20</u>	UP(PH)			
Mixed Use Developments (Residential/Commercial)	UP(PH)	Subject to Section 23E.60.070.E		
Uses Incidental to a Permitted U	se			
Amusement Devices (up to three)	UP(PH)			
Food or Beverage for Immediate Consumption	UP(PH)			
Live Entertainment		Also subject to the limitations under Section 23E.60.060.D.2		
Unamplified	ZC			
Amplified	AUP			
Manufacturing Uses	AUP			
Storage of Goods (over 25% of gross floor area)	AUP			

Page **72** of **105** 

٦

### DRAFT ZONING ORDINANCE AMENDMENTS TO SUPPORT SMALL BUSINESSES

Table 23E.60.030				
Use and Required Permits				
Use	Classification	Special Requirements (if any)		
Wholesale Activities	AUP			
Uses Permitted in Residential Di	stricts	_		
Accessory Dwelling Unit in compliance with Section <u>23C.24.050</u>	ZC			
Accessory Dwelling Unit that does not comply with requirements under Section <u>23C.24.050</u>	AUP	Subject to making applicable findings in Section 23C.24.070		
Accessory Uses and Structures	Per R-3 District	See Table <u>23D.36.030</u>		
Accessory Buildings and Structures with Urban Agriculture	zc	23C.26, 23D.08.010, 23D.08.020, 23D.08.050, and 23D.08.060		
Child Care Centers	UP(PH)			
Clubs, Lodges	Prohibited			
Community Centers	UP(PH)			
Dwelling Units, subject to R-3 Standards	UP(PH)	Standards may be modified under Section 23E.60.070.F		
Group Living Accommodations, subject to R-3 Standards	UP(PH)	Standards may be modified under Section <u>23E.60.070</u> .F		
Hospitals	Prohibited			

Page **73** of **105** 

		Table 23E.60.030		
	Use	and Required Permits		
Use	Classification	Special Requirements (if any)		
Hotels, Residential, including Single Room Occupancy (SRO) Hotels	UP(PH)			
Libraries	UP(PH)	Subject to parking requirements; see Section 23E.60.080		
Nursing Homes	UP(PH)	Subject to parking requirements; see Section <u>23E.60.080</u>		
Parks and Playgrounds	ZC			
Public Safety and Emergency Services	UP(PH)			
Religious Assembly Uses	UP(PH)			
Schools, Public or Private	UP(PH)			
Senior Congregate Housing		Change of use from an existing dwelling unit		
Six or fewer persons	ZC			
Seven or more persons	AUP			
New Construction	UP(PH)			
Miscellaneous Uses				
Automatic Teller Machines	Prohibited	When not a part of a Retail Financial Service		
Cafeteria, Employee or Residential	UP(PH)			
Cemeteries, Crematories, Mausoleums	Prohibited			
Columbaria	AUP	Allowed with a ZC if incidental to a Community and Institutional Use, limited to 400 niches, no more than 5% of the subject property area, and located within the main building		

Table 23E.60.030				
	Use	and Required Permits		
Use	Classification	Special Requirements (if any)		
Circus or Carnival	UP(PH)			
Commercial Excavation	UP(PH)	Including earth, gravel, minerals, or other building materials including drilling for, or removal of, oil or natural gas		
Dry Cleaning and Laundry Plants	Prohibited			
Emergency Shelter		See Chapter 23C.10.		
Up to 25 beds	ZC			
More than 25 beds	UP(PH)			
Kennels or Pet Boarding	Prohibited			
Laboratories, Testing	Prohibited	Except medical office laboratories		
Mortuaries	Prohibited			
Public Utility Substations, Tanks	UP(PH)			
Radio, Television or Audio/Sound Recording and/or Broadcast Studios	UP(PH)			
Wireless Telecommunications Facilities				
Microcell Facilities, Modifications to Existing Sites, and Additions to Existing Sites When the Site Is Not Adjacent to a Residential District	AUP	Subject to the requirements and findings of Section 23C.17.100		

DRAFT ZONING ORDINANCE AMENDMENTS TO SUPPORT SMA	LL BUSINESSES

Table 23E.60.030				
	Use	and Required Permits		
Use	Classification	Special Requirements (if any)		
All Other Telecommunication Facilities	UP(PH)	Subject to the requirements and findings of Section <u>23C.17.100</u>		
Urban Agriculture		<u>23C.26</u>		
Low-Impact Urban Agriculture (LIUA) High-Impact Urban	ZC			
Agriculture (HIUA)				
Legend:				
ZC – Zoning Certificate AUP – Administrative Use	*Change of Use of floor area <del>between <u>over</u> 2,000 <del>and 3,000</del> sq. ft. shall require an AUP<del>; over 3,000 sq. ft. shall require a UP(PH)</del></del>			
Permit UP(PH) – Use Permit, public	**Change of Use of floor area over 3,000 sq. ft. shall require an AUP UP(PH)			
hearing required Prohibited – Use not permitted				

188 B. Any use not listed that is compatible with the purposes of the C-SO District shall be permitted subject to

189 securing an Administrative Use Permit. Any use that is not compatible with the purposes of the C-SO District

shall be prohibited.

#### 191 23E.60.060 Use Limitations\*

- 192 D. Adult-oriented Businesses are not permitted, as the entire District is within the location limitations of
- 193 Section 23E.16.030. Amusement Arcades and Non-Chartered Financial Institutions are not permitted in this
- 194 District. Live/Work Uses shall be subject to the requirements of Chapter <u>23E.20</u>, in addition to the requirements
- 195 of this District. Alcoholic Beverage Service uses, except as provided for below, are not permitted:
- 196 1. No on-premises service and consumption of distilled alcoholic beverages shall be allowed except in
- 197 full service restaurants with seated food service, and subject to obtaining a Use Permit.
- 198 23E.60.080 Parking -- Number of Spaces

Page **76** of **105** 

Page 77 of 105

#### DRAFT ZONING ORDINANCE AMENDMENTS TO SUPPORT SMALL BUSINESSES

- B. The district minimum standard parking requirement for commercial floor area is two spaces per 1,000
- square feet of gross floor area. Uses listed in Table <u>23E.60.080</u> shall meet the requirements listed or the district
- 201 minimum, whichever is more restrictive, for newly constructed floor area or changes of use.

Table 23E.60.080 Parking Required			
Use	Number of spaces		
Libraries	One per 500 sq. ft. of floor area that is publicly accessible		
Medical Practitioner Offices	One per 300 sq. ft. of floor area		
Quick or Full Service Restaurants	One per 300 sq. ft. of floor area		
Residential Uses, Nursing Homes	Refer to R-3 Standards, Section 23D.36.080		

202

203

Page **77** of **105** 

## 204 **C-W**

#### 205 23E.64.030 Uses Permitted

- A. The following table sets forth the Permit required for each listed item. Each use or structure shall be
- 207 subject to a Zoning Certificate (ZC), an Administrative Use Permit (AUP), a Use Permit approved after a public
- 208 hearing (UP(PH)) or is prohibited.

Table 23E.64.030					
		Use ar	nd Required	Permits	
Use	Permits R	equired to	Establish,	Special Requirements	
000	Expand or	r Change I	Use (sq. ft.)	(if any)	
Retail Sales					
Retail uses as defined in Su	ıb-title <u>23F</u> , e	except othe	erwise listed.		
	Under	3,500-	7,500 or		
	3,500	7,500	more		
All Retail Sales Uses,	ZC	AUP	UP(PH)**	**Except when part of a combination	
except those specified				commercial/residential use; see Mixed Use	
below				Development heading	
Alcoholic Beverage Retail		UP(PH)	•	Includes sale for off-site consumption at restaurants	
Sales, including liquor					
stores and wine shops					
Firearm/Munitions		UP(PH)		Prohibited on any property devoted to residential	
Businesses				use	
Pawn Shops, including		UP(PH)			
Auction Houses					
Smoke Shops	UP(PH) F			Prohibited if within 1,400 feet of a school or public	
	park				
Personal and Household Services					

Page **78** of **105** 

٦

### DRAFT ZONING ORDINANCE AMENDMENTS TO SUPPORT SMALL BUSINESSES

Table 23E.64.030					
Use and Required Permits					
Use		-	o Establish, Use (sq. ft.)	Special Requirements (if any)	
	Under 3,000	3,000- 5,000	5,000 or more		
All Personal/Household Services, except as specified below	ZC	AUP	UP(PH)	As defined in Sub-title <u>23F</u> , unless otherwise specified	
Laundromats and Cleaners	AL	JP	UP(PH)	Dry Cleaning plants prohibited	
Veterinary Clinics		UP(PH)			
Office Uses					
Office uses other than banks	prohibited	on ground	floors in des	signated nodes.	
	Under 3,000	3,000- 5,000	5,000 or more		
All Office Uses, except those specified below	ZC	AUP	UP(PH)		
Business Support Services	ZC	AUP	UP(PH)	See definition in Sub-title F for permitted uses	
Financial Services, Retail (Banks)		AUP			
Medical Practitioners, including Holistic Health and Mental Health Practitioners	ZC	AUP	UP(PH)	Subject to parking requirements under Section <u>23E.64.080</u> .F	
Non-Chartered Financial Institutions	UP(PH)			Subject to additional requirements; see Section <u>23E.16.080</u>	
Food and Alcohol Service, Lodging, Entertainment, and Assembly Uses					

Page **79** of **105** 

F

Table 23E.64.030				
Use and Required Permits				
Use	Use Expand or Change Use (sq. ft.) (if any)			
Adult-oriented Businesses	UP(PH)	Prohibited on lots with frontage on San Pablo Ave. Other locations subject to distance requirements of Section <u>23E.16.030</u>		
Alcoholic Beverage Service of beer and wine incidental to <u>seated</u> food service <del>at</del> <del>quick and full service</del> <del>restaurants</del>	AUP ZC	For on-site consumption only		
Alcoholic Beverage Service	UP(PH)	Including Bars, Cocktail Lounges and Taverns. Also includes service of distilled spirits incidental to food service		
Amusement Device Arcades	UP(PH)	Subject to additional requirements; see Section <u>23E.16.050</u>		
Commercial Recreation Center <u>Under 5,000 s.f.</u> <u>Between 5,00010,000</u> <u>s.f.</u> <u>Over 10,000 s.f.</u>	UP(PH) ZC AUP UP(PH)	Outdoor use requires UP(PH)		
Dance, Exercise, Martial Arts and Music Studios	ZC	UP(PH) if 7,500 or more sq. ft.		
Entertainment Establishments	UP(PH)	Includes Nightclubs		
Food Service Establishments				

ſ

٦

Table 23E.64.030					
Use and Required Permits					
Use	Permits Required to Establish,	Special Requirements			
	Expand or Change Use (sq. ft.)	(if any)			
Carry Out Food Service	AUP	Food service drive-through prohibited on San Pablo.			
Stores		See Section <u>23E.64.040</u> .C and E. Also see			
Under 1,500 s.f.	ZC	Section <u>23E.64.090</u> .H for special findings			
Over 1,500 s.f.	AUP				
Quick Service Restaurants	AUP	Food service drive-through prohibited on San Pablo.			
<del>Under 1,500 s.f.</del>	<del>ZC</del>	See Section <u>23E.64.040</u> .C and E. Also see			
		Section <u>23E.64.090</u> .H for special findings			
Full Service Restaurants	-	Subject to additional parking requirements; see			
Under 1,500 s.f.	ZC	Section <u>23E.64.080</u> .F			
<del>1,501-2,500 s.f.</del>	AUP				
<del>Over 2,501 s.f.</del>	<del>UP(PH)</del>				
Group Class Instruction for	ZC				
Business, Vocational, or					
Other Purposes					
Gyms and Health Clubs	ZC	UP(PH) if 7,500 or more sq. ft.			
Hotels, Tourist, including	UP(PH)	Subject to parking requirements; see			
Inns, Bed and Breakfasts,		Section <u>23E.64.080</u> .F			
and Hostels					
Motels, Tourist	UP(PH)	Subject to parking requirements; see			
		Section <u>23E.64.080</u> .F			
Theaters, including Motion	UP(PH)				
Pictures and Stage					
Performance					

٦

### DRAFT ZONING ORDINANCE AMENDMENTS TO SUPPORT SMALL BUSINESSES

Table 23E.64.030							
Use and Required Permits							
Use		Permits Required to Establish, Special Requirements					
	Expand o	r Change Use (sq. ft.)	(if any)				
Automobile and Other Vehic	cle Oriented	Uses					
On lots with frontage on Sa	n Pablo Ave	nue, changes of use fro	om uses other than Automobile and Other Vehicle				
Oriented Uses prohibited, a	s provided ir	Section <u>23E.64.060</u> .E	. Auto parts sales is a retail use.				
	Less than	Either 5,000 or more					
	5,000 sq.	sq. ft. of floor area;					
	ft. floor	or 10,000 or more					
	area and	sq. ft. of lot area					
	less than						
	10,000						
	sq. ft. of						
	lot area						
Automobile and Truck	AUP	UP(PH)	Prohibited in designated nodes				
Rentals							
Automobile Repair and	AUP	UP(PH)					
Service, including Parts							
Service							
Automobile Restoration,	AUP	UP(PH)					
Antique and Classic Cars							
Automobile Sales	AUP	UP(PH)					
Automobile Used Car		UP(PH)	Prohibited in designated nodes unless principally in				
Establishments		buildings					
Automobile Washes,		UP(PH)	Prohibited in designated nodes				
Mechanical or Self-Service			_				

Page 82 of 105

Table 23E.64.030 Use and Required Permits					
Automobile Wrecking Establishments	Prohibited				
Gasoline/Automobile Fuel Stations	UP(PH)				
Motorcycle Stores, including Sales, Parts and/or Service	UP(PH)				
Recreational Vehicle and Trailers Sales and Rental, including Boats	AUP	UP(PH)			
Tire Sales/Service Stores	UP(PH)		Prohibited in designated nodes; see Section <u>23E.64.050</u> .C		
Parking, Outdoor and Exteri	or Service V	/indow Uses			
Activities or Storage outside of a building When not abutting R-		AUP	Activities must be permitted or incidental to		
District and using 10,000 sq. ft. or less of lot area			permitted use in the District		
When abutting R-District or 10,000 sq. ft. of lot area or more	UP(PH)				
Automatic Teller Machines	AUP		Exterior and when part of a Retail Financial Service		
Drive-in uses	Prohibited		Providing service to customers in their cars		

Page **83** of **105** 

Table 23E.64.030					
Use and Required Permits					
Use	Permits Required to Establish, Expand or Change Use (sq. ft.)				
Open Air Markets	UP(PH)	Prohibited in designated nodes. See Section <u>23E.64.050</u> .C			
Parking Lots					
10 or fewer spaces	AUP				
11 or more spaces	UP(PH)				
Recycling Redemption Centers	AUP				
Outdoor Cafe Seating		Quick and Full-Service Restaurants only			
When seating not abutting R-District	ZC				
When seating abutting R-District	AUP				
Combination Commercial/R	esidential and other Mixed Uses				
	: Unit, including both residential and ome cases; see Chapter <u>23E.20</u> .	d non-residential space, shall be not less than 800 sq			
Live/Work Units					
9 or fewer	AUP	If not changed from a dwelling unit			
10 or more	UP(PH)	And/or if changed from a dwelling unit			
Mixed Use Developments					
Incorporating residential and retail; where the	AUP if less than 20,000 sq. ft. floor area				

Page 84 of 105

Table 23E.64.030				
	Use and Required Permits			
Use	Permits Required to Establish,	Special Requirements		
	Expand or Change Use (sq. ft.)	(if any)		
retail space comprises at	UP(PH) if 20,000 sq. ft. or more			
least 15% but not more	floor area			
than 33% of the floor				
area				
Other Mixed Use	ZC if less than 5,000 sq. ft.	AUP if 5,000-9,000 sq. ft.		
Developments				
incorporating residential				
use and other permitted				
uses				
Uses Incidental to a Permitte	ed Use			
Amusement Devices (up to	AUP			
3)				
Food or Beverage for	ZC			
Immediate Consumption				
Live Entertainment				
Unamplified	ZC			
Amplified	UP(PH)	See performance standards in		
		Section <u>23E.64.070</u> .E		
Storage of Goods (over	AUP			
25% of gross floor area)				
Residential and Related Use	25			
Accessory Dwelling Unit in	ZC			
compliance with				
Section <u>23C.24.050</u>				

Г

٦

#### DRAFT ZONING ORDINANCE AMENDMENTS TO SUPPORT SMALL BUSINESSES

Table 23E.64.030			
Use and Required Permits			
Use	Permits Required to Establish, Expand or Change Use (sq. ft.)		
Accessory Dwelling Unit that does not comply with	AUP	Subject to making applicable findings in Section 23C.24.070	
requirements under Section <u>23C.24.050</u>			
Additions, Major Residential	AUP	See definition in Sub-title <u>23F</u> . Subject to required finding under Section <u>23E.64.090</u> .G	
Short-Term Rental	ZC	Subject to requirements of Chapter 23C.22	
Child Care; Family Day Care			
Small Family Day Care Homes of 8 or fewer children	ZC		
Large Family Day Care Homes of 9 to 14 children	AUP		
Child Care Centers	UP(PH)		
Clubs, Lodges	UP(PH)		
Community Care Facilities/Homes	zc		
Community Centers	UP(PH)		
Dwelling Units	UP(PH)	Subject to Development Standards under Section 23E.64.070	

Page 86 of 105

Table 23E.64.030			
Use and Required Permits			
Use	Permits Required to Establish, Expand or Change Use (sq. ft.)		
Group Living	UP(PH)	Subject to Development Standards under	
Accommodations		Section <u>23E.64.070</u>	
Home Occupations			
Low Impact	ZC	If the requirements of Section <u>23C.16.020</u> are met	
Moderate Impact,	AUP	Subject to the requirements of	
teaching-related		Section <u>23C.16.030</u> .A	
Moderate Impact	UP(PH)	Subject to the requirements of	
		Section <u>23C.16.030</u> .B	
Hospitals	UP(PH)	Subject to parking requirements; see	
		Section <u>23E.64.080</u> .F	
Hot Tubs, Jacuzzis, Spas	AUP	See Section 23D.08.070.C	
Hotels, Residential,	UP(PH)		
including Single Room			
Occupancy (SRO)			
Libraries	UP(PH)	Subject to parking requirements; see	
		Section <u>23E.64.080</u> .F	
Nursing Homes	UP(PH)		
Parks and Playgrounds	AUP		
Public Safety and	UP(PH)		
Emergency Services			
Religious Assembly Uses	AUP		
Schools, Public or Private	UP(PH)		

Table 23E.64.030			
Use and Required Permits			
Use	Permits Required to Establish, Expand or Change Use (sq. ft.)		
Senior Congregate Housing Six or fewer persons Seven or more persons New Construction	ZC AUP UP(PH)	Changes of use from an existing dwelling unit	
All other Residential Accessory Structures and Uses not listed	Per R-3 District	See Table <u>23D.36.030</u>	
Accessory Buildings and Structures with Urban Agriculture	ZC	<u>23C.26, 23D.08.010, 23D.08.020, 23D.08.050,</u> and <u>23D.08.060</u>	
Miscellaneous Uses			
Automatic Teller Machines	AUP	When not part of a Retail Financial Service	
Cafeteria, Employee or Residential	AUP		
Cemeteries and Mausoleums	Prohibited		
Columbaria	AUP	Allowed with a ZC if incidental to a Community and Institutional Use, limited to 400 niches, no more than 5% of the subject property area, and located within the main building	
Circus or Carnival	UP(PH)	Prohibited in designated nodes. See Section 23E.64.050.C	

Page **88** of **105** 

Table 23E.64.030 Use and Required Permits			
			Use
Commercial Excavation	Prohibited	Including earth, gravel, minerals or other building materials including drilling for, or removal of, oil or natural gas	
Dry Cleaning and Laundry Plants	Prohibited		
Emergency Shelter		See Chapter <u>23C.10</u> .	
Up to 25 beds	ZC		
More than 25 beds	UP(PH)		
Kennels or Pet Boarding	UP(PH)	Prohibited on ground floor in designated node	
Laboratories, Commercial Physical or Biological	Prohibited	See Section <u>23E.64.030</u> .C	
Laboratories, Testing	AUP if less than 10,000 sq. ft. UP(PH) if more than 10,000 sq. ft.		
Mortuaries and Crematories	UP(PH)		
Public Utility Substations, Buildings, Tanks	UP(PH)	Prohibited in designated node. See Section <u>23E.64.050</u> .C	
Radio, Television, or Audio/Sound Recording and/or Broadcast Studios	UP(PH)	Prohibited on ground floor in designated node. See Section <u>23E.64.050</u> .C	
Wireless Telecommunications Facilities			

Page 89 of 105

Table 23E.64.030			
Use and Required Permits			
Use Expand or Change Use (sq. ft.) (if any)			
Microcell Facilities, Modifications to Existing Sites, and Additions to Existing Sites When the Site Is Not Adjacent to a Residential District	AUP	Subject to the requirements and findings of Section 23C.17.100	
All Other Telecommunication Facilities	UP(PH)	Subject to the requirements and findings of Section 23C.17.100	
Urban Agriculture		<u>23C.26</u>	
Low-Impact Urban Agriculture (LIUA)	ZC		
High-Impact Urban Agriculture (HIUA)	ZUP		
Light Manufacturing and Wh	olesale Trade Uses		
Manufacturing uses prohibite	ed on ground floors in designated r	nodes. See Section 23E.64.050.C	
Light Manufacturing and Wholesale Trade Uses			
5,000 or less sq. ft.	AUP		
5,000 sq. ft. or more	UP(PH)		
All Other Manufacturing Uses	UP(PH)		

Page **90** of **105** 

Table 23E.64.030			
		Use and Required	Permits
Use Expand or Change Use (sq. ft.) (if any)			
Warehouses or Storage (including Mini-storage Warehouses)	Prohibited		
Legend:			
ZC – Zoning Certificate UP(PH) – Use Permit, public hearing required		, public hearing required	
AUP – Administrative Use F	AUP – Administrative Use Permit Prohibited – Use not permitted		

#### 209 23E.64.080 Off-Street Parking and Loading Requirements

- 210 B. The district minimum standard parking requirement for commercial floor area is two spaces per 1,000
- square feet of gross floor area. Uses listed in Table <u>23E.64.080</u> shall meet the requirements listed, for newly
- 212 constructed floor area or changes of use, except as otherwise modified in this subsection, and Subsections F
- through I below.

г

Table 23E.64.080		
	Parking Required*	
Use	Number of spaces	
Dormitories, Fraternity	One per each five residents; plus one for manager	
and Sorority Houses,	S,	
Rooming and Boarding	and Boarding	
Houses and Senior		
Congregate Housing		
Dwelling Units	One per unit, except as modified by provisions for shared parking in	
	Section 23E.64.080.G; 75% less for Seniors (see below)	
Hospitals	One per each four beds; plus one per each three employees	

Page **91** of **105** 

Г

#### DRAFT ZONING ORDINANCE AMENDMENTS TO SUPPORT SMALL BUSINESSES

Table 23E.64.080		
	Parking Required*	
Use	Number of spaces	
Hotels	One per each three guest/sleeping rooms or suites; plus one per each three employees	
Libraries	One per 500 sq. ft. of floor area that is publicly accessible	
Live/Work Units	One per unit, provided, however, that if any workers and/or clients are permitted in any work area, there shall be one additional parking space for the first 1,000 sq. ft. of work area, one further parking space for each additional 750 sq. ft. and subject to any additional requirements for parking pursuant to Section <u>23E.20.040</u> .B	
Manufacturing uses (assembly, production, storage and testing space only)	One per 1,000 sq. ft. of floor area	
Medical Practitioner Offices	One per 300 sq. ft. of floor area	
Motels	One per each guest/sleeping room; plus one space for owner or manager**	
<del>Quick or Full Service</del> <del>Restaurants</del>	One per 300 sq. ft. of floor area	
Wholesale Trade	One per 1,000 sq. ft. of floor area	
*See Subsection J for substitutions of up to 10% with bicycle/motorcycle parking **Required parking shall be on the same lot as the building it serves		

#### 214 23E.64.090 Findings

- 215 H. Before approving a Use Permit for a Carry Out Food Store or Quick Service Restaurant on a lot with
- 216 frontage on San Pablo Avenue, the Zoning Adjustments Board shall make the findings contained in
- 217 Section <u>23B.32.040</u> as well as the findings that:
- 218 1. The project does not conflict with the goals and policies of the C-W District; and

Page **92** of **105** 

219	2. The location, size, appearance and signage of the proposed use will not adversely affect the San
220	Pablo Avenue Corridor; and
221	3. The project supports pedestrian-oriented development; and
222	4. The project is designed to protect the residential character of surrounding neighborhoods from the
223	adverse impacts of fast food development, including, but not limited to: increased traffic, litter, and noise.
224	5. For projects which include construction of new buildings, the board shall also make the findings that
225	the project design:
226	a. Provides intensity of development which does not underutilize the property; especially at or
227	near intersections of major streets; and
228	b. Provides pedestrian scale and siting; and
229	c. Incorporates continuity in street facades. (Ord. 6675-NS § 3, 2002: Ord. 6478-NS § 4 (part),
230	<del>1999)</del>

231

Page **93** of **105** 

# 232 **C-DMU**

Г

#### 233 23E.68.030 Uses Permitted

- A. The following table identifies permitted, permissible, and prohibited uses and sets forth the Permit required
- for each allowed use. Each use and structure shall be subject to either a Zoning Certificate (ZC), an
- 236 Administrative Use Permit (AUP), a Use Permit approved after a Public Hearing (UP/PH), or is prohibited. Uses
- 237 within the Downtown Arts District Overlay area (ADO) are also subject to Section <u>23E.68.040</u>.

Table 23E.68.030			
	Use and F	Required Permits	
Use	Classification	Special Requirements	
Retail Sales	•		
All Retail Sales Uses, except those listed below	zc	As defined in Sub-title 23F, except otherwise listed	
Alcoholic Beverage Retail Sales, including liquor stores and wine shops	UP(PH)	Includes sale for off-site consumption at restaurants	
Department Stores Under 10,000 s.f.	AUP ZC		
Firearm/Munitions Businesses	Prohibited		
Pawn Shops, including Auction Houses	UP(PH)		
Pet Stores, including Sales and Grooming of Animals (but not Boarding)	UP(PH)		
Smoke Shops	Prohibited		
Personal and Household Services			

Page **94** of **105** 

#### DRAFT ZONING ORDINANCE AMENDMENTS TO SUPPORT SMALL BUSINESSES

Table 23E.68.030			
	Use and R	Required Permits	
Use Classification		Special Requirements	
All Personal and Household	ZC	As defined in Sub-title 23F, except those otherwise listed	
Services, except those listed below		(does not include Massage)	
Laundromats	UP(PH)		
Veterinary Clinics	UP(PH)	Including Pet Hospitals	
Offices		_	
Financial Services, Retail (Banks)	AUP	Within the Arts District Overlay, see Section 23E.68.040	
Under 7,500 s.f.	ZC		
Within the A.D.O.	AUP		
Insurance Agents, Title Companies,	ZC	Subject to additional requirements; see	
Real Estate Agents, Travel Agents		Section <u>23E.68.060</u> .E	
Within the A.D.O.	AUP	Within the Arts District Overlay, see Section 23E.68.040	
Medical Practitioners	ZC	Including Holistic Health and Mental Health Practitioners	
Within the A.D.O.	AUP	Within the Arts District Overlay, see Section 23E.68.040	
Non-Chartered Financial Institutions	Prohibited		
Other Professionals and	ZC	Subject to additional requirements; see	
Government, Institutions, Utilities		Section <u>23E.68.060</u> .E	
Within the A.D.O.	AUP	Within the Arts District Overlay, see Section <u>23E.68.040</u>	
Food and Alcohol Service, Lodging, Entertainment, and Assembly Uses			
Adult-Oriented Businesses	UP(PH)	Subject to additional requirements; see Section 23E.16.030	
		Prohibited on Public Serving Frontages	
Alcoholic Beverage Service of beer	AUP	For on-site consumption only	
and wine incidental to <u>seated</u> food	<u>ZC</u>		

Page **95** of **105** 

#### DRAFT ZONING ORDINANCE AMENDMENTS TO SUPPORT SMALL BUSINESSES

Table 23E.68.030					
Use and Required Permits					
Use Classification Special Requirements					
service <del>at quick and full service</del> r <del>estaurants</del>					
Alcoholic Beverage Service, including Bars, Cocktail Lounges, and Taverns	UP(PH)	Includes service of distilled spirits incidental to food service.			
Amusement Device Arcades	UP(PH)	Subject to additional requirements; see Section 23E.16.050			
Commercial Recreation Center Under 5,000 s.f.	ZC	Outdoor use requires UP(PH)			
Between 5,00010,000 s.f.	AUP				
Over 10,000 s.f.	UP(PH)				
Dance, Exercise, Martial Arts and Music Studios	ZC				
Entertainment Establishments	UP(PH)	Including Nightclubs			
Food Service Establishments:					
Carry Out Food Service Stores	AUP	Within the Arts District Overlay, see Section 23E.68.040			
Under <del>2,000</del>	ZC	See Alcoholic Beverage Service above			
<u>Over 4,000 s.f.</u>	AUP				
Within the A.D.O.	AUP				
Quick Service Restaurants	AUP	See Alcoholic Beverage Service above			
Under 2,000 s.f.	<del>ZC</del>				
Full Service Restaurants	AUP	See Alcoholic Beverage Service above			
<del>Under 4,000 s.f.</del>	<del>ZC</del>				

Page **96** of **105** 

#### DRAFT ZONING ORDINANCE AMENDMENTS TO SUPPORT SMALL BUSINESSES

Table 23E.68.030						
	Use and Required Permits					
Use Classification Special Requirements						
Group Class Instruction for Business, Vocational or Other Purposes	ZC	Subject to additional requirements; see Section <u>23E.68.060</u> .E				
Gyms and Health Clubs Under 7,500 s.f.	AUP ZC	Subject to additional requirements; see Section <u>23E.68.060</u> .E				
Hotels, Tourist, including Inns, Bed and Breakfasts and Hostels	UP(PH)					
Motels, Tourist	UP(PH)					
Theaters, including Motion Pictures and Stage Performance	AUP					
Automobile and Other Vehicle-Oriente	ed Uses					
Automobile Parts Stores	Prohibited					
Automobile Repair and Service	Prohibited					
Automobile Sales and Rentals, and motorcycle stores	UP(PH)					
Automobile Washes, Mechanical or Self-Service	Prohibited					
Automobile Wrecking Establishments	Prohibited					
Gasoline/Automobile Fuel Stations	Prohibited					
Recreational Vehicle and Trailers Sales and Rental	Prohibited	Including Boats				
Tire Sales/Service Stores	Prohibited					

#### DRAFT ZONING ORDINANCE AMENDMENTS TO SUPPORT SMALL BUSINESSES

Table 23E.68.030						
Use and Required Permits						
Use Classification Special Requirements						
Parking, Outdoor and Exterior Service	Window Uses					
Activities or Storage Outside of a						
building:						
When not abutting R-District	AUP					
When abutting R-District	UP(PH)					
Drive-in uses	Prohibited					
Surface Parking Lots:						
Eight (8) or fewer Off-street	AUP					
Parking Spaces						
More than eight (8) Off-street	Prohibited					
Parking Spaces						
Parking Structures	UP(PH)					
Recycling Redemption Centers	AUP					
Outdoor Cafe Seating		Quick and Full-Service Restaurants only				
When seating not abutting R-	ZC					
District						
When seating abutting R-District	AUP					
Combination Commercial/Residential	Uses					
Live/Work Units						
Not requiring a UP under	ZC					
Chapter 23E.20						
Requiring a UP under	UP(PH)					
Chapter 23E.20						

Page **98** of **105** 

Table 23E.68.030						
Use and Required Permits						
Use Classification Special Requirements						
Mixed Use Developments (e.g.	UP(PH)	Subject to additional requirements; see				
Residential/Commercial; Hotel/Other		Section <u>23E.68.060</u> .F				
Commercial; Office/Other		Subject to Section 23E.68.070				
Commercial)						
Uses Incidental to a Permitted Use						
Amusement Devices (up to three)	AUP					
Food or Beverage for Immediate	ZC					
Consumption						
Live Entertainment						
Unamplified	ZC					
Amplified	AUP					
Manufacturing Uses	AUP					
Storage of Goods (over 25% of	AUP					
gross floor area)						
Wholesale Activities	AUP					
Uses Permitted in Residential Districts	3					
Accessory Dwelling Unit in	ZC					
compliance with Section 23C.24.050						
Accessory Dwelling Unit that does	AUP	Subject to making applicable findings in Section 23C.24.070				
not comply with requirements under						
Section 23C.24.050						
Accessory Uses and Structures	As per R-5	See Table <u>23D.44.030</u>				
	District					

Page **99** of **105** 

Table 23E.68.030					
Use and Required Permits					
Use Classification Special Requirements					
Accessory Buildings and Structures with Urban Agriculture	zc	23C.26, 23D.08.010, 23D.08.020, 23D.08.050, and <u>23D.08.060</u>			
Short-Term Rental	ZC	Subject to requirements of Chapter 23C.22			
Child Care Centers	AUP				
Clubs, Lodges	UP(PH)				
Community Centers	UP(PH)				
Dwelling Units, including multifamily developments	UP(PH)	Subject to the standards under Section <u>23E.68.060</u> .F			
Group Living Accommodations subject to R-3 Standards	UP(PH)	Subject to the standards under Section <u>23E.68.060</u> .F			
Hospitals	UP(PH)				
Hotels, Residential, including Single Room Occupancy (SRO) Hotels	UP(PH)	Subject to Section <u>23E.68.060</u> .F			
Libraries	UP(PH)				
Nursing Homes	UP(PH)				
Parks and Playgrounds	ZC				
Public Safety and Emergency Services	UP(PH)				
Religious Assembly Uses	UP(PH)				
Schools, Public or Private	UP(PH)				
Senior Congregate Housing		Change of use of an existing dwelling unit			
Six or fewer people	ZC				

٦

#### DRAFT ZONING ORDINANCE AMENDMENTS TO SUPPORT SMALL BUSINESSES

Table 23E.68.030							
Use and Required Permits							
Use Classification Special Requirements							
Seven or more persons	AUP						
New Construction	UP(PH)	Subject to Section 23E.68.070					
Miscellaneous Uses							
Automatic Teller Machines When not a Part of a Retail Financial Service							
Exterior	UP(PH)						
Interior	AUP						
Cafeteria, Employee or Residential	UP(PH)						
Cemeteries, Crematories, Mausoleums	Prohibited						
Columbaria	AUP	Allowed with a ZC if incidental to a Community and Institutional Use, limited to 400 niches, no more than 5% of the subject property area, and located within the main building.					
Circus or Carnival	UP(PH)						
Dry Cleaning and Laundry Plants	UP(PH)						
Emergency Shelter		See Chapter 23C.10.					
Up to 60 beds	ZC						
More than 60 beds	UP(PH)						
Kennels or Pet Boarding	Prohibited						
Laboratories, Testing	AUP						
Mortuaries	UP(PH)						
Public Utility Substations, Tanks	UP(PH)						

#### DRAFT ZONING ORDINANCE AMENDMENTS TO SUPPORT SMALL BUSINESSES

Table 23E.68.030 Use and Required Permits				
Radio, Television or Audio/Sound				
Recording Studios	AUP			
Broadcast Studios	UP(PH)			
Warehouses or Storage including Mini-storage Warehouses	UP(PH)			
Wireless Telecommunications Facilities		Subject to the requirements and findings of Section 23C.17.100		
Microcell Facilities, Modifications to Existing Sites, and Additions to Existing Sites When the Site Is Not Adjacent to a Residential District	AUP			
All Other Telecommunication Facilities	UP(PH)	Subject to the requirements and findings of Section 23C.17.100		
Urban Agriculture		<u>23C.26</u>		
Low-Impact Urban Agriculture (LIUA)	ZC			
High-Impact Urban Agriculture (HIUA)	AUP			
Legend:				
ZC Zoning Certificate				
AUP Administrative Use Permit	]			
UP(PH) Use Permit, public hearing required				

Page **102** of **105** 

#### 238 23E.68.040 Downtown Arts District Overlay

- 239 A. The City Council finds and declares that:
- The purpose of the Downtown Arts District Overlay is to create a core of cultural activities and
   supportive retail and commercial uses which would generate more pedestrian vitality in the downtown,
   promote Berkeley's regional leadership in the arts, and encourage broader economic revitalization of the
   area.
- 244 2. To this end, the use and appearance of ground floor spaces in the Downtown Arts District are 245 important to the success of the City's plans for the area, since these spaces define the ambiance and 246 character of the area for pedestrians. The types of uses which would enhance the Arts District include 247 ground floor retail uses which would contribute to the cultural vitality of the area, full- and quick-service 248 restaurants seated food service, and uses which provide pedestrian scale and siting. Desirable new 249 development would include projects which fully utilize the development potential of the property and 250 incorporate continuity in street facades. Uses such as food uses with seating, art galleries, bookstores 251 and other culturally compatible and pedestrian-oriented uses will contribute to the area's economic 252 vitality.

253 B. Downtown Arts District Overlay shall be abbreviated as "ADO." Said overlay district shall consist of:

- 1. All buildings with street frontage on Addison Street between Shattuck Avenue and Milvia Street; and
- All buildings with street frontage on the two blocks along the southbound west wing of Shattuck
   Avenue between University Avenue and Center Street, and all addresses on the east side of Milvia
   Street between University Avenue and Center Street.
- 258 3. These proposed boundaries are as set forth in the map on file with the City Clerk and incorporated259 by reference herein.
- 260 C. No new carry out food service store food service establishment exclusively providing food for offsite
- 261 <u>consumption</u> or office use located on the ground floor adjacent to a street frontage may be established
- 262 within the Downtown Arts District Overlay, either as a new use or as a change of use, unless an
- 263 Administrative Use Permit is approved by the Zoning Officer subject to the findings in
- 264 Section 23E.68.090.C. (Ord. 7229-NS § 1 (part), 2012)
- 265 23E.68.090 Findings

Page 103 of 105

266	C. For each Administrative Use Permit obtained under Section <u>23E.68.040</u> .C to allow a <u>new food service</u>
267	establishment carry out food service store exclusively providing food for offsite consumption or ground floor
268	office use within the Downtown Arts District Overlay, the Zoning Officer must find that:
269	1. The project meets the purposes of the Arts Overlay District as set forth in Section <u>23E.68.040</u> ; and
270	2. The location, size, type, appearance, and signage of the proposed use will:
271	a. Animate and enhance the pedestrian experience on the street; and
272	b. Be generally open to the public evenings and on weekends, whenever practicable
273	
274	Section 23E.98.050 Definitions
275	The following definitions are applicable only in the Civic Center District Overlay:
276	Live Performance Theatre: An establishment that has a permanent stage for the presentation of live
277	performances and entertainment and which contains an audience viewing hall or room with fixed seats.
278	Museum: A non-profit, permanent institution in the service of society and its development, open to the
279	public, which acquires, conserves, researches, communicates and exhibits the tangible and intangible
280	heritage of humanity and its environment for the purposes of education, study and enjoyment.
281	Public Market: An open air or enclosed marketplace, including a farmer's market, with multiple owner
282	operated and/or independent merchants selling retail food items and handcrafted goods from local and
283	regional producers, so long as 75% or more of retail space is devoted to the sale of General or
284	Specialized food products and no more than 25% of retail space is devoted to one or more of the
285	following Incidental Uses: owner operated and/or independent-Carry Out Food and/or Quick Service
286	Restaurants food service establishments selling food from local and regional producers and sales of
287	Retail Products from local and regional produce. (Ord. 7370-NS § 1 (part), 2014)
288	

Page **104** of **105** 

289

Page **105** of **105** 

Item 9 Attachment 3 Planning Commission October 3, 2018

# Page 1 of 20



Planning and Development Department Land Use Planning Division

# STAFF REPORT

DATE: July 18, 2018

TO: Members of the Planning Commission

FROM: Alene Pearson, Principal Planner

SUBJECT: Analysis and Options Related to Small Business Support Recommendations

## SUMMARY

On June 20, 2018, the Planning Commission considered a set of six recommendations for Zoning Ordinance modifications that support Berkeley's small businesses (*see Attachment 1: Planning Commission Staff Report*). Recommendations simplify and shorten the permitting process for new and existing small businesses. The Planning Commission considered all recommendations and requested that a Public Hearing be set on July 18, 2018 to review Zoning Ordinance amendments -- to be drafted by staff -- on three of the six recommendations.

While drafting Zoning Ordinance amendments, staff recognized that proposed modifications required further analysis and discussion by the Planning Commission. This report provides analysis of all six recommendations and includes the following information to help inform the Commission's discussion:

- Zoning Ordinance language and tables summarizing zoning regulations;
- Background and analysis of existing zoning regulations; and
- Options for translating recommendations into Zoning Ordinance amendments.

Direction given by the Planning Commission will provide information needed to draft Zoning Ordinance amendments to be considered at a Public Hearing on October 3, 2018.

## BACKGROUND

The six recommendations in this report focus on permitted uses, levels of discretion, parking requirements, and size thresholds for businesses in the commercial districts. Recommendations have been shared with the community as described below.

## Outreach:

The six recommendations discussed in this report were presented to the Planning Commission on June 20, 2018. Prior to that meeting, these ideas were presented by the Planning Department Director and the Economic Development Manager at the Downtown Berkeley Association board meeting on May 24, 2018 and the Telegraph Business District (TBID) board meeting on June 12, 2018. Recommendations were also shared with Berkeley Business District Analysis and Options Related to Small Business Support Recommendations Page 2 of 9

Network (which includes representatives from all of the individual business improvement districts and business associations in Berkeley) on May 24, 2018. Other members of the Economic Development Business Services staff shared and discussed the recommendations in detail with the Solano Business Improvement District (BID) Advisory Board on May 8th 2018, the North Shattuck BID Board on April 19, 2018, with the Gilman Merchants group on June 13, 2018, the Elmwood Merchants Association Meeting (BID Board) at an evening business roundtable on May 17, 2018 and on two occasions at the Lorin Business Association (LBA) first in April of 2018, and again at the group's most recent meeting on June 14, 2018. At the Planning Commission meeting on June 20th, representatives from the TBID, LBA and Bay Area Organization of Black Owned Businesses (BAOBOB) spoke in support of the six recommendations.

## Commercial Districts:

Berkeley's General Plan provides three land use designations that support commercial activities. Within these three designations, there are nine commercial zoning districts as shown in Table 1:

Table 1. General Han Designations and Zohing Ordinance Land Ose Districts					
Land Use Designation Zoning District		District Title			
	C-E	Elmwood Commercial			
	C-N	Neighborhood Commercial			
Neighborhood Commercial	C-NS	North Shattuck Commercial			
	C-SA*	South Area Commercial			
	C-SO	Solano Avenue Commercial			
	C-1	General Commercial			
Avenue Commercial	C-SA*	South Area Commercial			
Avenue Commercial	C-T	Telegraph Avenue Commercial			
	C-W	West Berkeley Commercial			
Downtown C-DMU		Downtown Mixed Use			

Table 1: General Plan Designations and Zoning Ordinance Land Use Districts

\* Portions of the C-SA are included in both the Neighborhood Commercial and Avenue Commercial General Plan designations.

# Permitted Uses:

Each zoning district has a unique set of regulations that pertain to allowable development standards and permitted uses. The Zoning Ordinance Revision Project (ZORP) will develop master use tables and development standard tables across all districts by early 2019 – an effort that could lead to new, uniform standards. In advance of that effort, the recommendations in this report aim to modify certain regulations and simplify definitions in the commercial districts that will provide immediate benefits to Berkley's small business community.

# Levels of Discretion:

All businesses in the City of Berkeley are required to be in conformance with the uses permitted in the Zoning Ordinance. Some uses are allowed by-right and are issued a Zoning Certificate (ZC) without public review or noticing. Other uses require discretionary review and are required to proceed through staff review and/or public review prior to receiving an Administrative Use Permit (AUP) or Use Permit with Public Hearing (UPPH)<sup>1</sup>.

<sup>&</sup>lt;sup>1</sup> Timelines and cost for these different types of land use permits can be found via this link: <u>https://www.cityofberkeley.info/Planning\_and\_Development/Home/Types\_of\_Land\_Use\_Permits.aspx</u>:

Analysis and Options Related to Small Business Support Recommendations Page 3 of 9

## Size Thresholds and Average Commercial Space Sizes:

Table 2 provides average size (in square feet) of commercial spaces in most of the City's commercial zoning districts<sup>2</sup>.

Land Use Designation	Zoning District	Area Covered	Average Size of Commercial Space (square feet)		
	C-E	Elmwood District	1,426		
Neighborhood	C-NS	North Shattuck Avenue	1,520		
Commercial	C-SA	Sacramento Street	1,274		
	C-SO	Solano Avenue	1,237*		
	C-1	University Avenue	2,252		
	C-SA	Lorin District	2,118		
Avenue Commercial	C-SA	South Shattuck Avenue	3,577**		
	C-T	C-T Telegraph Avenue 1,74			
	C-W	San Pablo Avenue	2,879		
Downtown	C-DMU	Downtown	2,314		

## Table 2: Average Size of Commercial Spaces by District

\* Average square footage does not include the former Oaks Theater (~10,447 sq. ft.).

\*\* Value not statistically significant: square footage only provided for 33 of 81 businesses.

Note that Commercial Neighborhood zoning districts generally have an average size of less than 2,000 square feet and Avenue Commercial zoning districts generally have an average size of less than 3,000 square feet. This information can be referred to when considering size thresholds and commercial space sizes discussed in this report.

# DISCUSSION

The Planning Commission considered six recommendations related to permitting processes for small businesses. In this section, each recommendation is presented for discussion with background information that provides context, options to consider, staff's reasoning for option(s), and questions for the Planning Commission to discuss.

## 1. <u>Remove Requirement to Provide Incremental Change in Parking Spaces Associated</u> with a Change of Use in the Commercial Districts

<u>Background:</u> Different commercial uses generate different levels of customer activity. Existing parking requirements were developed to reflect parking needs associated with activity level. The Zoning Ordinance requires new businesses to provide additional parking ("the incremental change in parking") if a proposed use has a higher parking requirement than the prior use. This change is triggered solely by use and does not involve an increase in size of commercial space. If the applicant can't provide additional parking, they can apply for a parking waiver via the AUP process. See Table 3 for details.

<sup>&</sup>lt;sup>2</sup> The City maintains a database of commercial businesses. This database is updated twice annually and is accurate to the extent that field observations, permit records, and information provided to the City by commercial listing services are correct.

Analysis and Options Related to Small Business Support Recommendations Page 4 of 9

Table 3.1 arking Required with change of ose in Existing commercial spaces					
Land Use Designation	Zoning District Parking Required for Medical Practitioners and Medical Offices		Medical Practitioners Quick or Full Service		
	C-E	1 per 500 sq. ft. (if over 6,000 sq. ft.)	1 per 500 sq. ft. (if over 6,000 sq. ft.)	1 per 500 sq. ft. (if over 6,000 sq. ft.)	
Neighborhood	C-N	1 per 300 sq. ft.	1 per 300 sq. ft.	1 per 500 sq. ft.	
Commercial C-NS		1 per 300 sq. ft.	1 per 300 sq. ft.	1 per 500 sq. ft.	
	C-SA	1 per 300 sq. ft.	1 per 300 sq. ft.	1 per 500 sq. ft.	
C-SO		1 per 300 sq. ft.	1 per 300 sq. ft.	1 per 500 sq. ft.	
Avenue	C-1	1 per 300 sq. ft.	1 per 300 sq. ft.	1 per 500 sq. ft.	
Avenue	C-T	NA	NA	NA	
Commercial	C-W	1 per 300 sq. ft.	1 per 300 sq. ft.	1 per 500 sq. ft.	
Downtown	C-DMU	1 per 667 sq. ft.	1 per 667 sq. ft.	1 per 667 sq. ft.	

## Table 3: Parking Required with Change of Use in Existing Commercial Spaces

HYPOTHETICAL EXAMPLE: An existing retail clothing store in a 1,500 square foot commercial space closes. A food service establishment wants to open at this same location with no changes to store area. Per the current code requirements, two additional parking spaces would be required to support the new use. If off-street parking can't be provided, the new business must apply for a "parking waiver" through the AUP process

# Recommended Option 1:

<u>Remove requirement for incremental change in parking associated with change of use in all</u> <u>commercial districts, but leave parking requirements for new floor area unchanged.</u> Reasoning: Most commercial buildings were created without providing off street parking, and the sites typically do not have room to provide parking onsite. Also, it is difficult for businesses to locate additional parking off-site that is not already needed for other uses as required parking. For a new business to open, these conditions leave a parking waiver as the only option to allow a business to open and to comply with the Zoning Ordinance.

**QUESTION FOR PLANNING COMMISSION:** Does this option reflect the desired direction of the Planning Commission? If no, provide alternate option.

# 2. <u>Condense Existing Food Service Categories (Carry Out, Quick Service, and Full</u> <u>Service) into a Single Category (Food Service Establishment)</u>

<u>Background</u>: Currently, food service establishments are categorized as carry out, quick service or full service. These categories were established when the Zoning Ordinance had quotas for types of food service establishments. Quotas are no longer in effect; however, these categories currently have different regulations for parking and for permits. See Attachment 2 (*Food Service Establishment Regulations*) for details.

# Recommended Option 1:

<u>Collapse three food service categories into one category.</u> Food service categories were used to maintain quotas, which are no longer tracked. This option will simplify the Zoning Ordinance, but requires consideration of two additional modifications and may require additional outreach:

Analysis and Options Related to Small Business Support Recommendations Page 5 of 9

<u>Parking Requirements</u>: Quick service and full-service restaurants require 1 parking space per 300 square feet. Carry out food service is subject to the district minimum, which is 1 parking space per 500 square feet. **Creating one food service category requires a decision about which parking requirement to carry forward: 1 space per 300 square feet or 1 space per 500 square feet.** 

Level of Discretion/Size Thresholds: Permits required for food establishments vary by size in C-1, C-DMU, C-T and C-W. For example:

- Quick service restaurants that are greater than 1,500 square feet require a UPPH in the C-T and an AUP in the C-1.
- Full service restaurants require an AUP in the C-1 and C-T if they are greater than 1,500 square feet, an AUP in the C-W if they are between 1,500 and 2,500 square feet, and an AUP in the C-DMU if they are greater than 4,000 square feet.

# Creating one food service category requires a decision about appropriate level of discretion and/or size threshold to carry forward.

# Alternate Option 2:

<u>Collapse restaurant types in C-1, C-N, C-NS, C-SA, C-T and C-SO, maintaining level of</u> <u>discretion associated with commercial space.</u> Reasoning: Collapsing the restaurant classification in these six districts is straightforward: the level of discretion associated with the size of the commercial space is consistent across all three classifications (ZC if less than 1,000 square feet and AUP if greater than 1,000 square feet). This option begins to simplify the code and does not change levels of discretion. The parking requirement question in Recommended Option 1 would still need to be considered.

**QUESTION FOR PLANNING COMMISSION:** Do either of these options – with modifications – reflect the desired direction of the Planning Commission? If no, what other options should be pursued?

# 3. Standardize Change of Use Square Footage Thresholds in Commercial Districts

<u>Background:</u> Change of use in a commercial district can require an increased level of discretion. Level of discretion is based on the existing size of the commercial space. See Table 4 for details. Analysis and Options Related to Small Business Support Recommendations Page 6 of 9

Land Use Designation	Zoning District	Commercial Space (square feet)	Permit Currently Required	Option 1	Option 2
	C-E	under 2,000	ZC	ZC	ZC
Neighborhood	C-N	2,000 - 3,000	AUP	AUP	ZC
Commercial	C-NS C-SO	over 3,000	UPPH	AUP	AUP
	C-1 C-SA	under 3,000	ZC	ZC	ZC
		3,000 - 5,000	AUP	AUP	ZC
		over 5,000	UPPH	AUP	AUP
	Le C-W (uses other	under 3,000	ZC	ZC	ZC
Avenue		3,000 - 5,000	AUP	AUP	ZC
Commercial	than retail)	over 5,000	UPPH	AUP	AUP
	C-W (retail)	under 3,500	ZC	ZC	ZC
		3,500 - 7,500	AUP	AUP	ZC
		over 7,500	UPPH	AUP	AUP
	C-T	NA	NA	NA	NA
Downtown	C-DMU	NA	NA	NA	NA

Table 4: Permits Required with Change of Use in Existing Comn	nercial Spaces
	ici elai opaceo

Note that Neighborhood Commercial zoning districts have lower thresholds than Avenue Commercial zoning districts. Thresholds reflect the average commercial space size per district, as presented in the Background section of this report. Levels of discretion increase as commercial spaces get larger.

HYPOTHETICAL EXAMPLE: A real estate office in the C-N wants to locate in a commercial space previously occupied by a pet store. Per current regulations, the change of use would require a(n):

- ZC if the commercial space is less than 2,000 square feet;
- AUP if the commercial space is 2,500 square feet; or
- UPPH if the commercial space is over 3,000 square feet.

# Recommended Option 1:

Lower the level of discretion associated with a change of use from a UPPH to an AUP in all relevant districts (see bold text in Table 4). Reasoning: This option maintains consistency with the types of projects currently subject to discretionary review, but lowers the level of review to support small businesses. An AUP retains the ability for interested parties to comment on the application and submit an appeal. Add standard conditions of approval as performance standards to the Zoning Ordinance for any use that would be allowed with a ZC.

# Alternate Option 2:

In addition to Recommended Option 1, lower the level of discretion associated with a change of use from an AUP to a ZC in all relevant districts (see bold text in Table 4). Reasoning: This option maintains discretionary review for projects in large<sup>3</sup> commercial spaces and lowers the level of review to support small businesses. An AUP retains the ability for interested parties to

<sup>&</sup>lt;sup>3</sup> The term "large" refers to the third size-tier in the Use and Required Permit tables of the Zoning Ordinance.

Analysis and Options Related to Small Business Support Recommendations Page 7 of 9

comment on the application and submit an appeal. Add standard conditions of approval as performance standards to the Zoning Ordinance for any use that would be allowed with a ZC.

**QUESTION FOR PLANNING COMMISSION:** Do either of these options reflect the desired direction of the Planning Commission? If yes, which one? If not, provide alternate option.

## 4. <u>Reduce the Level of Discretion from a UPPH to an AUP when Establishing a "Use</u> <u>Deemed Compatible" in a Commercial District</u>

<u>Background:</u> The Zoning Officer can approve an unlisted use for a commercial business if that use is deemed compatible with the purposes of the district. The C-N, C-E, C-NS, C-SA and C-SO (all Neighborhood Commercial zoning districts) require a UPPH to initiate this process. See Table 5 for details.

Land Use Designation	Zoning District	Permit Currently Required	Option 1
Neighborhood Commercial	C-E	UPPH	AUP
	C-N	UPPH	AUP
	C-NS	UPPH	AUP
	C-SA	UPPH	AUP
	C-SO	UPPH	AUP
Avenue Commercial –	C-1	AUP	AUP
	C-T	AUP	AUP
	C-W	AUP	AUP
Downtown	C-DMU	AUP	AUP

## Table 5: Permits Required when Establishing a "Use Deemed Compatible"

# Recommended Option 1:

Lower the level of discretion for approval of a "use deemed compatible" from UPPH to AUP (see <u>bold text in Table 5</u>). Reasoning: This option will create consistency across all zoning districts. All new uses will be subject to review and public noticing and uses must be determined to be compatible with the unique purposes of the district. Note that with an AUP, the Zoning Officer's decision would still be subject to appeal.

**QUESTION FOR PLANNING COMMISSION:** Does this option reflect the desired direction of the Planning Commission? If no, provide alternate guidance.

## 5. <u>Apply the Permitting Thresholds for Commercial Recreation Centers in the C-DMU to</u> <u>All Commercial Districts.</u>

Background: Commercial Recreation Centers are defined in the Zoning Ordinance as follows:

**Commercial Recreation Center:** Any establishment other than a theater at which recreation facilities are offered or amusement devices provided to the public as a principal commercial activity of such establishment. This may include, but is not limited to, bingo parlors, bowling alleys, skating rinks, billiard or pool halls, miniature golf courses and amusement device arcades.

Analysis and Options Related to Small Business Support Recommendations Page 8 of 9

Commercial Recreation Centers (CRC) currently require a Use Permit in all commercial zoning districts, regardless of commercial space size, except in the C-T and the C-DMU. CRCs are allowed in the C-T (all sizes) with an AUP and 300 foot noticing to neighbors. In the C-DMU, the following regulations apply, as shown in Table 6:

Size Threshold (square feet)	Permit Required	
under 5,000	ZC	
5,000 - 10,000	AUP	
over 10,000	UPPH	

## Table 6: Permits Required for CRCs in the C-DMU

An example of a recently approved CRC is *Draw* -- a bar and pool hall at 64 Shattuck Square. At the June 20<sup>th</sup> Planning Commission Meeting, "escape rooms" were mentioned as a new business type that falls under this classification. In staff's opinion, CRCs offer unique recreational experiences and serve as regional attractions.

## Recommended Option 1:

<u>Apply C-DMU's regulations to CRCs in the Avenue Commercial districts (C-1, C-T, C-W).</u> Reasoning: Option 1 allows CRCs with a lower level of discretion in commercial zoning districts that support regionally-serving businesses.

## Recommended Option 2a:

Allow CRCs in the Neighborhood Commercial zoning districts with a ZC if facility is under 1,500 square feet, and an AUP if facility is between 1,500 and 5,000 square feet. Add a reference to "neighborhood-serving commercial development" in the findings for CRCs in Neighborhood Commercial districts. Reasoning: Allows CRCs to locate in all Commercial districts with lower levels of discretion. Proposed clarification of findings will ensure that CRCs meet the purposes of the districts where they locate.

## Alternate Option 2b:

Allow CRCs in the Neighborhood Commercial zoning districts with a ZC if facility is under 1,500 square feet, and an AUP if facility is between 1,500 and 3,000 square feet. Add a reference to "neighborhood-serving commercial development" in the findings for CRCs in Neighborhood Commercial districts. Reasoning: Same as Recommendation Option 2a, but lowers the threshold size that triggers a UPPH to align with the average size of commercial spaces in the Commercial Neighborhood districts. See the Background section for more information on average size of commercial spaces. Proposed clarification of findings will ensure that CRCs meet the purposes of the districts where they locate.

**QUESTION FOR PLANNING COMMISSION:** Do any of these options reflect the desired direction of the Planning Commission? If yes, which one? If no, provide alternate option.

## 6. <u>Allow the incidental service of beer and wine at food service establishments with a</u> <u>Zoning Certificate and conformance to performance standards.</u>

<u>Background:</u> Beer and wine service incidental to seated food service at a quick or full service restaurant currently requires an AUP in all commercial districts. AUPs allow public notice, referral to the BPD for comment, and this activity is subject to conditions of approval to ensure the use does not create detriment.

Analysis and Options Related to Small Business Support Recommendations Page 9 of 9

## Recommended Option 1:

Lower the level of discretion from an AUP to a ZC for beer and wine service for incidental seated food service. Add standard conditions of approval as performance standards to the Zoning Ordinance for beer and wine service incidental to seated food service. Create a new ZC form (ZC-REST) that lists performance standards. Reasoning: Applications for beer and wine are non-controversial and rarely denied. The conditions that are applied to this activity have become standardized, and have proven overtime to be effective to limit detriment. Option 1 creates a more expeditious, cost-effective and certain process for business owners.

**QUESTION FOR PLANNING COMMISSION:** Does this option reflect the desired direction of the Planning Commission? If no, provide guidance on alternate option.

# **NEXT STEPS**

Staff recommends that the Planning Commission discuss and provide feedback on the options presented in this staff report. Based on Planning Commission's feedback, staff will draft Zoning Ordinance amendments and set a public hearing on October 3, 2018.

## Attachments

- 1. Planning Commission Staff Report
- 2. Table of Food Service Establishment Regulations

Page 10 of 20

Item 9 Attachment 3 Planning Commission October 3, 2018

# Item 9 Attachment 3 Planning Commission October 3, 2018

# Page 11 of 20



Item 9 June 20, 2018

Planning and Development Department

# STAFF REPORT

DATE: June 20, 2018

- TO: Members of the Planning Commission
- FROM: Timothy Burroughs, Director, Planning & Development Department Jordan Klein, Economic Development Manager

# SUBJECT: Modifications to the Zoning Ordinance to Support Small Businesses

# INTRODUCTION

In April 2017, City Council referred to the City Manager the development of programs and policies to support Berkeley's small businesses, including "streamlining of zoning, permitting and licensing requirements and processes." Among the strategies that Council asked staff to analyze and implement were processes "for small/local businesses and not-for-profits [that] reduce associated costs and delays, and, where appropriate, provide less onerous levels of review."<sup>1</sup> In the Council's annual referral prioritization process conducted in May 2017, this "Small Business Support Package" item was ranked as the Council's top priority among the referrals not pertaining to housing.

Staff from the Office of Economic Development (OED) and the Planning Department have worked together to identify six potential modifications to the Zoning Ordinance to make the zoning review process for small businesses less complex and more efficient. Council affirmed this policy direction with a unanimous vote at their meeting on May 15, 2018 to refer the following six recommendations to the Planning Commission for consideration<sup>2</sup>:

1) Remove the parking requirement for a change of use for qualifying projects in C-prefixed districts;

2) Condense food services categories (i.e., quick serve, carry out and full service) to a single category and impose performance standards in cases where there would not otherwise be conditions of approval;

<sup>&</sup>lt;sup>1</sup> See <u>Small Business Support Package</u>, adopted by Berkeley City Council, Item 41, April 25, 2017.

<sup>&</sup>lt;sup>2</sup> See <u>Referral Response: Modifications to the Zoning Ordinance to Support Small Business</u>, adopted by Berkeley City Council, Item 9, May 15, 2018.

# Page 12 of 20

Modifications to the Zoning Ordinance to Support Small Business Page 2 of 7 Item 9 June 20, 2018

3) Standardize square footage thresholds that trigger various permits for "changes of use" and food service across all C-prefixed districts;

4) Standardize "uses deemed compatible" across all C-prefixed districts to the same level of discretionary review;

5) Expand the "commercial recreation" thresholds adopted for the Downtown across other C-prefixed districts; and

6) Allow the incidental service of beer and wine at a food service establishment via a Zoning Certificate (ZC) in C- prefixed districts, and impose performance standards where there would not otherwise be conditions of approval.

At tonight's meeting, staff is seeking input from the Planning Commission on each proposed change. At subsequent meetings and Public Hearings, the Planning Commission will be asked to review and provide feedback on draft Zoning Ordinance amendments. Future Public Hearings will also provide opportunities for additional feedback from small business owners, citizens, neighborhood associations, and commercial district groups as well.

# BACKGROUND

Since its last major overhaul in 1999, the Zoning Ordinance has been updated at least 14 times to reflect new approaches to land use and changes in the ways businesses function and residents view their community. Independent of the ongoing targeted Zoning Ordinance Revision Project (ZORP), additional updates are needed today to reflect our continually changing city and to streamline the zoning permit review process for our business community. Staff has observed that it is particularly difficult for smaller, independently-owned businesses to navigate the permit review process and the associated timelines and expense.<sup>3</sup> When asked how the City can improve its services for small businesses, in interviews, surveys, and at the December 2017 small business forum hosted by OED, respondents consistently cited "streamline permitting and zoning" as their top choice.

Proposed modifications are designed with consideration of the unique needs and challenges of small businesses. Over the first quarter of 2018, OED and Planning Department staff collaborated to identify potential modifications to the Zoning Ordinance that will streamline the review process for small businesses, while maintaining sufficient guidelines and discretion over impacts to neighboring businesses and residents. Staff consulted with business district network leaders, and numerous individual owners and operators of Berkeley's small businesses and also considered recent experiences of business owners that decided *not* to locate or expand in Berkeley.

Consequently, the six proposed modifications to the Zoning Ordinance are an important component of a broader effort to improve customer service and achieve Berkeley's strategic plan goals of fostering a sustainable, locally-based economy<sup>4</sup> while honoring

<sup>&</sup>lt;sup>3</sup> See, <u>Economic Development Worksession: Small Business Support</u> (pages 4 and 5) and accompanying <u>presentation</u> (pages 13 and 14), Berkeley City Council, January 16, 2018.

<sup>&</sup>lt;sup>4</sup> See City of Berkeley 2018-2019 Strategic Plan, adopted by Berkeley City Council, January 16, 2018.

# Page 13 of 20

Modifications to the Zoning Ordinance to Support Small Business Page 3 of 7 Item 9 June 20, 2018

the City's commitment to public participation. The goal of these zoning changes is to improve and simplify the permitting experience for small businesses, which can in turn enhance the quality of commercial district offerings, help fill vacant storefronts, and generate more local and sustainable economic opportunities. Staff aimed to identify and streamline the particular controls that lengthen the review process for desired and noncontroversial uses. In addition, the recommendations are consistent with the stated purpose of each of the commercial districts.<sup>5</sup>

# **PROPOSED AMENDMENTS**

Discussion and details of the six draft Zoning Ordinance amendments are presented below. For each amendment, staff has provided background information, recommendation, and rationale of the change.

1. <u>Remove the parking requirement for a change of use for qualifying projects in C-prefixed districts.</u>

**Background:** Currently, when a change of use occurs in a commercial district (e.g., from retail to food service or medical office) without any increase in square footage or change to the building exterior, the new use is required to provide the incremental difference between the two numerical parking standards. If an applicant does not (or cannot) provide additional parking, they can apply for a parking waiver via an Administrative Use Permit (AUP). Typically, parking waiver applications have come from small-scale, individually operated medical practitioners or food service providers without the capital on hand to withstand uncertainty and time delays during the startup process.

**Recommendation:** Remove parking minimum requirement for commercial changes of use, and adopt a definition of 'qualifying projects' to include: commercial changes of use with no external changes to the building or increase in floor area (save for a sign replacement or reasonable accommodations for ADA access) and/or changes of use beneath square footage thresholds of 5,000 and 10,000 square feet.

**Rationale:** Studies show that parking minimums induce demand for trips via single occupancy vehicles<sup>6</sup>, which is counter to the City's environmental goals and best practices in planning and economic development. Employing parking minimums is an outdated practice and has been dispensed with in some of Berkeley's neighboring jurisdictions (e.g., Albany, Oakland), putting our City at a competitive disadvantage. This change would be necessary to facilitate changes of commercial uses in commercial districts and will shorten the length of time for a business to become established (by not requiring an AUP, which is approximately 5-6 months

<sup>&</sup>lt;sup>5</sup> See, City of Berkeley Municipal Code, *C-SA South Area Commercial 23E.52.020 Purposes*, including goals such as: "increase the opportunities for the establishment of businesses which are owned and operated by local residents, provide locations for both community-serving and regional-serving businesses, particularly those which reflect the culture of the surrounding area, encourage the location of a wide variety of community-oriented retail goods and services in South Berkeley" and *C-E Elmwood Commercial District Provisions 23E.44.020 Purposes*, including "providing locations for retail goods and service establishments to serve surrounding neighborhoods, and permitting other uses which serve this objective."

<sup>&</sup>lt;sup>6</sup> See: Eric Jaffe, <u>The Strongest Case Yet That Excessive Parking Causes More Driving</u>, Citylab, January 12, 2016 and Christopher McCahill et al, <u>Effects of Parking Provision on Automobile Use in Cities</u>, Transportation Research Record, Journal of the Transportation Research Board, Vol. 2543, 2016.

Modifications to the Zoning Ordinance to Support Small Business Page 4 of 7

Item 9 June 20, 2018

and \$1,200 in expense) and simultaneously reducing commercial vacancy during turnovers.

2. <u>Condense three food service categories to one "food service establishment"</u> <u>classification.</u>

**Background:** The Zoning Ordinance currently includes three restaurant categories: carry out, quick and full service. These categories were created when the City adopted the 1999 update to the Zoning Ordinance, which condensed several additional food categories into the categories that exist now. The expanded categories originated in the early 1980s to support commercial district-specific quotas. In 2015, the quotas themselves were removed in all commercial districts (save for the Elmwood which still maintains a cap on the total number of food establishments, but no distinctions by type). Currently, the application of these categories for prospective food purveyors can cause confusion for the public, and difficulty for businesses that seek to slightly adapt their business model.

**Recommendation:** Condense the three food service categories to one 'food service establishment' classification. Along with the text amendment to the definitions section of the Zoning Ordinance, staff recommends that the Zoning Ordinance be amended to impose performance standards for food service, which will include concepts previously articulated in the findings or 'conditions of approval' section of the AUP or Use Permit with a Public Hearing (UPPH) (see Attachment 2: Draft Performance Standards for Food Service).

**Rationale:** The existing three restaurant categories (carry out, quick and full service) reflect the commercial quota system which has not been in place since 2015. One condensed category reduces confusion and provides clarity for potential food service purveyors and permitting staff alike, and can eliminate unintended barriers for businesses seeking to adapt or expand.

 Standardize change of use square footage thresholds in C-prefixed districts. Background: Currently in some C-prefixed districts, a change of use between 3,000-5,000 square feet necessitates an AUP. In other C-prefixed districts, a change of use between 2,000-3,000 square feet requires an AUP and a UPPH for greater than 3,000 square feet. This requirement adds additional requirements (and time) to the new use (and user) that is predicated on the previous use.

**Recommendation:** Standardize the change of use thresholds by either eliminating or raising the square footage threshold to be the same for all C- prefixed districts. **Rationale:** A commercial change of use requirement based on square footage is atypical in this region, which could put Berkeley at a competitive disadvantage. This change promotes equitable business opportunities across all commercial districts by standardizing the level of discretionary review (and therefore equalizing the amount of money and time it takes for a business to get established or expand throughout all of Berkeley.)

Modifications to the Zoning Ordinance to Support Small Business Page 5 of 7

4. <u>Standardize "uses deemed compatible" across all C-prefixed districts to the same</u> <u>level of discretionary review.</u>

**Background:** The use table in C-prefixed districts is typically followed by a clause indicating that "any use not listed that is compatible with the purposes of [the district] shall be permitted subject to securing [an AUP or a UP]." The level of discretionary review varies by district. Staff has observed that this clause is especially relevant to businesses with hybrid business models, where the secondary use is not necessarily included among the listed incidental uses. Staff has observed an increase in business models that employ a combination of retail and/or food consumption with entertainment, recreational activities, or other complementary uses. As the prevalence of online purchases for soft goods increases, these new, creative, experiential commercial uses are increasingly critical to the vitality and sustainability of neighborhood commercial districts.

**Recommendation:** Amend the "uses deemed compatible" process for any Cprefixed District that requires a Use Permit to instead only require an AUP. Staff believes that this approach will continue to serve the community as the same standards for review apply to the AUP process, which is also subject to appeal. **Rationale:** This modification will allow the Zoning Ordinance to better accommodate businesses whose models were not previously anticipated, and eliminate unintended barriers for desired uses.

5. Expand the commercial recreation designation requirements adopted in the C-DMU (2016) across all C-prefixed districts.

**Background:** Commercial recreation includes "any establishment other than a theater at which recreation facilities are offered or amusement devices provided to the public as a principal commercial activity of such establishment." This category includes, for example, bocce, 'escape rooms', and indoor miniature golf. As competition from the Internet grows, these 'experiential' entertainment uses are increasingly important to the health of commercial districts. Currently, establishing a commercial recreation use in any district except C-DMU is subject to a (UPPH) or prohibited outright.

**Recommendation:** Staff recommends reducing the level of discretionary review for commercial recreation uses across all C-prefixed districts in the same manner that was approved in the Downtown Core District (C-DMU) in 2016.<sup>7</sup> These levels are listed in the table below:

Area	Discretionary Permit
Under 5,000 ft <sup>2</sup>	ZC
Between 5,000 – 10,000 ft <sup>2</sup>	AUP
Over 10,000 ft <sup>2</sup>	UPPH

<sup>&</sup>lt;sup>7</sup> See: Berkeley City Council, <u>Commercial Recreation Center Uses in the Downtown Mixed Use Zoning</u> <u>District (C-DMU); Amending BMC Chapters 23E.68 and 23F.04</u>, March 15, 2016.

Modifications to the Zoning Ordinance to Support Small Business Page 6 of 7

Item 9 June 20, 2018

**Rationale:** Staff expects that interest in establishing commercial recreation will continue to grow. Easing regulatory restrictions on commercial recreation centers in all districts will serve and strengthen the community and could potentially eliminate the need for neighborhood consumers to drive to recreational entertainment, thus reducing vehicle miles traveled (VMT) locally. This amendment will lower barriers for these establishments while retaining the appropriate level of discretion for larger spaces.

6. <u>Allow the incidental service of beer and wine at a food service establishment via</u> <u>a ZC, and add standard conditions of approval as performance standards in the</u> Zoning Ordinance.

**Background:** Currently, an operator of a food service establishment must obtain a Tier 4 AUP (approximately two to five months and \$1,890 in fees) to serve beer and wine. This review process is separate and in addition to the review required by the Alcohol Beverage Control (ABC), the state agency regulating the sale, service, and production of alcohol.

**Recommendation:** Adopt revised text to Chapter 23E.16.040 (*Alcoholic Beverages*). Along with the text amendment, staff recommends that the Zoning Ordinance be amended to impose performance standards for beer and wine service incidental to food service, which will include concepts that might have previously been articulated in the findings or 'conditions of approval' section of the AUP or UP (see Attachment 3: Draft Performance Standards for Beer and Wine Service Incidental to Food Service). Staff seeks the Commission's feedback on the content and enforcement mechanism of the performance standards.

**Rationale:** By easing the regulatory process (but not the content) for the service of beer and wine incidental to food service at food establishments, this amendment reduces the length, expense and uncertainty of the entitlement process for food service purveyors, and it provides a service that is commonly provided with these uses.

#### DISCUSSION

The following questions are for Planning Commission's consideration based on the information provided in this report and on Planning Commission's discussion:

- 1. Do you have feedback on the six proposed Zoning Ordinance modifications to support small businesses from City Council referral of May 15, 2018?
  - a. For elimination of the parking requirement, how should the requirements for qualifying projects be defined (Recommendation 1)?
  - b. How should the thresholds for discretionary review of change of use be set (Recommendation 3)?
  - c. Feedback on reduced discretion for incidental beer and wine service (Recommendation 6)?

#### Page 17 of 20

Modifications to the Zoning Ordinance to Support Small Business Page 7 of 7

Item 9 June 20, 2018

# 2. Will Planning Commission set a public hearing on July 18, 2018 to discuss recommended actions and draft Zoning Ordinance amendments related to City Council's Small Business Support Package referral?

#### CONCLUSION

The Zoning Ordinance modifications proposed in this report simplify the permitting process for small businesses. The amendments are designed specifically to support small independent business and non-profit operators seeking to invest and activate Berkeley's commercial districts. Proposed modifications will help establish businesses that provide the community with needed goods and services and reflect the requests and policy direction set by the City Council. After receiving direction from the Planning Commission, staff will return with detailed draft Zoning Ordinance amendments for consideration at a public hearing.

#### ATTACHMENTS

- 1. Referral Response: Modifications to the Zoning Ordinance to Support Small Business, May 15, 2018.
- 2. Draft Performance Standards for Food Service
- 3. Draft Performance Standards for Beer and Wine Service Incidental to Food Service

Page 18 of 20

Item 9 Attachment 3 Planning Commission October 3, 2018

Land Use Designation	Zoning District	Туре	Threshold	Permit
			< 1,000 sq. ft.	ZC
		Carry Out	> 1,000 sq. ft	AUP
		Quiek Comies	< 1,000 sq. ft.	ZC
	C-N	Quick Service	> 1,000 sq. ft	AUP
			< 1,000 sq. ft.	ZC
		Full Service	> 1,000 sq. ft	AUP
		Carpy Out	< 1,000 sq. ft.	ZC
		Carry Out	> 1,000 sq. ft	AUP
	C-NS	Quick Service	< 1,000 sq. ft.	ZC
	C-N3	QUICK Service	> 1,000 sq. ft	AUP
		Full Service	< 1,000 sq. ft.	ZC
		Full Service	> 1,000 sq. ft	AUP
		Carry Out	< 1,000 sq. ft.	ZC
Neighborhood Commercial		Carry Out	> 1,000 sq. ft	AUP
	C-SA	Quick Service	< 1,000 sq. ft.	ZC
	COA		> 1,000 sq. ft	AUP
		Full Service	< 1,000 sq. ft.	ZC
		Tull Service	> 1,000 sq. ft	AUP
		Carry Out	< 1,000 sq. ft.	ZC
		Carry Out	> 1,000 sq. ft	AUP
	C-SO	Quick Corvice	< 1,000 sq. ft.	ZC
		Quick Service	> 1,000 sq. ft	AUP
		Full Service	< 1,000 sq. ft.	ZC
			> 1,000 sq. ft	AUP
		Carry Out	1,000 sq. ft. max	AUP
	C-E*	Quick Service	1,000 sq. ft. max	AUP
	<b>-</b>	Full Service		AUP
			< 1,500 sq. ft.	ZC
		Carry Out	> 1,500 sq. ft	AUP
		Quick Service	< 1,500 sq. ft.	ZC
	C-1		> 1,500 sq. ft	AUP
		5 11 6 1	< 1,500 sq. ft.	ZC
		Full Service	> 1,500 sq. ft	AUP
			< 1,500 sq. ft.	ZC
		Carry Out	> 1,500 sq. ft	AUP
	67	Quiek Comise	< 1,500 sq. ft.	ZC
Avenue Commercial	C-T	Quick Service	> 1,500 sq. ft	UPPH
		Full Comise	< 1,500 sq. ft.	ZC
		Full Service	> 1,500 sq. ft	AUP
		Comm. Out	< 1,500 sq. ft.	ZC
		Carry Out	> 1,500 sq. ft	AUP
		Quiek Cerries	< 1,500 sq. ft.	ZC
	C-W	Quick Service	> 1,500 sq. ft	UPPH
	C- VV		< 1,500 sq. ft.	ZC
		Full Service	1,501-2,500 sq. ft.	AUP
			> 2,501 sq. ft.	UP(PH)

#### Attachment 2 -- Food Service Establishment Regulations

#### Attachment 2 -- Food Service Establishment Regulations


Item 10 Attachment 2 Planning Commission July 18, 2018

Land Use Designation	Zoning District	Туре	Threshold	Permit
			< 2,000 sq. ft.	ZC
		Carry Out	> 2,000 sq. ft.	AUP
			Within A.D.O.	AUP
Downtown	C-DMU	Quick Service	< 2,000 sq. ft.	ZC
		Quick Service	> 2,000 sq. ft.	AUP
		Full Service	< 4,000 sq. ft.	ZC
			> 4,000 sq. ft.	AUP
	MU-LI	Correct Out	< 5,000 sq. ft.	AUP
		Carry Out	> 5,000 sq. ft.	UP(PH)
		Quick Service	< 5,000 sq. ft.	AUP
			> 5,000 sq. ft.	UP(PH)
Mixed Use		Full Service		UP(PH)
		Carry Out	< 5,000 sq. ft.	AUP
			> 5,000 sq. ft	UP(PH)
	MU-R	Quick Service	< 5,000 sq. ft.	AUP
			> 5,000 sq. ft	UP(PH)
		Full Service		UP(PH)

\* C-E has a limit of 25 food service estblishments within the district

#### Item 10 Planning Commission October 3, 2018

#### Page 1 of 4



Planning and Development Department Land Use Planning Division

#### STAFF REPORT

DATE: October 3, 2018

TO: Members of the Planning Commission

FROM: Sydney Stephenson, Assistant Planner

SUBJECT: Planning Commission FY 2018-2019 Work Plan

#### RECOMMENDATION

Staff recommends that the Planning Commission discuss the following requirements of an annual work plan and decide the next steps for producing the Planning Commission's 2018-2019 Work Plan.

- 1. Commission Mission Statement
- 2. Strategic Issue Areas
- 3. Activities, Outputs, and Outcomes
- 4. Resources

#### BACKGROUND

In 2016, the Council adopted direction to the Commissions to submit an annual work plan at the beginning of each fiscal year (Attachment 1). On July 10, 2018, the Council approved an item requesting consolidation of all City work plans in one place for easy access for staff, the public, and elected officials (Attachment 2 and Link 1).

The Council referral lays out what information each work plan shall contain: resources, program activities, outputs, and outcomes. Planning staff recommends that the Planning Commission review examples from other Commissions. Attachments 3 and 4 are examples of work plans from the Energy Commission and the Transportation Commission, see also Link 1 for all work plans on uploaded to the Berkeley website.

Due to the large number of referrals the Planning Commission has received in recent years, the Commission has used a more flexible format work plan format (a "project matrix") that categorized referrals, referenced Council's priorities, and estimated staff level of effort and potential timelines. The Planning Commission routinely revisits the "project matrix" every three to six months to ensure workload aligns with the Council's Prioritized Referral List and Housing Action Plan Referral list. This process has been very useful and the "project matrix" has been shared widely with the public, city staff and elected and appointed officials. However, in order to be consistent with the Council's work

plan referral, the Planning Commission must submit a formal 2018-2019 Work Plan memo to Council. This memo can include the "project matrix, but will need to include additional work plan elements. The Discussion section of this report will outline what is needed and will provide an opportunity for the Commission to discuss.

#### DISCUSSION

Development of the Planning Commission's 2018-2019 work plan requires a review of current work, the prioritized Council referrals, goals of the Commission, and resources. The Discussion section of this report includes ideas and examples of how to present the Planning Commission's work plan to the Council.

#### Commission Mission Statement

The current Planning Commission's mission statement reads: "The Commission recommends modifications to the City of Berkeley General Plan and related policy documents. All Zoning Ordinance amendments are developed through this Commission and recommended to the City Council. Other purviews include subdivision map consideration and review and comments on substantial projects from surrounding jurisdictions" (see Link 2).

**Planning Commission Action:** Staff asks that the Planning Commission review the Mission Statement and consider their roles and responsibilities in the context of this direction from Council.

#### Strategic Issue Areas

The Strategic Issue Areas section of the work plan should include the key issues the Commission wants to address and where each referral falls within the key issues. At previous Planning Commission meetings this year, the Commissioners discussed general issues they wanted to focus on, including streamlining the permitting process for housing and prioritizing affordable housing. Staff has identified five topics as common themes from the current list of referrals (Attachment 5), including affordable housing referrals; density bonus referrals; other housing referrals; and business related referrals. The referral list also includes a few miscellaneous referrals that do not fit within these themes, as well as referrals that are new and are not ranked yet. There are a handful of referrals that relate to more than one of the identified themes. For example the Student Housing referrals could be placed in the density bonus category, but also in the affordable housing category.

**Planning Commission Action:** Staff asks that the Planning Commission review the strategic issues areas identified by staff and confirm they appropriately capture the common themes of the referrals.

#### Work Plan Formant and Content

The Activities, Outputs, and Outcomes section of the work plan should include the referrals and projects the Planning Commission is or will be working on. Staff recommends presenting the work plan in a table similar to the format used by the

Transportation Commission. Attachment 6 presents a table template with the following column titles: *Referrals, Ranking, Resources, Activities, Outputs, and Outcomes.* 

- The first column, *Referrals*, will include the referrals grouped into the common themes listed in the Strategic Issue Areas section of this report. The list of common themes above are staff recommendations, but the Planning Commission can move referrals around or create different common themes to sort the referrals.
- The second column will include the referrals' RRV (Council's Reweighted Range Voting) and/or the HAP (Housing Action Plan) numbers. The majority of the current referrals were started prior to the last Council's RRV process in June 2018. Thus, the *Ranking* column will have 'started' for referrals that were not included in the RRV process, or 'not ranked' for referrals that were developed after the RRV process.
- The third column, *Resources*, will include information regarding who will work on the referrals, and if there are any other resources required for the referrals. All of the referrals and project required staff time to research, develop Zoning Ordinance language, and write staff reports. Some referrals also might require funding, for example the San Pablo Avenue Specific Plan is a larger project which will require additional funding.
- The fourth column, *Activities*, will include the required tasks and actions for the Planning Commission. For example, most of the referrals will require the Planning Commission to review the policies or Zoning Ordinance language developed by staff and provide direction and feedback. This column could also include any Subcommittee work, like the JSISHL (Joint Subcommittee on Implementation of the State Housing Laws) and the ZORP subcommittee (Zoning Ordinance Revision Project).
- The fifth column, *Outputs*, will include the direct results of the Commission's activities. For example, the majority of the referrals will required the Planning Commission to make recommendations on Ordinances and Planning documents to send to the Council.
- The last column, *Outcomes*, will circle back to the referral goals but shall include more specific results. The outcomes shall include the benefits to the City and the community. An example of an outcome could be: "streamlined permit for ADUs."

**Planning Commission Action:** Staff asks that the Planning Commission review the template of the work plan and confirm that it appropriately represents what the Council requested in their referral.

#### NEXT STEPS

As explained in Council's work plan referral, Planning Commission members (and not staff) are asked to write the work plan memo to City Council. Staff recommends that the


Planning Commission elect two Commissioners or create a subcommittee of three Commissioners to complete the Planning Commission's 2018-2019 Work Plan table (Attachment 6) and draft a short memo – similar to the examples provided – that can be submitted to Council and uploaded on the City's website. The draft work plan memo will need to be returned to the Planning Commission for approval prior to Council submission by the end of 2018.

#### ATTACHMENTS

- 1. Commission Work Plan Referral July 19, 2016
- 2. Consolidate Commission Work Plans in one place Referral July 10, 2018
- 3. Transportation Commission 2017-2018 Work Plan
- 4. Energy Commission 2018-2019 Work Plan
- 5. Planning Commission Referrals (project matrix and referral list)
- 6. Planning Commission 2018-2019 Work Plan Table template

#### LINKS

- 1. Board and Commission Work Plans Webpage
- 2. Planning Commission Webpage



CONSENT CALENDAR July 19, 2016

TO: Honorable Mayor and City Council

FROM: Councilmembers Lori Droste, Susan Wengraf, Linda Maio, and Kriss Worthington

SUBJECT: Commission Work Plans

#### RECOMMENDATION

Commissions—with the exception of the Board of Library Trustees, Design Review Committee, and the Zoning Adjustments Board—will submit a work plan detailing its goals and objectives for the year. Plans will be submitted at the start of the fiscal year, annually.

#### FINANCIAL IMPLICATIONS

Although additional staff time will be needed to assist commissions in drafting work plans, staff time will be reduced overall if misaligned commission referrals are reduced. In addition, if boards and commissions do not direct city staff to perform research, gather information, or otherwise engage in activities involving projects or matters that are not aligned with the City's Strategic Plan, staff will be able to make more efficient use of their time.

#### BACKGROUND

The City of Berkeley is in the process of introducing its first strategic plan. To ensure that Berkeley's commissions are in alignment with the overall mission of the City, commissions should submit annual work plans. Each work plan should contain the following information:

- 1. Commission mission statement
- 2. What are the commission's goals? In order to achieve these objectives, please specify:
  - a. <u>Resources</u>
    - i. What specific resources are needed and available to achieve desired change? (i.e. staff time, \$, time, materials, equipment)
  - b. Program activities
    - i. What will the commission do with its resources?
    - ii. Processes, tools, events, technology, actions that are employed to bring about the intended objectives.

2180 Milvia Street, Berkeley, CA 94704 • TDD: (510) 981-6903 E-Mail: ldroste@cityofberkeley.info or mailto:swengraff@cityofberkeley.info **Commission Work Plans** 

CONSENT CALENDAR July 19, 2016

c. <u>Output(s)</u>

- i. What will be the direct results of commission activities?
- ii. How much will be done? (i.e. Number of forums/meetings held, # of participants reached, etc.)
- d. Outcomes
  - i. The specific changes desired/achieved in the short-term (1-3 years) and long-term (4-6 years)

Outcomes should be measurable, action-oriented, and realistic (W. K Kellogg Foundation, 2004).

ENVIRONMENTAL SUSTAINABILITY Not applicable

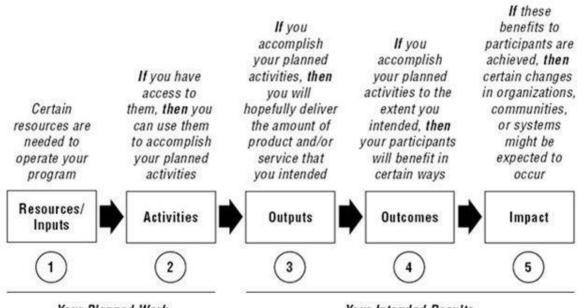
<u>CONTACT PERSON</u> Lori Droste, City Councilmember District 8, 510-981-7180 Susan Wengraf, City Councilmember District 6, 510-981-7160

Attachments: 1: Logic Model Summary (W.K. Kellogg Foundation)

## Logic Model Summary

A logic model brings program concepts and dreams to life. It lets stakeholders try an idea on for size and apply theories to a model or picture of how the program would function.

The program logic model is defined as a picture of how your organization does its work – the theory and assumptions underlying the program. A program logic model links outcomes (both short- and long-term) with program activities/processes and the theoretical assumptions/principles of the program.



Your Planned Work

Your Intended Results

The Basic Logic Model components shown above are defined below. These components illustrate the connection between your planned work and your intended results.

They are depicted numerically by steps 1 through 5.

<u>YOUR PLANNED WORK</u> describes what resources you think you need to implement your program and what you intend to do.

Commission Work Plans

CONSENT CALENDAR July 19, 2016

**1. Resources** include the human, financial, organizational, and community resources a program has available to direct toward doing the work. Sometimes this component is referred to as Inputs.

**2. Program Activities** are what the program does with the resources. Activities are the processes, tools, events, technology, and actions that are an intentional part of the program implementation. These interventions are used to bring about the intended program changes or results.

<u>YOUR INTENDED RESULTS</u> include all of the program's desired results (outputs, outcomes, and impact).

**3. Outputs** are the direct products of program activities and may include types, levels and targets of services to be delivered by the program.

**4. Outcomes** are the specific changes in program participants' behavior, knowledge, skills, status and level of functioning. Short-term outcomes should be attainable within 1 to 3 years, while longer-term outcomes should be achievable within a 4 to 6 year timeframe. The logical progression from short-term to long-term outcomes should be reflected in impact occurring within about 7 to 10 years.

**5. Impact** is the fundamental intended or unintended change occurring in organizations, communities or systems as a result of program activities within 7 to 10 years. In the current model of WKKF (W.K. Kellogg Foundation) grantmaking and evaluation, impact often occurs after the conclusion of project funding.

Compiled from: W.K. Kellogg Foundation. "Logic Model Development Guide." (2004)

Page 4

158 of 203

#### Page 1 of 1



Item 10 - Attachment 2 Planning Commission October 3, 2018

CONSENT CALENDAR July 10, 2018

To: Honorable Mayor and Members of the City Council

From: Councilmembers Wengraf, Hahn, and Droste

Subject: Referral to City Manager to consolidate all City Commission Workplans in one place for easy access for staff, the public, and elected officials.

#### RECOMMENDATION

Make a referral to the City Manager to consolidate all City Commission Workplans in one place for easy (electronic) access for staff, the public, and elected officials.

FINANCIAL IMPLICATIONS Minimal – staff time.

#### BACKGROUND

On July 19, 2016 Council voted to have all City Commissions, with the exception of BOLT, ZAB, and Design Review Committee, submit an annual workplan at the beginning of each fiscal year.

Currently workplans are posted on the Commission's webpage. Workplans should be consolidated in one place to simplify Council's and the public's access to the proposed annual work of each Commission.

ENVIRONMENTAL SUSTAINABILITY No impact

CONTACT PERSON Councilmember Wengraf

Council District 6

510-981-7160

Attachments:

1: Commission Work Plan Council Item July 19, 2016

2: City Clerk's Reminder of Workplan to Commission Secretaries

#### Page 1 of 4



Item 10 - Attachment 3 Planning Commission October 3, 2018

INFORMATION CALENDAR October 31, 2017

To: Honorable Mayor and Members of the City Council

From: Transportation Commission

Submitted by: Ghanya Thomas, Chairperson, Transportation Commission

Subject: Annual Work Plan for Transportation Commission

#### **INTRODUCTION**

The Transportation Commission (TC) hereby submits its work plan for Fiscal Year 2018, pursuant to the Berkeley City Council's 2016 direction.

The TC's mission is to provide guidance and facilitate public input to the City's Transportation Division on transportation issues, including citywide transportation planning, traffic engineering, parking, bicycle and pedestrian planning, and alternative transportation programs. The TC helps with the Transportation Division's work with neighborhood organizations, community groups, and local business associations, as the Division develops short and long-range policy recommendations and directs program implementation to support a safe, efficient transportation environment in Berkeley.

The FY 2018 TC Work Plan shows its intended work in (a) tracking ongoing transportation projects, and (b) identified work items that have been requested by council or residents, that have been identified by the commission, or require further research and analysis prior to council recommendation.

ENVIRONMENTAL SUSTAINABILITY Not applicable.

POSSIBLE FUTURE ACTION Not applicable.

FISCAL IMPACTS OF POSSIBLE FUTURE ACTION Not applicable.

<u>CONTACT PERSON</u> Farid Javandel, Commission Secretary, Manager, Department of Public Works Transportation Division (510) 981-7061

Attachments:

1: Transportation Commission 2017-18 Work Plan Updated July 2017

Transportation Commission 2017-2018 Work Plan Updated: July 2017

Mission: Advises the Council on transportation policies, facilities, and services.

Goals- Ongoing projects	Resources	Program activities	Outputs	Outcomes
Hearst Ave Complete streets project (lessons learned)	Staff time to gather completed project & other related data	Commission will review outcomes & efficiencies	Commission recommendations to Council	Better coordination, improved project delivery systems
Downtown Projects Bundle: Center Street Garage, Downtown Plaza, Parking Apps, Shattuck Reconfiguration	Staff updates	Scope review & Project status	Commission recommendations to Council	Successful project delivery
goBerkeley Program	Staff updates	Public meetings	Policy guidance	
I-80 Gilman Interchange & Ped Overcrossing Project Northwest Berkeley	Staff updates	Public meetings	Policy guidance on technical decisions	Successful project delivery
Safe Routes to Schools Projects	Staff updates	Public meetings	Ped Subcommittee Assignments	Successful project delivery
4th Bore Mitigations: Ashby/Hwy 13 projects (completion Dec 2017)	Staff updates	Monitor project status	Communication to stakeholders	Successful completion of all projects 2017
Bike Share Program	Staff time to gather completed project & other related data	Policy Guidance on technical decisions	If needed make recommendations to Council	Successful Bike Share Program; Launch in July 2017
Adeline Corridor Specific Plan (grant planning)	Staff updates	Coordination between Berkeley BEST Plan & Adeline Specific Plan	Guidance on successful funding opportunities	Ensure successful grant funding \$ and encourage equitable stakeholder involvement
Key Line (Shattuck-Adeline- Bay Bridge) Greenway Private initiative	Staff will advise when grant funding is received	Monitor private scoping activities	If needed make recommendations to Council	Encourage equitable stakeholder involvement
Grants- Annual Updates; Comprehensive discussion of all grant applications (includes Measure BB Grants)	Staff updates	Commission will review language to improve outcomes	Policy guidance on technical decisions	Ensure successful grant funding \$
Traffic Calming – Update w/ annual table of projects	Staff updates	Policy guidance on technical decisions	If needed make recommendations to Council	Successful delivery of calm streets
ACTC annual report showing Meas. BB fund distribution (May 2017 and every January)	Staff Updates	Policy guidance on technical decisions	Funding transparency	Successful project funding \$

## Transportation Commission 2017-2018 Work Plan

Goals - TC Work Items	Resources	<b>Program Activities</b>	Outputs	Outcomes
Review Traffic Collision Reports and Annual Safety Goals (Work: Vision Zero Policy Development)	Assign to Ped subcommittee	Public meetings	If needed make recommendations to Council	Adoption of Vision Zero policy
Two-way Telegraph Avenue & Southside (Complete Streets)	Staff Updates	Policy guidance on language	If needed make recommendations to Council	
	Coordination between Public Works & TC Chairs	Commission will review design to improve coordination	If needed make recommendations to Council	Coordinate street repair & design changes
Bike Plan Implementation	Assigned to Bike subcommittee	Review of bike grant funding	Consultation with staff	Bike project funding \$
Sidewalk Repair and Accessibility +Disability concerns	Refer to the Ped subcommittee w/ Recommendations from PW & Disability Commissions	Policy guidance on technical decisions	If needed make recommendations to Council	Better and safer sidewalks
Utility Undergrounding- Coordination with PWC	Assign TC rep to attend PWC meetings	Updates from TC Rep	If needed make recommendations to Council	Comprehensive utility undergrounding policy
Update Complete Streets Policy (CS) /Transit, Bike, Ped First policy	Assigned to subcommittee	Scope review and project delivery	If needed make recommendations to Council	Consistent application / definition of CS policy
Prioritize Citywide access to schools policy	Assign to subcommittee	Review existing system deficiencies	If needed make recommendations to Council	Safe access to schools
Simplify parking removal discussion and policy	Assign to subcommittee	Research to gather data & policy information	If needed make recommendations to Council	Simplify parking policies
Speed Cameras - CVC Change: Recommendation to Council to communicate to State	Assign ad hoc sub- committee		Make recommendations to Council	
Level of Service vs. Vehicle Miles Traveled – Policy	Assign ad hoc subcommittee   Coordinate w/ PW		If needed make recommendations to Council	Reducing the state's level of greenhouse gas & other environmental impacts
Project Delivery Strategy -Projects+ Funding + Staff Capacity; Develop recommendations to Council	Assign ad hoc subcommittee			Completed May 2017

#### Item 10 - Attachment 3 Planning Commission October 3, 2018

### Transportation Commission 2017-2018 Work Plan

Walking Distance Wayfinding Signs (Pedestrian Plan)	Assign ad hoc subcommittee	Refer to Pedestrian Subcommittee		Criteria for where signs would be placed
Pedestrian Plan Update	Assigned to Ped subcommittee	Public meetings		Comprehensive Pedestrian Plan
Sanctuary Transit Policy (BART)	Commission rep drafted language	Agenda during TC meeting	Commission recommendations to Council	Completed May 2017
Autonomous Vehicles	Assign ad hoc subcommittee		Make recommendations to Council	
Telegraph Avenue Loading Zone Policy	Assign to ad hoc subcommittee	Public meetings	Make recommendations to Council	

3



INFORMATION CALENDAR September 13, 2018

To: Honorable Mayor and Members of the City Council

From: Energy Commission

Submitted by: Ryan Bell, Chairperson, Energy Commission

Subject: Berkeley Energy Commission Workplan for 2018-2019

#### **INTRODUCTION**

The members of the Energy Commission developed the Berkeley Energy Commission's Workplan for 2017-2018 in consultation with City staff to ensure alignment of existing efforts to implement the Climate Action Plan and other priorities through the promotion of clean energy, giving priority to existing referrals to the Commission from the City Council.

#### CURRENT SITUATION AND ITS EFFECTS

In 2016, the City Council directed all commissions to submit work plans to the City Council at the beginning of each fiscal year. At its meeting of May 23, 2018, the Energy Commission voted to adopt this work plan and send it to City Council. [Vote: 4-0-0-5; Ayes: Bell, Leger, Schlachter, Stromberg. Noes: None. Abstain: None. Absent: Luce, Jougla. Leave of Absence: Bernhardt, Elmallah, Weems.]

#### BACKGROUND

The Berkeley Energy Commission is charged with advising the City Council on matters related to energy conservation and alternative energy development in the City of Berkeley. To fulfill this mission, the energy commission proposes taking action in the following strategic areas over the next year:

- Promoting energy efficiency in the built environment
- Promoting the use of clean, renewable, energy
- Reducing transportation energy use
- Advancing municipal building upgrades and renewable energy installation

The attached workplan outlines the specific activities and deliverables the Energy Commission will work on over the next year.

#### ENVIRONMENTAL SUSTAINABILITY

The Energy Commission's Work Plan helps advance energy efficiency, clean energy, and the City's greenhouse gas reduction goals.

Berkeley Energy Commission Workplan for 2018-2019

INFORMATION CALENDAR September 13, 2018

#### POSSIBLE FUTURE ACTION

The Commission may make additions or changes to the workplan as opportunities arise and referrals are made from City Council.

#### FISCAL IMPACTS OF POSSIBLE FUTURE ACTION

There will be no expected financial impact of adopting the Energy Commission's work plan, beyond some minimal staff time for City employees to prepare updates and presentations for the Commission on City programs. In the long run, the activities outlined in this plan could save the City money decreased energy costs.

#### CONTACT PERSON

Billi Romain, Commission Secretary, Department of Planning and Development, (510) 981-7432

#### Attachments:

1: Berkeley Energy Commission's 2018-19 Work Plan

June 27, 2018

## Berkeley Energy Commission's 2018-19 Work Plan

#### MISSION

The Berkeley Energy Commission advises the City Council on climate protection, energy conservation and alternative energy development in Berkeley.

#### STRATEGIC ISSUE AREAS

To carry out its mission, the Energy Commission will work in the following areas over the next year:

- Promoting energy efficiency in the built environment
- Promoting the use of clean, renewable, energy
- Reducing transportation energy use
- Advancing municipal building upgrades and renewable energy installation

#### ACTIVITIES

Within each of these strategic issue areas, the Commission will focus on the following specific activities over the next year.

#### Strategic Issue Area: Promoting clan energy and energy efficiency in the built environment

- 1. <u>Advance Berkeley's codes, policies, and programs for promoting building efficiency and green</u> <u>building practices</u>
  - Deliverables:
    - Review, enhance, and help promote the City's suite of approaches for implementing the Deep Green Building program, including considerations of embodied energy and toxics.
    - Review and suggest improvements for implementing and tracking the Building Energy Savings Ordinance.
    - Promote building electrification and replacing natural gas space and water heating with electric heat pumps through developing reach codes and hosting education workshops.
  - Lead Commissioner: Leger, Elmallah, Stromberg
  - Timing: Ongoing
- 2. <u>Track energy resources available to disadvantaged communities</u>
  - *Deliverables*: Investigate ways to increase opportunities to improve energy efficiency and access to alternative fuel and power sources in Berkeley's disadvantaged communities.
  - Lead Commissioner: Bell
  - *Timing*: Ongoing

#### Strategic Issue Area: Promoting the use of local renewable energy

- 3. <u>Track the development of East Bay Community Energy (EBCE)</u>
  - *Deliverables*: Track EBCE's rollout and provide comments on their programs, electricity mix, default offerings, opportunities to advance City priorities.
  - Lead Commissioner: Stromberg, Bernhardt
  - *Timing*: Ongoing

Page 4 of 4

June 27, 2018

#### Strategic Issue Area: Reducing transportation energy use

- 4. Evaluate electric vehicle infrastructure programs
  - *Deliverables:* Evaluate the potential for increasing electric vehicle charging through city code. Assist city staff with the development of the city's electric vehicle action plan. Review best practices and infrastructure innovations to promote electric vehicle adoption.
  - Lead Commissioner: Weems, Schlachter
  - Timing: Summer and Fall 2018
- 5. <u>Track other alternative fuel technologies and infrastructure issues to that could reduce vehicle use</u>
  - *Deliverables*: Investigate opportunities for transitioning to electric buses and provide recommendations on other topics as they arise.
  - Lead Commissioner: Bernhardt, Schlachter
  - Timing: Ongoing

## Strategic Issue Area: Advancing municipal building upgrades and renewable energy installation

- 6. <u>Provide input and guidance into the Berkeley Energy Assurance Transformation (BEAT Micro-grid)</u> <u>Project</u>
  - *Deliverables*: Input and guidance provided on the project, including comments to staff on the draft report to the CEC, as well as providing input into subsequent grants and projects.
  - Lead Commissioner: Bell
  - *Timing*: Spring summer 2018

#### Other topic areas followed by the Energy Commission

- Berkeley's Climate Action Plan, its impact, and opportunities for improvement
- Energy efficiency and alternative energy strategies in municipal projects

#### IMPACTS

<u>1 – 3 years</u>: Accelerated reductions in greenhouse gas emissions, so that Berkeley achieves its 2020 Climate Action Plan goal of reducing greenhouse gas emissions 33% below 2000 levels while avoiding unintended side effects.

<u>4 – 6 years</u>: Accelerated reductions in greenhouse gas emissions so that Berkeley is on track to achieve its 2050 Climate Action Plan goal of reducing greenhouse gas emissions 80% below 2000 levels while avoiding unintended side effects.

#### **RESOURCES NEEDED**

The Energy Commission does not anticipate any additional resources needed beyond the staff time required to provide updates on the activities in this work plan that overlap with their regular duties.

## Planning Commission & Policy Group Work Plan Land Use Planning Division

#### Blue = 2018 RRV Red = Short Term

	RANKING		Look Up
DESCRIPTION	RRV	(Row # in PC Referral Table)	
Affordable Housing Referrals		ļ	Trefeffal Table)
Adeline Community Benefits/ Land Value Capture	10		23
Green Affordable Housing	started	12, 17	7
Streamline Permitting for Affordable Housing (JSISHL)	started	12	9, ST1
Student Housing Package	started, 56, 16, 25	4	12, 18, 28, 39
Density Bonus Referals		1	
Develop Community Benefits with C-T development	started		12
standards (see Student Housing Package)	started		12
Create pilot program for in-lieu fees for City Density Bonus	56	3	18
(see Student Housing Package)			
Revise General Plan & Zoning Ord. to add written standards	started	5	22
Amend Zoning Ord. to increase max height by 20' and adjust	10		
FAR in area bounded by Bancroft, College, and Fulton	16		28
(see Student Housing Package) Other Housing Related Referrals			
ADUs in very high fire zones	43	1	32
Housing Linkage Fees	started	8	25
Junior ADUs	20	0	17
Research Tiny Homes, YSA Tiny Homes	63		37
Business Related Referrals	05		57
Commercial Square Footage in C-E	59		15
Expand boundaries of Downtown Arts District	17		14
Flexible Ground Floor Uses	started, 25	18	16
Moderate Impact Home Occupations	started	10	1
			40
Small Business Package Miscellaneous Referrals	started		40
Air Pollution		1	20
	27 (CEAC)		
Comprehensive Cannabis Ordinance	started, started, started		4, 24, 44
Health Equity and Innovation District	49		35
Lower discretion for internal remodeling	15		31
San Pablo Ave Specific Area Plan	23		5
Toxic Remediation Regulations	started		2
Zoning Ordinance Revision Project Phase 1 & Phase 2	started		10
Reclassify 1050 Paker from MU-LI to C-W	57		30
New and Not Ranked Referrals			I
ADU Ordinance Updates	NR	Ļ	45, 48
C-SA Car Sales	NR		43
Green Development Standards in C-DMU	NR		6, 11
Inclusionary Units in Live-Work	NR		46
Mini-Dorm Updates	NR		47

**Abbreviations:** HAP = Housing Action Plan JSISHL: Joint Subcommittee on Implementation of State Housing Laws cc = City Council sc = Sub Committee of the Planning Commission pc = Planning Commission ph = Public Hearing at ws = worksession AH = Affordable Housing ADU = Accessory Dwelling Unit **NR** = Not Ranked RRV = Reweighted Range

## **REFERRAL TRACKING**, Planning Dept.

Item 10 - Attachment 5 Planning Commission October 3, 2018

Updated 9/14/18

				Opdate	d 9/14/18
#	Open general referrals from Council	Original Sponsor	RRV?	Background	Planning Division
1	Classify Home Occupation Activities receiving five or fewer visits per year as "Moderate Impact"	CM Maio	started	Referral from 12/6/11.	LUP
2	Amend Zoning Code to facilitate remediation of toxic conditions in manufacturing districts	CMs Moore and Wozniak	started	Referral from 5/1/12.	LUP
3	Give Zoning discretion to deny new permits to individuals with outstanding code violations at other Berkeley sites	HAC	41	Referral from 9/9/14.	LUP, BSD
4	Referral to PlanComm to amend Zoning Ord to expand Medical Cannabis Cultivation beyond the M District	МСС	started	Referral from 11/18/14.	LUP
5	Initiate an area planning process with community outreach re future development on San Pablo Ave.	CMs Moore and Maio	23	Referral from 7/14/15.	LUP
6	Referral to City Manager, PlanComm, CEAC to consider requiring Green Storm water Infrastructure systems on all new large residential and commercial developments	CM Arreguin	started	Referral from 9/15/15.	LUP, TMD
7	"Green Affordable Housing": Consider revisions to parking requirements and project approval processes	CM Droste	started	Referral from 10/27/15.	LUP
8	Create new position of Housing Inspection and Community Services Manager	CM Arreguin	started	Referral from 12/1/15, revised/expanded on 6/27/17.	BSD
9	Referral to streamline permit process for housing projects which include > 50% affordable units (and other conditions)	CM Worthington	started	Referral from 1/19/16	LUP
10	Changes to Zoning Ordinance and other practices to improve Land Use Permit process	PDD C.Johnson	started	Direction from Council per staff request 1/26/16.	LUP
11	Referral to PlanComm, CEAC, Energy Comm to create Citywide Green Devt standards by extending C-DMU Green Building reqmts to all commercial districts	CM Arreguin	started	Referral from 4/26/16.	LUP, TMD, OESD
12	Referral to City Manager to develop Community Benefits in association with Telegraph (C-T) District dev't standards	CM Worthington	started	Referral from 7/12/16.	LUP
13	Improve customer service in PSC, including web-based solutions, better materials, case management for apps, etc	CM Arreguin	started	Referral from 7/19/16.	BSD
14	Referral to Planning Comm to consider expanding boundaries of Downtown Arts District and add allowable ground floor uses	Mayor Bates	17	Referral from 10/18/16.	LUP
15	Review square footage limits for certain business types in Elmwood under BMC 23E.44.040	Council	59	discussion on Elmwood business Referrar from 4/4/17. Duplicate or	LUP
16	Referral to Planning Comm to amend Zoning Ord to allow non- commercial ground floor uses	CM Worthington	started	previous referral from CM Wengraf 1/20/15	LUP
17	Referral to Planning Comm to draft an Ordinance to allow "Junior ADUs"	CIVIS Wengraf, Droste	20	Referral from 5/2/17.	LUP
	Refer to PlanComm, HAC, CM: Create pilot program for a City Density Bonus in Telegraph Commercial district, to generate in-lieu fees to use to build housing. Consider feasibility of requiring one FT apprentice for every \$3M construction costs.	CMs Worthington and Bartlett	56	Referral from 5/30/17	LUP
19	Referral to City Manager and EnergyComm to develop an Ord requiring EV charging infrastructure (as defined) on all new buildings	CM Bartlett	34	Referral from 6/13/17.	OESD
20	Referral to PlanComm to consider new Standard Condition of Approval to mitigate effects from outdoor air pollution on Indoor Air Quality	CEAC	27	Referral from 7/11/17.	LUP
21	Referral to CEAC to consider a South Berkeley Cigarette Butt Litter Prevention program	CM Bartlett	54	Referral from 7/11/17.	TMD
	Referral to CM-PC-ZAB-DRC: Revise General Plan and Zoning Ord to add written standards re: 1. Density by parcel; 2. Healthy/safety detriments; 3. Design review; and 4. View/shadow impacts	Mayor Arreguin	started	Referral from 7/11/17.	LUP
23	Referral to City Manager and Plan Comm to create a zoning overlay for Adeline Corridor area, with regulations to be adopted for purposes of setting processes to reach Community Benefits Agreements	CM Bartlett	10	Referral from 7/25/17.	LUP
24	Refer to PlanComm and CannaComm to create Ord to clarify City policy on cannabis re existing retail plant nurseries	CM Worthington	started	Referral from 7/25/17.	LUP
25	Return with Ord to waive mitigation/impact fees for Housing Trust fund projects, analyze other poss fee waivers, and send letter to BUSD encouraging same with its fees	CM Hahn	31	Referral from 9/12/17.	LUP
26	Referral to CEAC and City Manager to consider ordinance banning idling of vehicle engines	CM Bartlett	58	Referral from 9/12/17.	TMD
27	Referral to Health Comm and CEAC to consider Ord to ban use of receipt paper which includes BPA or other phenols	CM Davila	Comm	Referral from 10/17/17, amended to include refer to CEAC as well as HealthComm	TMD
28	Referral to CityMgr and PlanComm to amend Zoning Ord to increase max height by 20' and adjust FAR in area bounded by Bancroft, College, Dwight and Fulton	CM Worthington	16	Referral from 10/31/17.	LUP
29	Refer to CM and HAC to create a 2nd Dwelling Unit/ADU Pilot program to house homeless	CM Bartlett	13	Referral from 12/19/17.	LUP

#### **REFERRAL TRACKING, Planning Dept.**

Item 10 - Attachment 5 Planning Commission October 3, 2018

Updated 9/14/18

				ορααιοι	19/14/18
30	Referral to PlanComm to reclassify portion of site at 1050 Parker/2621 Tenth from MU-LI to C-W West Berkeley Commercial, and return to Council by 3/27/18.	Mayor Arreguin	57	Referral from 12/19/17.	LUP
31	Refer to PlannComm allowing certain internal remodeling activities with an AUP, rather than a UP, when existing non-conforming max lot coverage would not be increased	CM Maio	15	Referral from 2/27/18.	LUP
32	Refer to PlannComm to consider steps to address public safety issues raised by ADUs in Very High Fire Hazard zones	LUP	43	Referral from 2/27/18 under Item 22b re urban fire safety	LUP
33	Refer to Energy Comm to develop strategies and Draft EV Plan to encourage greater EV usage	CM Wengraf	35	Referral from 3/13/18.	OESD
34	Referral to CM and DisabilComm to revise City Elevator Ord to address concerns of diabled community	CM Worthington	6	Referral from 3/13/18.	BSD
35	Referral to PlanComm, two other Comms, and the City Manager to establish a "Health Equity + Innovation District"	CM Bartlett	Comm	Referral from 3/27/18	LUP?
36	Referral to CEAC to assess capacity to join outreach program re harmful plastic microfibers; staff to write letter to EBMUD reporting out CEAC info and asking re water sourcing, copy letter to Council as	CM Harrison	***	Referral from 4/24/18	TMD
37	Referral to CM for any "additional work beyond normal dev't review process" for proposed YSA Tiny Homes Village project	CM Bartlett	63	Referral from 4/24/18; see also annotated agenda	BSD/LUP
38	Refer to staff to develop policies to incentivize residential energy efficiency and electrification, in support of CAP goals. \$50K also referred to budget process to support this work	EnergyComm	22	Referral from 4/24/18; see also annotated agenda	OESD
39	Refer to CM and PlanComm to consider allowing conversion of commercial space to residential uses, in area bounded by College, Fulton, Bancroft, and Dwight	CM Worthington	25	Referral from 5/1/18; see also annotated agenda	LUP
40	Referral to PlanComm to consider Zoning Ord modifications to make zoning review process more clear and streamlined for small businesses	Econ Devt + PDD; FYI LUP	***	Referral from 5/15/18	LUP
41	Refer to the Energy Comm and Transportation Comm steps to make Berkeley a Fossil Fuel Free City (see numerous details)	CM Davila	***	Referral from 6/12/18; see annotated agenda for details	OESD
42	Refer to Energy Comm to study and report back on making Berkeley a "Carbon Sink" (under item declaring Climate Emergency)	CM Davila	***	Referral from 6/12/18; see annotated agenda for details	OESD
43	Refer to PlannComm and Adeline Corridor Process an Ord to prohibit new auto sales and auto uses in C-SA zones	Mayor Arreguin	***	Referral from 7/10/18; see annotated agenda for additional direction.	LUP
44	Ord allowing previously approved plant nurseries in area between San Pablo, Sixth, University and Dwight to become retail cannabis nurseries	CM Worthington	***	Referral from 7/31/18. City Atty to determine if PlanComm consider req'd first. If not, to AgCmte to sched. See also annotated Ag.	LUP
45	Request for Council to include input from disability community and others regarding ADU accessibility requirements before next ADU Ord revisions	Disability Comm	***	Referral from 9/13/18.	LUP
46	Referral to Planning Comm to consider revising Zoning Ord Secs 23C and 23E to make inclusionary housing requirements for Live/Work units consistent with other unit types	CM Harrison	***	Referral from 9/13/18.	LUP
47	Referral to PlanComm to consider changes to Zoning and Mini-Dorms Ords to give flexibility for accessory buildings in some cases	CM Wengraf	***	Referral from 9/13/18; also see supplemental memo.	LUP
48	Refer to PlannComm additional revisions to ADU Ordinance	CM Hahn	***	Referral from 9/13/18; also see amendments per annotated agenda.	LUP
ST1	Referral to CM, PlanComm: Return by July 2018 with ZO amend to allow ministerial approval of zoning-compliant Affordable Housing projects. Include appeal options, community meeting regmts	CM Droste	Short Term	Referral from 12/5/17. Staff to report back by July 2018	LUP

• ##s are rankings per most recent Council RRV, spring 2017

- "started" is a referral on which substantive work began before last Council RRV, thus not subject to re-ranking
- "\*\*\*" are unranked referrals, either adopted after the last RRV date, or directed exclusively to Commissions

REFERRALS	RANKING* - RRV & HAP	RESOURCES	ACTIVITIES	OUTPUTS
Affordable Housing Referrals		•	•	
_		Adeline consultant		
Adeline Community Benefits/Land Value Capture	10	Staff time		
		Staff time to write staff reports and		
Green Affordable Housing	started	zoning language		
		JSISHL Subcommittee	JSISHL will review state housing laws, provide recommendations, and review any	JSISHL will make recommendat
Streamline Permitting for Affordable Housing (JSISHL)	started	Staff time to write staff reports	new Zoning Lanuage	Council and the Planning Comm regarding direction on referrals
	Started	Staff time to write staff reports		
Student Housing Package	16, 56, and two started referrals	Consultant for CEQA analysis		
Density Bonus Referrals			•	
Develop Community Benefits with C-T development standards (see				
Student Housing Package)	started	Staff time to write staff reports		
Create pilot program for in-lieu fees for City Density Bonus (see				
Student Housing Package)	56	Staff time to write staff reports		
Revise General Plan & Zoning Ord. to add written standards including density standards for parcels	started	Consultant Staff time		
Amend Zoning Ord. to increase max height by 20' and adjust FAR in	Started			
area bounded by Bancroft, College, and Fulton (see Student Housing				
Package)	16	Staff time to write staff reports		
Other Housing Referrals		<b>.</b>	•	
ADUs in very high fire zones	43	Staff time to write staff reports		
		Consultant		
Housing Linkage Fees	started (short-term)	Staff time		
Junior ADUs	20	Staff time to write staff reports		
Research Tiny Homes, YSA Tiny Homes	63	Staff time to write staff reports		
Business Referrals				
Commercial Square Footage in C-E	59	Staff time to write staff reports		
Expand boundaries of Downtown Arts District	17	Staff time to write staff reports		
Flexible Ground Floor Uses	25 and one started referral	Staff time to write staff reports		
Moderate Impact Home Occupations	started	Staff time to write staff reports		
Small Business Package		LUP & OED staff time to write staff		
	started	reports and zoning language		
Miscellaneous Referrals			1	
Air Pollution (CEAC)	07	CEAC Staff time		
	27	Staff time		
		Cannabis Commission		
Comprehensive Cannabis Ordinance			Commission will review language and	Commission makes recommend
	3 started referrals	and staff reports	provide feedback	Council
Health Equity and Innovation District	49	Staff time to write staff reports		
Lower discretion for internal remodeling	14	Staff time to write staff reports		
Ŭ Ŭ		Funding		
San Pablo Ave Specific Area Plan		Staff time		
טמו ד מטוט תעב טאבטוווג תובמ דומוו	<u> </u>	Consultant?		
	23	Subcommittee?		
Toxic Remediation Regulations	started	Staff time to write staff reports		
Zasian Ostinanan Basisian Basist Diriya ( 0. Diriya		Consultant		
Zoning Ordinance Revision Project Phase 1 & Phase 2	started	ZORP Subcommittee Staff time		
Reclassify 1050 Paker from MU-LI to C-W	57	Staff time and ZAB		
Reciassily 1000 Pakel 1011 WO-LI 10 C-W	57	Stan time and ZAD		<u> </u>

\* "started" is a referral on which substantive work began before last Council RRV, thus not subject to re-ranking

#### Item 10 - Attachment 6 Planning Commission October 3, 2018

	OUTCOMES
endations to the Commission rrals	Create more affordable housing by creating streamlined permitting process for affordable housing developments
mendations to	Develop Zoning language for the Comprehensive Cannabis Ordinance to allow for adult-use and medicinal cannabis businesses

DATE:	October 3, 2018
SUBJECT:	Council work session on cannabis ordinances and selection process
FROM:	Elizabeth Greene, Senior Planner
TO:	Planning Commission

#### **Recommendation:**

Staff recommends that the Commission appoint a commissioner to attend the Council's October 9, 2018 work session regarding cannabis ordinances and selection process.

#### Background:

Cannabis laws in California have changed significantly in recent years. In particular, adult use of cannabis is now legal and a statewide regulatory framework has been developed to manage both the medicinal and adult use cannabis industry. Draft state regulations were published in December of 2017 and final regulations are expected by the end of 2018.

In parallel, a team of City staff is preparing draft ordinances to the Berkeley Municipal Code (BMC) and Zoning Ordinance to address these new state regulations, as well as a selection process for retailers and large cultivators. In early 2018, the first draft of these documents was reviewed by three city commissions: Cannabis Commission, Community Health Commission and the Planning Commission. The Planning Commission reviewed changes to the Zoning Ordinance on February 21, 2018 and its recommendations were forwarded to the Council (see attachment).

The Council considered a summary of the draft ordinances and selection process, as well as commission recommendations, at the March 20, 2018 work session. At that time, the Council asked staff to bring back additional information from the state and local jurisdictions to consider alongside the draft ordinances. The Council also suggested that a member of each commission providing recommendations attend the next work session to respond to any Council questions about the recommendations.

The next work session is scheduled for October 9, 2018. The Council will review the additional information and give direction on next steps for the cannabis ordinances, focusing on the following key issues:

- Quotas for retail cannabis businesses;
- Buffers between cannabis retailers;
- Approval process for cannabis businesses (i.e., levels of discretion);
- Integrating equity into Berkeley cannabis policies;
- Retail nurseries; and
- Residential collectives.

The Council will not make any decisions at this meeting, but will provide guidance so staff can develop final cannabis ordinance language for commission and City Council review.

Attachment: Matrix of Commission Cannabis Recommendations

Торіс	Subtopic	Staff Proposed Regulations (Ordinance)	Cannabis Commission (5 mtgs, see dates below)	Planning Commission (2-21-18)	Community Health Commission (3-22-18)
Retail: Medicinal Use	Location	All C-prefixed Districts (ZO 23C.25.010.F)	Agree with staff (3-15- 18)	Agree with staff	No recommendation
	Quota limit	Quota (ZO 23C.25.010.F)	No quota requirement (2-1-18) (Recommended limit of 32 in selection process discussion – 3-1-18)	Quota by zoning district, limited to 18. But requested Council to refer back to PC consideration of quotas for methods of distribution.	Either 1) No additional Retailers OR 2) 1-2 new Retailers, restricted to equity applicants
	Buffer	600' from schools and other cannabis Retailers (ZO 23C.25.010.B). 10-9-18 – Staff is also recommending a 600- foot buffer from five city- run community centers and the city-run skate park.	Agree with staff and interested in creating different buffers for businesses selling non- smokable products (2- 1-18, 3-15-18) No review of community center and skate park recommendation.	Agree with staff and requested Council to refer back to PC consideration of buffers for methods of distribution. No review of community center and skate park recommendation.	1,000 feet from K-12 schools, junior colleges, colleges, universities, day care centers, parks, youth centers and libraries. No review of community center and skate park recommendation.
	Security	Requirements for video cameras, alarms, lighting, security guards, bars on windows (if no guards after business hours), secure storage of product and cash, encourage transactions other than cash whenever feasible, with addition that any State requirements that are	Agree with staff (2-1- 18)	Not in Zoning Ordinance.	No recommendation

Торіс	Subtopic	Staff Proposed Regulations (Ordinance)	Cannabis Commission (5 mtgs, see dates below)	Planning Commission (2-21-18)	Community Health Commission (3-22-18)
		stricter will apply (BMC 12.21.040.G)			
	On-site consumption	Language clarified to specifically allow non- combustible consumption at Retailers which allow customer visits. Removed language about smoking of cannabis within 50 feet of a Retailer (BMC 12.21.040.I and 12.22.040.G)	Agree with staff (3-15- 18)	Not in Zoning Ordinance	Prohibit on-site consumption of recreational cannabis.
	Level of discretion	ZC and possible selection process	Agree with staff (3-15- 18)	Agree with staff, and requested Council to refer back to PC consideration of buffers for methods of distribution.	Conditional Use Permit (equivalent to a Use Permit)
	Free cannabis for low-income patients	Medicinal Cannabis Retailers must provide at least 2% of product sold to low-income Patients (BMC 12.22.1.6)	Agree with staff (3-15- 18)	Not in Zoning Ordinance	No cannabis shall be provided for less than the listed price.
	Selection process	TBD, see Selection Process section (under Other topic)	Agree with staff (3-15- 18)	Not in Zoning Ordinance	No recommendation
	Delivery regulations	Same delivery regulations as for delivery-only	Agree with staff (3-15- 18)	Not in Zoning Ordinance	Only allow delivery of medicinal cannabis

Торіс	Subtopic	Staff Proposed Regulations (Ordinance)	Cannabis Commission (5 mtgs, see dates below)	Planning Commission (2-21-18)	Community Health Commission (3-22-18)
		dispensaries (BMC 12.22.040.H)			
Retail: Adult Use (No current regs. Proposed regs same as medicinal, except as shown)	Location	All C-prefixed districts (ZO 23C.25.010.G)	Agree with staff (3-15- 18)	Agree with staff	No recommendation
	Quota limit	Quota by zoning district, number not defined (Included in Medicinal Retailer quota) (ZO 23C.25.010.G)	No quota (2-1-18) (Recommended limit of 32 in selection process discussion – 3-1-18)	Quota by zoning district, limited to 12 (not included with Medicinal Retailer quota). See request regarding quotas under Medicinal Retailers.	Either 3) No additional Retailers OR 4) 1-2 new Retailers, restricted to equity applicants
	Level of discretion	ZC and possible selection process	Agree with staff (3-15- 18)	Agree with staff. See request regarding levels of discretion under Medicinal Retailers.	Conditional Use Permit (equivalent to a Use Permit)
Retail: Delivery- only ("Existing regs" are those proposed by Cann Comm and Planning Comm)	Location	All C-prefixed districts (not on ground floor adjacent to street frontage) and in M- prefixed districts as an ancillary use to another cannabis business (recommended by staff) (ZO 23C.25.010.H.2)	Agree with staff (3-15- 18)	Agree with staff	No recommendation
	Quota limit	None (ZO 23C.25.010.H.1)	No quota (agrees with current staff recommendation) (2-1- 18)	10 or greater (staff's recommendation at time of meeting)	No comment on number, but should be restricted to medicinal cannabis deliveries
	Buffer	600' from schools and other cannabis Retailers (ZO 23C.25.010.B)	300' from schools, no buffer from other Retailers (2-1-18)	Agree with staff	No recommendation

Page 4 of 15

Торіс	Subtopic	Staff Proposed Regulations (Ordinance)	Cannabis Commission (5 mtgs, see dates below)	Planning Commission (2-21-18)	Community Health Commission (3-22-18)
	Level of discretion	ZC and possible selection process	Agree with staff (3-15- 18)	Agree with staff	No recommendation
	Selection process	Same selection process as other Retailers	Agree with staff (3-15- 18)		No recommendation
Delivery- specific requirements		Same, but deliveries can only be to a residence. Regulations will apply to any Retailer making deliveries to patients.	Agree with staff (3-15- 18)		No recommendation
		(BMC 12.22.040.H)			

Торіс	Subtopic	Staff Proposed Regulations (Ordinance)	Cannabis Commission (6 mtgs, see dates below)	Planning Commission (2-21-18) (only reviewed Zoning Ordinance language)	Community Health Commission (3-22-18)
Cultivation	Location	M District (ZO 23C.25.020.A)	All M-prefixed districts with a ZC, and in other districts on a case-by- case basis for equity or pre-existing businesses (2-22-18)	Agree with staff	No comments on cultivation businesses
	Size	Same maximum size, but measured by canopy area (ZO 23C.25.020.A.3)	Agree with staff (2-22- 18)	Not in Zoning Ordinance	
	Quota limit	180,000 sf cap still applies. Numeric limit of 6 for businesses between 10,001 sf and 22,000 sf. No numeric limit for businesses under 10,000 sf, but 180,000 cap applies (ZO 23C.25.020.A.4, 5 and 6)	Agree with staff (2-22- 18)	Agree with staff	
	Buffer	300' away from schools with K-12 students (ZO 23C.25.020.C)	Agree with staff (2-22- 18)	Agree with staff	
	Security	Same, with addition that any State requirements that are stricter will apply (BMC 12.21.040.G)	Agree with staff, except remove requirement for security guards (3-15- 18)	Not in Zoning Ordinance	
	On-site consumption	Same, except remove BMC 12.25.050.G.4 (BMC 12.21.040.I and 12.22.040.G)	Agree with staff (2-22- 18)	Not in Zoning Ordinance	

Page 6 of 15

Level of	ZC and selection process if	Agree with staff (3-15-	Agree with staff	
discretion	large cultivator	18)		
Selection	Yes for cultivators 10,000	Agree with staff (3-15-	Not in Zoning	
process	of canopy area or greater.	18)	Ordinance	
	No selection process for			
	smaller cultivators.			
Nurseries	Businesses applying for a	No recommendation –	Agree with staff. Rec	
	State Nursery permit must	waiting for more	Council refer back to	
	obtain the specific permits	information from State	PC to allow incidental	
	required for cultivation	(5-3-18)	cannabis sales of	
	use at the site. (BMC		clones and seed at	
	12.21.020 (definition)		existing ornamental	
			nurseries.	

Торіс	Subtopic	Staff Proposed Regulations (Ordinance)	Cannabis Commission (6 mtgs, see dates below)	Planning Commission (2-21-18)	Community Health Commission (recommendations expected 3-22-18)
Manufacturing	Location	Same as non-cannabis light manufacturers (ZO 23C.25.030)	Agree with staff (4-5- 18)	Agree with staff	No comments on manufacturing businesses
	Quota limit	No quota (not mentioned)	Agree with staff (4-5- 18)	Agree with staff	
	Buffer	300' away from schools with K-12 students (ZO 23C.25.020.B)	Agree with staff (4-5- 18)	Agree with staff	
	Security	Same as dispensaries, cultivators and distributors for security, lighting, alarm system, storage of product and cash. No local requirement for guards and cameras. (BMC 12.21.040.G)	Agree with staff, except remove requirement for security guards (3-15- 18)	Not in Zoning Ordinance	
	On-site consumption	Only permitted at Retailers (BMC 12.22.040.G.2)	Agree with staff (4-5- 18)	Not in Zoning Ordinance	
	Level of discretion	ZC	Agree with staff (4-5- 18)	Agree with staff	
Testing Labs (same as Manufacturing, except as shown)	Location, changing location, expansion	Same (ZO 23C.25.030)	Remove requirement for security guards (3- 15-18).	Agree with staff	No comments on Testing Labs
Distributor (same as	Security	Same as Retailer and Cultivator (BMC 12.21.040.G)	Agree with staff, except remove requirement for	Not in Zoning Ordinance	No comments on Distributors

Manufacturing, except as shown)			security guards (3-15- 18)		
	Location, changing location expansion	Same as non-cannabis Wholesale Use (ZO 23C.25.030)	Agree with staff (4-5- 18)	Agree with staff	
Microbusiness		No specific microbusiness license – business could operate as microbusinesses subject to meeting the requirements of each activity conducted on the premises	Agree with staff (3-15- 18)	Not in Zoning Ordinance	No comments on Microbusinesses

Торіс	Subtopic	Staff Proposed Regulations (Ordinance)	Cannabis Commission (6 mtgs, see dates below)	Planning Commission (2-21-18)	Community Health Commission (3-22-18)
General for all businesses	New definitions	Added new definitions to address new State regulations (BMC 12.21.020)	Agree with staff (3-15- 18)	Not in Zoning Ordinance	No recommendation
	Revised definitions	Revised definitions to address new State regulations (BMC 12.21.020)	Agree with staff (3-15- 18)	Not in Zoning Ordinance	No recommendation
	Patient requirements and physician recommendations	Remove references to membership requirements, including BMC 12.23.030.B and D, and 12.27.050.D (BMC 12.21.040)	Agree with staff (3-15- 18)	Not in Zoning Ordinance	No recommendation
	Ownership/profit status	Removed both requirements	Agree with staff (3-15- 18)	Not in Zoning Ordinance	No recommendation
	Background checks	Removed requirement – defer to State.	Agree with staff (3-15- 18)	Not in Zoning Ordinance	No recommendation
	Odor control	Odor control plan language added (BMC 12.21.040.E)	Agree with staff (3-15- 18)	Not in Zoning Ordinance	No recommendation
	Non-diversion plan	Expanded to all Cannabis Businesses (BMC 12.21.040.F)	Agree with staff (3-15- 18)	Not in Zoning Ordinance	No recommendation
	Neighborhood compatibility	Expanded to all Cannabis Businesses, with no requirements for guards at Manufacturers and Testing Labs. Retailers shall provide Police and nearby residents contact	Agree with staff (3-15- 18)	Not in Zoning Ordinance	No recommendation

Page 10 of 15

Торіс	Subtopic	Staff Proposed Regulations (Ordinance)	Cannabis Commission (6 mtgs, see dates below)	Planning Commission (2-21-18)	Community Health Commission (3-22-18)
		information for the business. Remove hours of operations for Dispensaries. (BMC 12.21.040.H)			
	Security	Expanded to all Cannabis Businesses, with no requirements for guards and bars on windows at Manufacturers and Testing Labs (BMC 12.21.040.G)	Agree with staff (3-15- 18)	Not in Zoning Ordinance	No recommendation
	Sale/consumption of tobacco and alcohol	Not permitted at any Cannabis Business per state law (BMC 12.21.040.1)	Agree with staff (3-15- 18)	Not in Zoning Ordinance	Agree with staff
	Consumption of cannabis by patients	Add language about consumption being prohibited in public places. Remove language about smoking prohibition within 50' of Dispensaries (BMC 12.21.040.1, 12.22.040.G)	Agree with staff (3-15- 18)	Not in Zoning Ordinance	No recommendation
	Accessibility	Same; add language that expansions of existing businesses must meet ADA requirements (BMC 12.22.040.E)	Agree with staff (3-15- 18)	Not in Zoning Ordinance	No recommendation
	Exterior signage	Allow for customer-serving retail at half of amount allowed per other retail requirements; delivery-	Agree with staff (3-15- 18)	Not in Zoning Ordinance	No recommendation

Page 11 of 15

Торіс	Subtopic	Staff Proposed Regulations (Ordinance)	Cannabis Commission (6 mtgs, see dates below)	Planning Commission (2-21-18)	Community Health Commission (3-22-18)
		only Retail subject to Business complex sign standards; limit other non- customer businesses to 12 square feet (BMC 12.21.040.J, 20.40)			
	Records/reporting requirements	Expanded to all cannabis businesses. Removed reference to not-for-profit status, and reporting of convictions. (BMC 12.21.050)	Agree with staff (3-15- 18)	Not in Zoning Ordinance	No recommendation
	Ranking and Allocation	Expanded to all Retailers and Major Cultivators. Minor changes to language. (BMC 12.22.020)	Agree with staff (3-15- 18)	Not in Zoning Ordinance	No recommendation
	Confidentiality of information	Same, but remove language regarding Medical membership records (BMC 12.21.070)	Agree with staff (3-15- 18)	Not in Zoning Ordinance	No recommendation
	Authority of City Manager	Added subsection to allow City Manager to require businesses to obtain operating permits from Fire, Toxics and other divisions as necessary to ensure public safety. (BMC 12.21.080, 12.22.160)	Agree with staff (3-15- 18)	Not in Zoning Ordinance	No recommendation
	Abatement of violations	Same (BMC 12.21.090)	Agree with staff (3-15- 18)	Not in Zoning Ordinance	No recommendation

Торіс	Subtopic	Staff Proposed Regulations (Ordinance)	Cannabis Commission (6 mtgs, see dates below)	Planning Commission (2-21-18)	Community Health Commission (3-22-18)
	Fees	Same (BMC 12.21.100 12.22.150)	Agree with staff (3-15- 18)	Not in Zoning Ordinance	No recommendation
	Severability	Same (BMC 12.21.110, 12.22.170)	Agree with staff (3-15- 18)	Not in Zoning Ordinance	No recommendation
Other					
	Use tables	Cannabis uses shown in use tables (Non- Residential District Uses Tables in the ZO)	Agree with staff (3-15- 18)	Not in Zoning Ordinance	No recommendation
	Growing in backyards	Not mentioned, allowed per State law	Agree with staff (3-15- 18)	Not in Zoning Ordinance	No recommendation
	Billboards and other advertising	Prohibited in publicly visible locations, except on commercial vehicles used to transport cannabis product.	Agree with staff (3-15- 18)	Not in Zoning Ordinance	No advertising in any publicly visible location within 1,400 feet of the perimeter of any school.
	Lounges	Staff recommends considering the use a Retail (storefront) use, which would need a Retailer license (BMC 12.22.040.G)	Agree with staff (3-15- 18)	Not in Zoning Ordinance	Prohibit any on-site consumption of recreational cannabis
	Temporary events	Prohibited (BMC 12.22.100)	Agree with staff (3-15- 18)	Not in Zoning Ordinance	No recommendation
	Residential collectives	Prohibited after 1-9-19 per State. Can continue until that time under existing residential collective	Agree with staff (3-15- 18)	Not in Zoning Ordinance	No recommendation

Торіс	Subtopic	Staff Proposed Regulations (Ordinance)	Cannabis Commission (6 mtgs, see dates below)	Planning Commission (2-21-18)	Community Health Commission (3-22-18)
		regulations(BMC 12.22.120-140)			
	Selection Process (equity, community benefit requirements, etc.)	No recommendation. Provided options for quotas by zoning districts, no selection process or lottery selection, modify buffers if no selection process, releasing quota slots in batches, allocate first slots to equity candidates, create an Equity Fund.	Create process for store front Retailers and large Cultivators that allocates half the slots to equity businesses, with lottery process to select candidates. Equity businesses defined as businesses owned by a majority (51%) of persons who have been impacted (directly or generationally) by War on Drugs (history of cannabis or cannabis- related convictions/citations), with some consideration given for low-income status. Create Equity Fund to support equity businesses. (3-15-18)	Not in Zoning Ordinance	No recommendation
	Not-for-profit	Only collectives must operate on a not-for-profit basis. (12.22.130.D)	Agree with staff (3-15- 18)	Not in Zoning Ordinance	No recommendation

Торіс	Subtopic	Staff Proposed Regulations (Ordinance)	Cannabis Commission (6 mtgs, see dates below)	Planning Commission (2-21-18)	Community Health Commission (3-22-18)
	Operating Permit	Operating permits for all cannabis businesses may be required by the City Manager (12.21.080.C and 12.22.160.C)	Agree with staff (3-15- 18)	Not in Zoning Ordinance	No recommendation
	Restrictions on products sold by Retailers	No recommendation – follow state law		Not in Zoning Ordinance	Products that are attractive to children or youth, with a characterizing flavor, with high THC content, or that could be easily confused with a commercially available, non- cannabis food. Retailers would also be restricted to sell no more than 10 product variations of edible cannabis products.
	Warnings on packaging	No recommendation – follow state law		Not in Zoning Ordinance	Provide exit packaging regarding pregnancy, breastfeeding, driving under the influence, impact on brain development, schizophrenia and breathing problems.
	Warnings in stores	Provide in-store warnings related to driving under the influence, no testing	Agree with staff (3-15- 18)	Not in Zoning Ordinance	Provide in-store warnings related to pregnancy,

Page 15 of 15

Торіс	Subtopic	Staff Proposed Regulations (Ordinance)	Cannabis Commission (6 mtgs, see dates below)	Planning Commission (2-21-18)	Community Health Commission (3-22-18)
		for product efficacy or health risks, restriction to medicinal cannabis to persons who are patients, prohibition of diversion of product, no sales of adult use cannabis to persons under 21.			breastfeeding, driving under the influence, impacts on brain development, schizophrenia, breathing problems, and possible legal implications of possession by immigrants, parolees and persons ages 18 – 20.

From: Sent: To: Subject: Steve Martinot <martinot4@gmail.com> Tuesday, September 11, 2018 8:35 PM Pearson, Alene; Chris Schildt Renewed request for agendizing new zoning overlay for south Berkeley

Hi, Alene,

I would like to renew my request that the issue of a new zoning overlay for south Berkeley, as was referred to the Planning Commission by City Council, be put on the agenda soon.

The main reason the neighborhood is concerned about the Honda dealership and the permission given auto service centers by the existing zoning overlay, is that Honda has a larger operation than they originally outlined for the City Council and the ZAB, and are looking to expand. Insofar as the neighborhood has been against permitting Honda to set up shop along Shattuck Ave. in the first place, it is now doubly concerned about the possibility of expansion of the auto service center from its present size and operation. This would logically mean the removal of nearby stores, such as Sconehenge, and expansion into surrounding open spaces.

This is in addition to the fact that the neighborhood was never given a chance of voice its concerns publicly or debate the issue when the present overlay was under consideration by City Council,

Since neither the city nor Honda has been interested in giving the neighborhood a voice in this issue, it should at least behoove the Planning Commission to hold a public hearing on it, and make some recommendations to City Council that represent the community.

I therefore ask you to please put the issue of a new zoning overlay for that area on the Planning Commission agenda soon, so that we can give the neighborhood a voice, and not be running roughshod over the interests of the community.

Steve Martinot

PS: please distribute this message, along with the one I sent you earlier, to the entire Commission.

From: Sent: To: Cc: Subject: Steve Martinot <martinot4@gmail.com> Tuesday, July 31, 2018 12:03 PM Pearson, Alene Chris Schildt An agenda request

Dear Alene,

In the context of the recent presentations by Alisa Shen to the Planning Commission about the development of an Adeline Corridor Plan, there is an auxiliary issue relating to the topic that I would like to bring to your attention.

As you are no doubt aware, a Zoning Overlay was passed by City Council a couple of years ago granting Honda access to the zone C-SA as an auto sales and service enterprise to be located at the former Any Mountain and Berkeley Bowl site on Shattuck Ave. As you may be aware, there has been (up to the present) some serious objection by the surrounding neighborhood to Honda's proposed operations at that site. Pursuant to those objections, organizations of neighbors have been requesting a zoning ordinance that would prohibit new auto uses and sales in the C-SA zone.

On July 10, 2018, City Council passed a resolution to refer this matter to the Planning Commission. In its recommendation, City Council states it wishes the Planning Commission "to develop an ordinance that would prohibit new auto uses and sales in C-SA zones."

I am writing to you now, in the interest of various neighborhood groups, to request that this matter be brought to the Planning Commission as soon as possible. I realize that our next meeting of the Commission will be in September. But I think that if this issue could be included in the Commission agenda as soon as we reconvene, it would be a service to the community. Thank you,

Respectfully,

Steve Martinot

Planning Commissioner



Berkeley City Council

ACTION CALENDAR July 10, 2018 (Continued from June 12, 2018)

To: Honorable Members of the City Council

From: Mayor Jesse Arreguín and Councilmembers Ben Bartlett and Sophie Hahn

Subject: Auto Sales in Commercial South Area (C-SA) Zones

### RECOMMENDATION

Refer to the Planning Commission and the Adeline Corridor Planning Process to develop an ordinance that would prohibit new auto uses and auto sales in C-SA zones.

### BACKGROUND

In the early 1990s, automotive sales in Commercial South Area (C-SA) zones were prohibited, however, existing dealerships were considered legal non-conforming uses. The C-SA district is located in south Berkeley and includes Adeline Street and Shattuck Avenue from Dwight Way to the city border, Ashby Avenue between Martin Luther King Jr. Way and Lorina Street, Alcatraz Avenue from west of King Street to east of Dover Street, and Sacramento Street from Oregon Street to Alcatraz/city border.

Plans for a mixed-use development on the site of Berkeley Honda at Shattuck/Parker were announced in 2008. After discussing the allowance of new auto uses in C-SA areas with stakeholders for several years, an amendment to the Berkeley Municipal Code under Ordinance No. 7,304-N.S was enacted in July 2013. This amendment addressed Berkeley Honda's desire to stay in close proximity to other existing dealerships in lieu of relocating to other areas of the City where auto uses are allowed, such as West Berkeley. As a result of this ordinance change, Berkeley Honda was able to move a couple of blocks south from its old site to its current location at the former Any Mountain and Berkeley Bowl site.

With the Honda relocation complete, many of the amendments passed in 2013 have now served their purpose and are no longer needed. In addition, dealerships and the ancillary use of auto repair have increased parking demands both for visitors and auto repair staging. The dealership parking demands combined with new development projects that contain limited parking capacity have significant impact on dense neighborhoods that are historically "under-parked".

The Planning Commission was charged with developing Ordinance No. 7,304-N.S in 2011 and currently the City is undertaking a community engagement process in the development of a new plan for the Adeline Corridor. Suggested amendments have

Auto Sales in Commercial South Area (C-SA) Zones

ACTION CALENDAR July 10, 2018

been submitted by the neighborhoods for consideration and are included as Attachment 2.

FINANCIAL IMPLICATIONS Staff time

## ENVIRONMENTAL SUSTAINABILITY

Prohibiting new auto uses is consistent with the goals of the Berkeley Climate Action Plan.

CONTACT PERSONMayor Jesse Arreguín510-981-7100

Attachments:

- 1: Ordinance No. 7,304-N.S.
- 2: Neighborhood suggested amendment

### ORDINANCE NO. 7,304-N.S.

AMENDING THE C-SA DISTRICT TO ALLOW SALE OF AUTOMOBILES AND MOTORCYCLES WITH OUTDOOR ACTIVITIES IN THE DEALERSHIP OVERLAY AREA AND INDOOR-ONLY OPERATIONS THROUGHOUT THE DISTRICT; AMENDING BERKELEY MUNICIPAL CODE CHAPTER 23E.52 AND SECTION 23F.04.010

BE IT ORDAINED by the Council of the City of Berkeley as follows:

<u>Section 1.</u> That the "Automobile and Other Vehicle Oriented Uses" section of Berkeley Municipal Code Table 23E.52.030 is amended to read as follows:

Table 23E.52.030						
Use and Required Permits						
Use	Classification	Special Requirements (if any)				
Automobile and Other Vehiclo Oriented U	læs					
Automobile Parts Stores	ZC*	Excluding service of auto parts				
Automobile and Motorcycle Repair and Service, including Parts Service	Prohibited					
Automobile and Motorcycle Sales Exclusively indoor operations With outdoor activities	ZC* UP(PH)	Subject to additional requirements, see 23E.52.070.F. Uses with outdoor activities limited to the Dealership Overlay Area by Section 23E.52.060.E.				
Automobile and Motorcycle Rentals	Prohibited					
Automobile Washes, Mechanical or Self- Service	Prohibited					
Automobile Wrecking Establishments	Prohibited					
Gasoline/Automobile Fuel Stations	UP(PH)					
Recreational Vehicle and Trailers Sales and Rental	Prohibited	Including Boats				
Tire Sales/Service Stores	Prohibited					

<u>Section 2.</u> That a new subdivision (E) is added to Berkeley Municipal Code section 23E.52.060 to read as follows:

E. New or relocated automobile or motorcycle sales uses with outdoor activities, including but not limited to storage and display of vehicle inventory, shall be limited to the Dealership Overlay Area, which includes all lots with a frontage on Adeline Street, Shattuck Avenue or Ashby Avenue between Dwight Way and the south side of Alcatraz Street, with the exceptions of the Ashby BART Station block and all lots confronting this block and lots with frontage exclusively on Shattuck Avenue south of Ashby Avenue.

<u>Section 3.</u> That Berkeley Municipal Code subdivision 23E.52.070.B is amended to read as follows:

B. The height for a Main Building shall not exceed the following limits, and shall satisfy the following requirements:

1. For those blocks and portions of blocks of the District adjacent to Shattuck Avenue between Dwight Way on the north and Parker Street on the south:

<u>Use Type</u>	Height (ft.)	Stories (number)
Commercial only	36	3
Mixed Use*	60	5*
Other uses	36	3
Residential only	60	5
*In Mixed Use buildings, the third, purposes entirely.	fourth and fifth floors shall be	used for residential

2. For those portions of the District adjacent to Shattuck Avenue between Parker Street on the north and Ward Street on the south, and those properties bounded by Adeline Street, Shattuck Avenue, and Russell Street:

	Use Type		Height (ft.)	Stories (number)
Commercial only		24		2
Mixed Use*		50		4*
Other uses		24		2
Residential only		50		4

\*In Mixed Use buildings, the third and fourth floors shall be used for residential purposes entirely.

3. For all other properties classified in the District:

<u>Use Type</u>	<u>Height (ft.)</u>	Stories (number)
Commercial only	24	2
Mixed Use*	36	3*
Other uses	24	2
Residential only	36	3
*In Mixed Use buildings, the third f	loor shall be used for resident	ial purposes entirely.

<u>Section 4.</u> That a new subdivision (F) is added to Berkeley Municipal Code section 23E.52.070 to read as follows:

- F. New or relocated automobile or motorcycle sales uses are subject to the following standards. Expansions or modifications of existing uses are encouraged to meet these standards where feasible and shall not worsen a non-conformity with these standards. These standards may be modified by an AUP subject to Section 23E.52.090.E.
  - 1. Outdoor vehicle display shall only be permitted along Shattuck Avenue and Adeline Street and shall be limited to 30 percent of the lot frontage on those streets;
  - 2. A maximum of 40 percent of the lot area may be used for outdoor uses, including but not limited to vehicle display and storage. Adequate landscaping and/or fencing shall be used to filter the view of outdoor uses from the adjacent right-of-way and abutting properties, with the exception of outdoor vehicle display;
  - 3. Vehicle and repair service entries may not exceed 20 percent of the primary lot frontage, no entrance may exceed a width of 20 feet. The primary street frontage is the frontage towards which the primary building entrance is oriented;
  - 4. At least 60 percent of any new building shall be within 10 feet of the right of way along the primary street frontage and 60 percent of the street-facing façade shall be comprised of clear glass;
  - 5. All vehicle repair activities shall be conducted indoors;
  - 6. All noise-generating equipment and activities, such as vehicle repair, shall be shielded by noise-attenuating materials; outdoor amplification is prohibited;
  - 7. Exterior light standards and fixtures shall not be taller than 20 feet, shall achieve uniform light coverage and minimize glare, shall use light cutoffs to control light spillover onto adjacent properties and urban sky glow, and shall use low energy light fixtures consistent with the City's goals for energy efficiency; and
  - 8. No vehicles shall be stored in the public-right-of way.

<u>Section 5.</u> That Berkeley Municipal Code Table 23E.52.080 is amended to read as follows:

Table 23E.52.080				
Parking Required				
Use	Number of spaces			
Libraries	One per 500 sq. ft. of floor area that is publicly accessible			
Medical Practitioner Offices	One per 300 sq. ft. of floor area			
Quick or Full Service Restaurants	One per 300 sq. ft. of floor area			
Residential Uses, Nursing Homes	Refer to R-4 Standards, Section 23D.40.080			
Automobile and Motorcycle Sales	One per 1,000 sq. ft. of floor area			

<u>Section 6.</u> That a new subdivision (E) is added to Berkeley Municipal Code section 23E.52.090 to read as follows:

E. The Zoning Officer may approve a modification of the standards applicable to new or relocated automobile or motorcycle sales uses if it finds that doing so is necessary to facilitate incorporation of an existing structure, to achieve greater consistency with the surrounding street pattern, to buffer impacts to an adjacent residential district, or to accommodate dealership operations.

<u>Section 7.</u> That Berkeley Municipal Code Section 23F.04.010 is amended to include the definitions of "Automobile Sales" and "Motorcycle and small vehicle sales" as follows:

**Automobile Sales:** An establishment which sells, or leases long-term, new, used or pre-owned automobiles or trucks; restored vintage, specialty, or antique automobiles or trucks; or automobiles or trucks refurbished for alternative fuels (alternative to conventional gasoline). Ancillary uses and services that are supporting of an automobile sales use may include the sale and installation of automobile parts, accessories and equipment; repair, maintenance, bodywork and other service of automobiles; loaning of vehicles to service patrons; storage of vehicles outdoors; and automobile washes.

**Motorcycle and small vehicle sales:** An establishment which sells, or leases longterm, new, used or pre-owned, motorized vehicles other than passenger automobiles and trucks, which are characterized by fewer than four wheels or a minimal frame, including but not limited to motorcycles, scooters, three-wheel motorcycles, electric carts, electric scooters, and such vehicles design or refurbished for alternative fuels/power sources (alternative to conventional gasoline).

<u>Section 8.</u> Copies of this Ordinance shall be posted for two days prior to adoption in the display case located near the walkway in front of Council Chambers, 2134 Martin Luther King Jr. Way. Within 15 days of adoption, copies of this Ordinance shall be filed at each branch of the Berkeley Public Library and the title shall be published in a newspaper of general circulation.

\* \* \* \* \* \*

Ordinance No. 7,304-N.S.

At a regular meeting of the Council of the City of Berkeley held on July 2, 2013 this Ordinance was passed to print and ordered published by posting by the following vote:

Ayes: Anderson, Arreguin, Capitelli, Maio, Moore, Wengraf, Worthington, Wozniak and Bates.

Noes: None.

Absent: None.

At a regular meeting of the Council of the City of Berkeley held on July 16, 2013, this Ordinance was adopted by the following vote:

Ayes: Anderson, Arreguin, Capitelli, Maio, Moore, Wengraf, Worthington and Wozniak.

Noes: None.

Absent: Bates.

Linda Maio, Mayor Pro Tempore

ATTEST:

Mark Numainville, CMC, City Clerk

Date signed: July 22, 2013

### Proposal for Eliminating Auto Uses in the C-SA Zone Submitted to Mayor Jesse Arreguín by the 2777 Shattuck Neighbors Contacts: Marianne Sluis (510) 704-9534, mqsluis@mac.com Christina Oatfield (415) 828-5627, christinaoatfield@gmail.com

### **OPTIONAL LEGISLATIVE INTENT LANGUAGE:**

Whereas, auto sales are generally not consistent with other types of retail uses and are generally not permitted in commercial retail districts in Berkeley.

Whereas, auto sales and service uses do not promote a pedestrian-friendly environment and the City has repeatedly determined that pedestrian safety and character is important in Berkeley neighborhoods and commercial areas.

Whereas, auto sales with semi-industrial uses such as repair are not appropriate in Berkeley neighborhoods where the pedestrian experience should be the priority.

Whereas, auto uses in the C-SA district are inconsistent with numerous city plans, including the Pedestrian Master Plan, the Bicycle Plan, the South Shattuck Strategic Plan, the Climate Action Plan, and the General Plan.

### **ORDINANCE LANGUAGE:**

### Therefore, **BE IT ORDAINED by the Council of the City of Berkeley as follows:**

### Table 23E.52.030:

That the "Automobile and Other Vehicle Oriented Uses" section of Berkeley Municipal Code Table 23E.52.030 is amended to read as follows:

[insert table revised as follows: Under Automobile and Other Vehicle Oriented Uses, change "Automobile and Motorcycle Sales..." to "Prohibited" for both types of sales (indoor and outdoor).]

### 23E.52.060:

That subdivision E under section 23E.52.060 is replaced with the following:

1. A use classified as an Automobile or Other Vehicle-Oriented Use may only be established on a site which was legally used or approved for use as an Automobile or Other Vehicle Oriented Use (such sites are hereinafter designated as automotive sites).

2. On an automotive site, if the automotive use is discontinued for any period it may not be reestablished.

### 23E.52.070:

Subdivision F is replaced by the following:

no expansions or modifications of existing automobile or motorcycle sales uses are permitted.

### Table 23E.52.080:

That the last line of Table 23E.52.080 regarding "Automobile and Motorcycle Sales" is removed.

### 23E.52.090:

That subdivision E is removed from section 23E.52.090.

Copies of this Ordinance shall be posted for two days prior to adoption in the display case located near the walkway in front of Council Chambers, 2134 Martin Luther King Jr. Way. Within 15 days of adoption, copies of this Ordinance shall be filed at each branch of the Berkeley Public Library and the title shall be published in a newspaper of general circulation.