

## INDEPENDENT REDISTRICTING COMMISSION



Mapping Berkeley Communities: Redistricting by the People

# Draft City Council District Map:

## "BLUE MAP"

Published January 20, 2022

Contact the Independent Redistricting Commission: <a href="mailto:redistricting@cityofberkeley.info">redistricting@cityofberkeley.info</a> | (510) 981-6900 2180 Milvia Street, 1st Floor, Berkeley, CA 94704. To obtain additional redistricting information and view the draft maps in an interactive online map, please visit <a href="https://www.cityofberkeley.info/redistricting">www.cityofberkeley.info/redistricting</a>

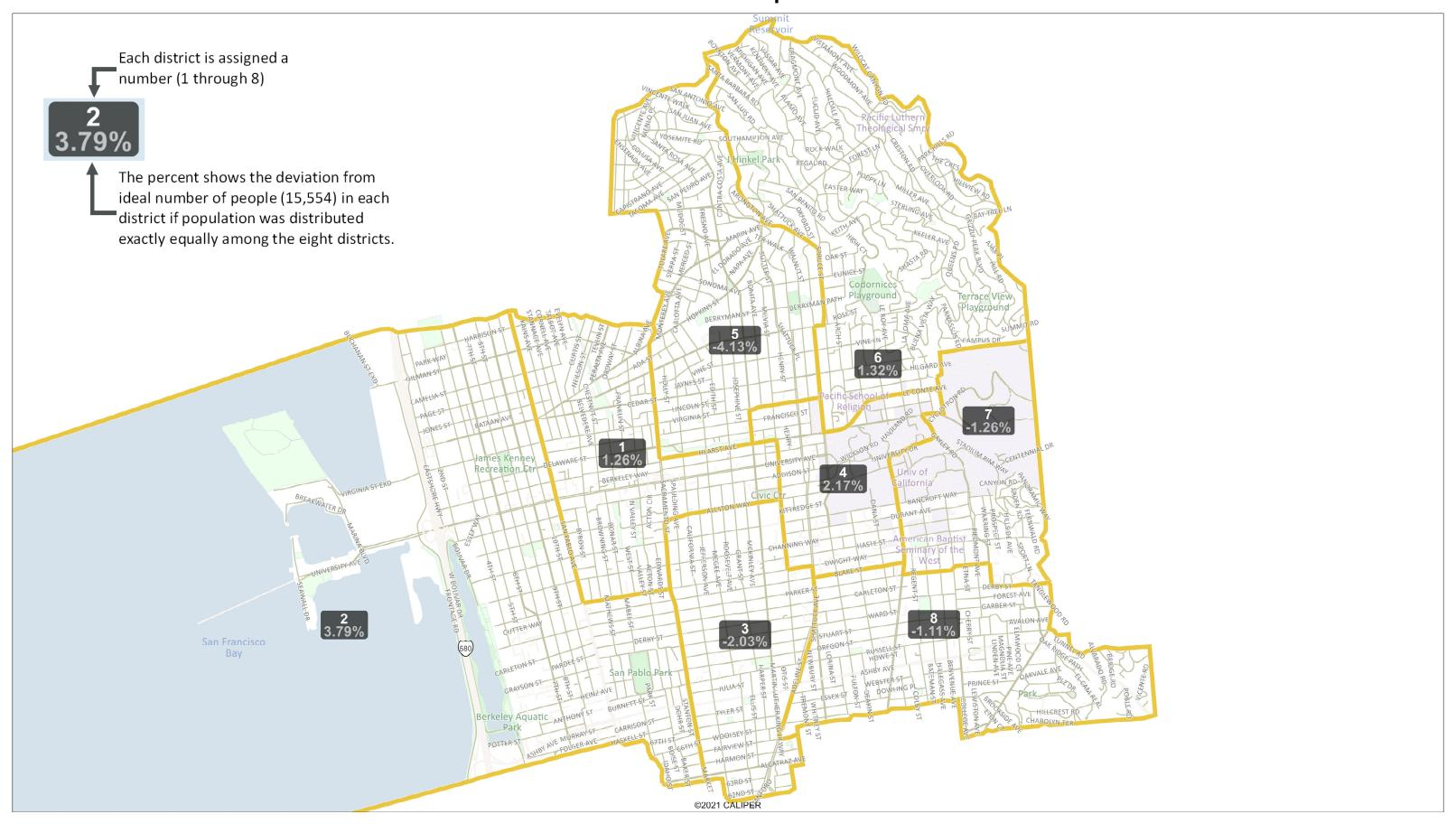
## **BLUE MAP**

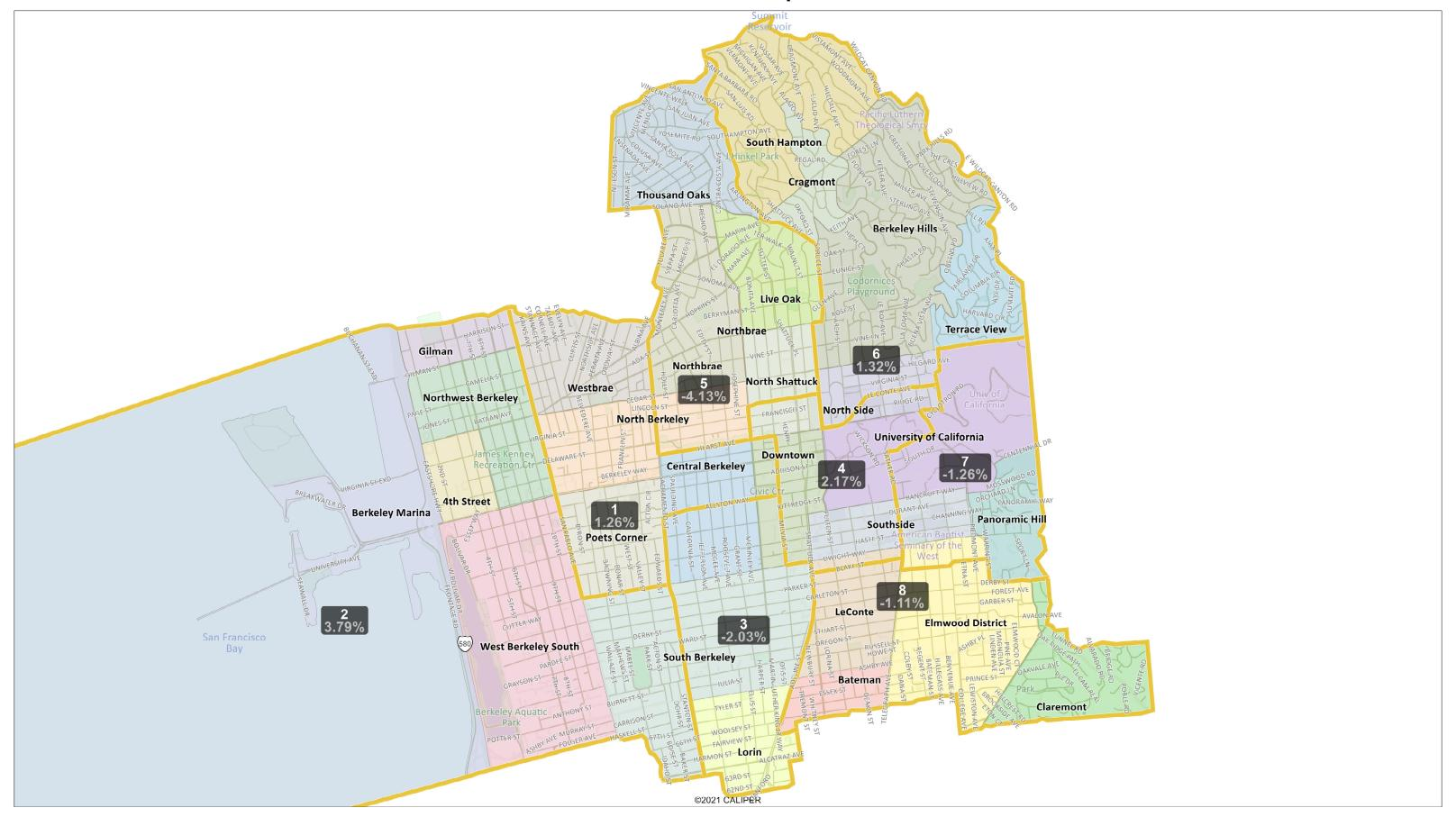
Two Student Districts (East-West) West Berkeley (One District)

The Blue Map responds to the direction of the Independent Redistricting Commission to create draft maps that show variations on two student-focused districts, and the direction to show a map that has a north to south orientation for a single West Berkeley District. This map also meets the six universal map criteria to varying degrees. The universal criteria are: 1) Maximum of 10% population deviation; 2) Contiguous districts; 3) Maintain Communities of Interest and Neighborhoods; 4) Use major arterial streets as boundaries where possible; 5) Correct the features of the 2010 map that accounted for prior Councilmember residences; and 6) Include at least one compact student district in every map.

The Blue Map follows the Commission direction by making the following noteworthy modifications:

- Create two "student-focused" districts with an east-west orientation (4,7);
- Create a single West Berkeley District west of San Pablo Avenue and including the neighborhood surrounding San Pablo Park (2);
- Unify the Westbrae Neighborhood in District 1;
- Move the Poet's Corner Neighborhood to District 1;
- Unify the Lorin Neighborhood in District 3;
- Unify the Halcyon Neighborhood in District 8;
- Unify the Bateman Neighborhood in District 8;
- Unify LeConte Neighborhood in District 8;
- Move the District 5 and District 6 border from Spruce Street to Arlington Avenue;
- Move the Panoramic Hill Neighborhood and the Clark Kerr Campus into the eastern student district (District 7);
- Move the portion of the Northside Neighborhood south of LeConte Avenue into the western student district (District 4);
- Move a portion of Central Berkeley and Downtown Neighborhoods into District 3;
- The above changes necessarily create a lower degree of neighborhood cohesion for the following neighborhoods: North Berkeley, Central Berkeley, Downtown, Southside, North Shattuck;
- Correct map features for prior Councilmember residences in District 4 and District
  7;
- Use of the major arterials, San Pablo Avenue, Sacramento Street, Spruce Street, Arlington Avenue, Adeline Avenue, and Telegraph Avenue, as council district boundaries;
- Commission direction on topography/wildfire risk/transit access is reflected in higher elevation neighborhoods contained in three council districts (6, 7, 8).





## Fields List

Field	Description
District	Number assigned to district (1 through 8)
PPA_Population	PPA = Population
Deviation	Deviation from ideal number of people (15,554) in each
	district if population was distributed exactly equally
	among the eight districts.
% Deviation	
PPA_Hispanic_Origin	
% PPA_Hispanic_Origin	
PPA White	
% PPA White	
PPA AfAm	Population – African American
%PPA_AfAm	
PPA_AiAn	Population – American Indian and Alaskan Natives
% PPA_AiAn	
PPA_Asian	
% PPA_Asian	
PPA_HoPI	Hawaiian/Pacific Islander
%PPA_HoPI	
PPA_Other	
% PPA_Other	
PPA_CVAP_19	CVAP = City Voting Age Population
% PPA_CVAP _19	
Hispanic_Origin_CVAP	
% Hispanic_Origin_CVAP	
PPA_NH_Wht_CVAP _19	Non-Hispanic White
% PPA_NH_Wht_CVAP _19	
PPA_NH_Blk_CVAP _19	Non-Hispanic Black
% PPA_NH_Blk_CVAP _19	
PPA_NH_Ind_CVAP _19	Non-Hispanic American Indian
% PPA_NH_Ind_CVAP _19	
PPA_NH_Asn_CVAP_19	Non-Hispanic Asian
% PPA_NH_Asn_CVAP _19	
PPA_NH_Hwn_CVAP _19	Non-Hispanic Hawaiian/Pacific Islander
% PPA NH Hwn CVAP 19	
ACS 14-18 HU Occupied	Housing Units Occupied
ACS 14-18 Owner occupied	
% ACS 14-18 Owner occupied	
ACS 14-18 Renter occupied	
% ACS 14-18 Renter occupied	
ACS 14-18 HH Median income	Household Median Income
ACS 14-18 Median Age	

<sup>&</sup>quot;ACS" = American Community Survey

#### **District: 1**



Field	Value
District	1
PPA_Population	15750
Deviation	196
% Deviation	1.26%
PPA_Hispanic_Origin	1892
PPA_Hispanic_Origin	12.01%
PPA_White	7937
% PPA_White	50.39%
PPA_AfAm	1486
% PPA_AfAm	9.43%
PPA_AiAn	37
% PPA_AiAn	0.23%
PPA_Asian	2948
% PPA_Asian	18.72%
PPA_HoPI	33
% PPA_HoPI	0.21%
PPA_CVAP_19	11655
% PPA_CVAP_19	74%
ispanic_Origin_CVAP	1178
ispanic_Origin_CVAP	10.11%
A_NH_Wht_CVAP_19	6818
A_NH_Wht_CVAP_19	58.5%
PA_NH_Blk_CVAP_19	1317
PA_NH_Blk_CVAP_19	11.3%
A_NH_Ind_CVAP_19	0
A_NH_Ind_CVAP_19	0%
A_NH_Asn_CVAP_19	1747
A_NH_Asn_CVAP_19	14.99%
\_NH_Hwn_CVAP_19	49
_NH_Hwn_CVAP_19	0.42%
14_18_HU_Occupied	6758
_18_Owner_occupied	2694
18_Owner_occupied	39.86%
18_Renter_occupied	4069
18_Renter_occupied	60.21%
_HH_Median_income	1195301
_14_18_Median_Age	515.11

©2021 CALIPER

#### **District: 2**



Field	Value
District	2
PPA_Population	16144
Deviation	590
% Deviation	3.79%
PPA_Hispanic_Origin	3195
PPA_Hispanic_Origin	19.79%
PPA_White	6507
% PPA_White	40.31%
PPA_AfAm	3045
% PPA_AfAm	18.86%
PPA_AiAn	67
% PPA_AiAn	0.42%
PPA_Asian	1846
% PPA_Asian	11.43%
PPA_HoPI	98
% PPA_HoPI	0.61%
PPA_CVAP_19	10543
% PPA_CVAP_19	65.31%
ispanic_Origin_CVAP	1657
lispanic_Origin_CVAP	15.72%
A_NH_Wht_CVAP_19	4863
A_NH_Wht_CVAP_19	46.13%
PA_NH_BIk_CVAP_19	2495
PA_NH_Blk_CVAP_19	23.66%
A_NH_Ind_CVAP_19	20
A_NH_Ind_CVAP_19	0.19%
A_NH_Asn_CVAP_19	893
A_NH_Asn_CVAP_19	8.47%
NH_Hwn_CVAP_19	106
NH_Hwn_CVAP_19	1.01%
14_18_HU_Occupied	5707
18_Owner_occupied	2352
18_Owner_occupied	41.21%
18_Renter_occupied	3357
18_Renter_occupied	58.82%
-18 Renter occupied	3357
-18 Renter occupied	58.82%
HH Median income	830189

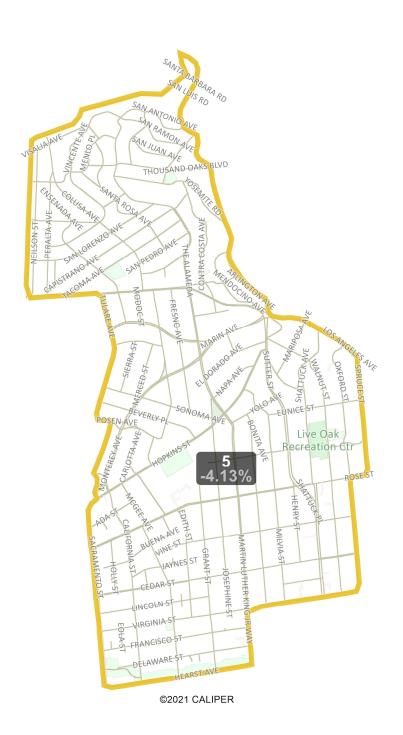
415.69



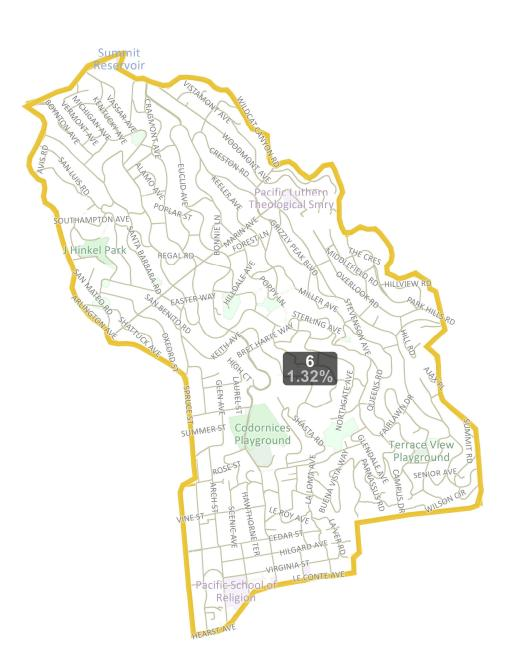
Field	Value
District	3
PPA_Population	15238
Deviation	-316
% Deviation	-2.03%
PPA_Hispanic_Origin	2306
PPA_Hispanic_Origin	15.13%
PPA_White	6989
% PPA_White	45.87%
PPA_AfAm	2382
% PPA_AfAm	15.63%
PPA_AiAn	39
% PPA_AiAn	0.26%
PPA_Asian	2100
% PPA_Asian	13.78%
PPA_HoPI	26
% PPA_HoPI	0.17%
PPA_CVAP_19	11143
% PPA_CVAP_19	73.13%
ispanic_Origin_CVAP	1122
ispanic_Origin_CVAP	10.07%
A_NH_Wht_CVAP_19	6182
A_NH_Wht_CVAP_19	55.48%
PA_NH_BIk_CVAP_19	1725
PA_NH_Blk_CVAP_19	15.48%
A_NH_Ind_CVAP_19	14
A_NH_Ind_CVAP_19	0.13%
A_NH_Asn_CVAP_19	1512
A_NH_Asn_CVAP_19	13.57%
_NH_Hwn_CVAP_19	7
_NH_Hwn_CVAP_19	0.06%
14_18_HU_Occupied	6026
_18_Owner_occupied	2205
_18_Owner_occupied	36.59%
18_Renter_occupied	3813
18_Renter_occupied	63.28%
_HH_Median_income	905253
_14_18_Median_Age	435.77



Field	Value
District	4
PPA_Population	15892
Deviation	338
% Deviation	2.17%
PPA_Hispanic_Origin	2971
PPA_Hispanic_Origin	18.69%
PPA_White	5167
% PPA_White	32.51%
PPA_AfAm	917
% PPA_AfAm	5.77%
PPA_AiAn	29
% PPA_AiAn	0.18%
PPA_Asian	5817
% PPA_Asian	36.6%
PPA_HoPI	40
% PPA_HoPI	0.25%
PPA_CVAP_19	10913
% PPA_CVAP_19	68.67%
lispanic_Origin_CVAP	1527
lispanic_Origin_CVAP	13.99%
A_NH_Wht_CVAP_19	4656
A_NH_Wht_CVAP_19	42.66%
PA_NH_Blk_CVAP_19	614
PA_NH_BIk_CVAP_19	5.63%
A_NH_Ind_CVAP_19	17
A_NH_Ind_CVAP_19	0.16%
A_NH_Asn_CVAP_19	3273
A_NH_Asn_CVAP_19	29.99%
\_NH_Hwn_CVAP_19	190
\_NH_Hwn_CVAP_19	1.74%
14_18_HU_Occupied	4901
_18_Owner_occupied	403
_18_Owner_occupied	8.22%
_18_Renter_occupied	4500
_18_Renter_occupied	91.82%
ACS 14-18 Renter occupied	4500
% ACS 14-18 Renter occupied	91.82%
ACS 14-18 HH Median income	301760
ACS 14-18 Median Age	178.16



Field	Value
District	5
PPA_Population	14911
Deviation	-643
% Deviation	-4.13%
PPA_Hispanic_Origin	1129
PPA_Hispanic_Origin	7.57%
PPA_White	9884
% PPA_White	66.29%
PPA_AfAm	343
% PPA_AfAm	2.3%
PPA_AiAn	8
% PPA_AiAn	0.05%
PPA_Asian	2187
% PPA_Asian	14.67%
PPA_HoPI	10
% PPA_HoPI	0.07%
PPA_CVAP_19	11294
% PPA_CVAP_19	75.74%
ispanic_Origin_CVAP	656
ispanic_Origin_CVAP	5.81%
A_NH_Wht_CVAP_19	8485
A_NH_Wht_CVAP_19	75.13%
PA_NH_BIk_CVAP_19	184
PA_NH_Blk_CVAP_19	1.63%
A_NH_Ind_CVAP_19	4
A_NH_Ind_CVAP_19	0.04%
A_NH_Asn_CVAP_19	1572
A_NH_Asn_CVAP_19	13.92%
_NH_Hwn_CVAP_19	0
_NH_Hwn_CVAP_19	0%
14_18_HU_Occupied	6261
18_Owner_occupied	3905
18_Owner_occupied	62.37%
18_Renter_occupied	2352
18_Renter_occupied	37.57%
 _HH_Median_income	1766602
_14_18_Median_Age	636.42



Field	Value
District	6
PPA_Population	15759
Deviation	205
% Deviation	1.32%
PPA_Hispanic_Origin	1052
PPA_Hispanic_Origin	6.68%
PPA_White	10573
% PPA_White	67.09%
PPA_AfAm	326
% PPA_AfAm	2.07%
PPA_AiAn	5
% PPA_AiAn	0.03%
PPA_Asian	2505
% PPA_Asian	15.9%
PPA_HoPI	17
% PPA_HoPI	0.11%
PPA_CVAP_19	11746
% PPA_CVAP_19	74.54%
ispanic_Origin_CVAP	637
ispanic_Origin_CVAP	5.42%
A_NH_Wht_CVAP_19	8750
A_NH_Wht_CVAP_19	74.49%
PA_NH_Blk_CVAP_19	235
PA_NH_Blk_CVAP_19	2%
A_NH_Ind_CVAP_19	6
A_NH_Ind_CVAP_19	0.05%
A_NH_Asn_CVAP_19	1704
A_NH_Asn_CVAP_19	14.51%
\_NH_Hwn_CVAP_19	25
_NH_Hwn_CVAP_19	0.21%
14_18_HU_Occupied	6515
18_Owner_occupied	4614
18_Owner_occupied	70.82%
18_Renter_occupied	1913
18_Renter_occupied	29.36%
_HH_Median_income	2070337
_14_18_Median_Age	655.83

©2021 CALIPER



Field	Value
District	7
PPA_Population	15358
Deviation	-196
% Deviation	-1.26%
PPA_Hispanic_Origin	2967
PPA_Hispanic_Origin	19.32%
PPA_White	5918
% PPA_White	38.53%
PPA_AfAm	508
% PPA_AfAm	3.31%
PPA_AiAn	7
% PPA_AiAn	0.05%
PPA_Asian	4911
% PPA_Asian	31.98%
PPA_HoPI	9
% PPA_HoPI	0.06%
PPA_CVAP_19	11882
% PPA_CVAP_19	77.37%
ispanic_Origin_CVAP	2023
ispanic_Origin_CVAP	17.03%
A_NH_Wht_CVAP_19	4877
A_NH_Wht_CVAP_19	41.05%
PA_NH_BIk_CVAP_19	252
PA_NH_Blk_CVAP_19	2.12%
A_NH_Ind_CVAP_19	47
A_NH_Ind_CVAP_19	0.4%
A_NH_Asn_CVAP_19	4046
A_NH_Asn_CVAP_19	34.05%
NH_Hwn_CVAP_19	30
NH_Hwn_CVAP_19	0.25%
14_18_HU_Occupied	2441
_18_Owner_occupied	323
_18_Owner_occupied	13.23%
18_Renter_occupied	2125
18_Renter_occupied	87.05%
_HH_Median_income	451167
_14_18_Median_Age	150.01



Field	Value
District	8
PPA_Population	15381
Deviation	-173
% Deviation	-1.11%
PPA_Hispanic_Origin	1517
PPA_Hispanic_Origin	9.86%
PPA_White	9482
% PPA_White	61.65%
PPA_AfAm	574
% PPA_AfAm	3.73%
PPA_AiAn	35
% PPA_AiAn	0.23%
PPA_Asian	2388
% PPA_Asian	15.53%
PPA_HoPI	20
% PPA_HoPI	0.13%
PPA_CVAP_19	12542
% PPA_CVAP_19	81.54%
lispanic_Origin_CVAP	826
lispanic_Origin_CVAP	6.59%
A_NH_Wht_CVAP_19	9042
A_NH_Wht_CVAP_19	72.09%
PA_NH_Blk_CVAP_19	585
PA_NH_Blk_CVAP_19	4.66%
A_NH_Ind_CVAP_19	61
A_NH_Ind_CVAP_19	0.49%
A_NH_Asn_CVAP_19	1567
A_NH_Asn_CVAP_19	12.49%
\_NH_Hwn_CVAP_19	0
\_NH_Hwn_CVAP_19	0%
14_18_HU_Occupied	6289
_18_Owner_occupied	2769
_18_Owner_occupied	44.03%
_18_Renter_occupied	3517
18_Renter_occupied	55.92%
4-18 Renter occupied	3517
4-18 Renter occupied	55.92%
8 HH Median income	1439365